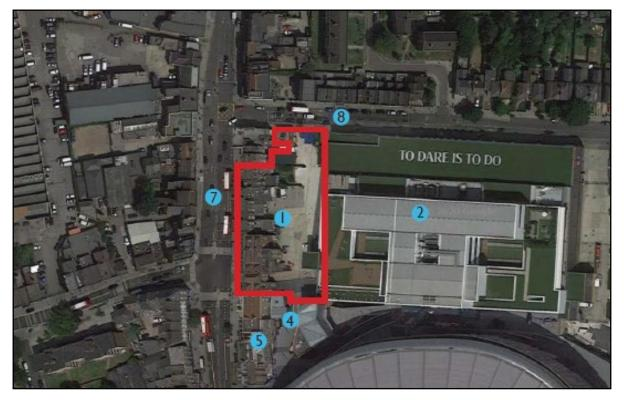
Appendix 7 – Images of the site and proposed scheme



The site in red (Nos. 810-814 and Northumberland Park to north, Lillywhite House to east, Paxton Building and No796 to south and High Road to west)



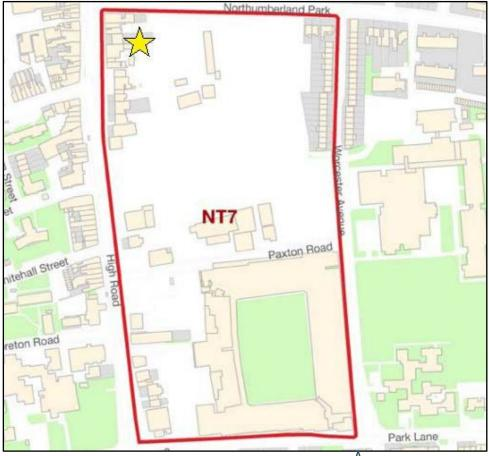
Images of the existing rear yard



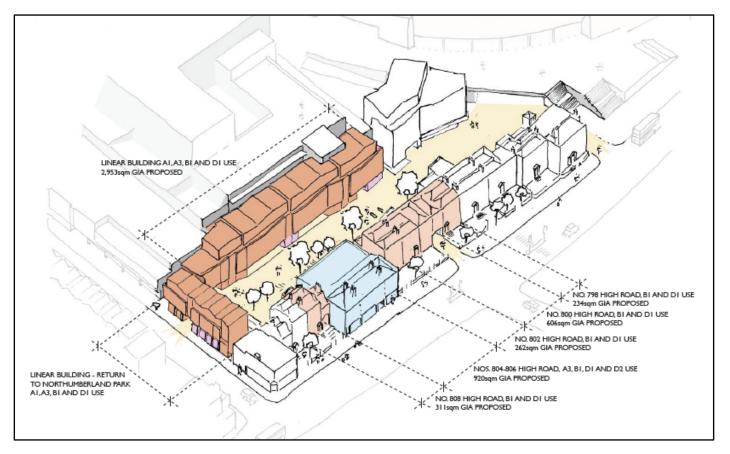
The whole terrace (Nos 814 - 790)



Enlarged photomontage Nos. 808 – 798 (the site)



Site Allocation NT7 – site identified by



Axonometric sketch showing proposed 'Linear Building' and refurbished and extended High Road buildings



Sketch plan showing proposed 'Linear Building' and refurbished and extended High Road buildings



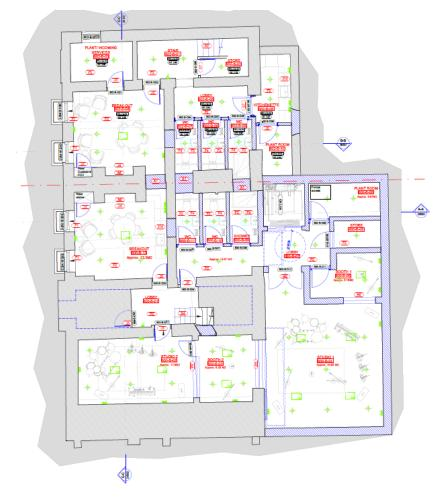
Ground floor plan



Second floor plan (roof terrace on extension to rear of Nos. 804-806)



Conservation repairs to all High Road elevations (Nos. 800-802 shown here)



Demolition, conservation repair and extension of all High Road properties (Nos. 800-802 shown here)



Proposed extensions – rear of Nos. 798-802



Linear Building – part western elevation (facing courtyard)



Linear Building – north elevation (facing Northumberland Park)



Linear Building from the proposed roof terrace on extension to Nos. 804-806



Courtyard looking west



Accurate Visual Representation (outline of Linear Building behind Northumberland Terrace – looking east from White Hart Lane)