

NOTICE OF MEETING

Special Planning Committee

THURSDAY, 30TH SEPTEMBER, 2010 at 19:00 HRS - CIVIC CENTRE, HIGH ROAD, WOOD GREEN, N22 8LE.

MEMBERS: Councillors Peacock (Chair), McNamara (Vice-Chair), Christophides,

Rice, Waters, Beacham, Reece, Reid and Schmitz

This meeting may be filmed for live or subsequent broadcast via the Council's internet site. At the start of the meeting the Chair will confirm if all or part of the meeting is to be filmed. The Council may use the images and sound recording for internal training purposes.

Generally the public seating areas are not filmed. However, by entering the meeting room and using the public seating area, you are consenting to being filmed and to the possible use of those images and sound recordings for web-casting and/or training purposes.

If you have any queries regarding this, please contact the Principal Support Officer (Committee Clerk) at the meeting.

AGENDA

1. APOLOGIES

2. URGENT BUSINESS

It being a special meeting of the Committee, under Part Four, Section B, Paragraph 17 of the Council's Constitution, no other business shall be considered at the meeting.

3. DECLARATIONS OF INTEREST

A member with a personal interest in a matter who attends a meeting of the authority at which the matter is considered must disclose to that meeting the existence and nature of that interest at the commencement of that consideration, or when the interest becomes apparent.

A member with a personal interest in a matter also has a prejudicial interest in that matter if the interest is one which a member of the public with knowledge of the relevant facts would reasonably regard as so significant that it is likely to prejudice the member's judgment of the public interest **and** if this interest affects their financial position or the financial position of a person or body as described in paragraph 8 of the Code of Conduct **and/or** if it relates to the determining of any approval, consent, licence, permission or registration in relation to them or any person or body described in paragraph 8 of the Code of Conduct.

4. TOTTENHAM HOTSPUR FOOTBALL STADIUM AND ASSOCIATED LAND - BILL NICHOLSON WAY, 748 HIGH ROAD, TOTTENHAM, N17 0AP (PAGES 1 - 202)

Proposed demolition and comprehensive redevelopment of stadium (Class D2) with hotel (Class C1), retail (Class A1 and/or A3 and/or A4 and/or A5), museum (Class D1), offices (Class B1) and housing (Class C3) together with the associated facilities including the construction of new and altered roads, footways; public and private open spaces; landscaping and related works. Details of "design" and "scale" are reserved in relation to the proposed residential and hotel buildings.

Please note, it being a special meeting of the Committee, under the Council's Constitution, Part 4, Section B, Paragraph 17, no other business shall be considered at this meeting.

Ken Pryor
Deputy Head of Local Democracy & Member
Services, 5th Floor
River Park House
225 High Road
Wood Green
London N22 8HQ

Helen Chapman
Principal Committee Coordinator
(Non Cabinet Committees)
Tel No: 020 8489 2615
Fax No: 0208 489 2660

Email: helen.chapman@haringey.gov.uk

22 September 2010

Planning Committee 30 –09 – 2010

Item No.1

REPORT FOR CONSIDERATION AT PLANNING COMMITTEE

Reference No: HGY/2010/1000. **Ward:** Northumberland Park

HGY/2010/1001, HGY/2010/1002, HGY/2010/1003

Date received: 28 May 2010 Last amended date:

Address: Bill Nicholson Way

748 High Road Tottenham N17 0AP

Applicant: Mr. Paul Phillips

Tottenham Hotspurs Property Company Ltd

Bill Nicholson Way 748 High Road Tottenham N17 0AP

Ownership:

Proposal: Proposed demolition and comprehensive redevelopment of stadium (Class D2) with hotel (Class C1), retail (Class A1 and/or A3 and/or A4 and/or A5), museum (Class D1), offices (Class B1) and housing (Class C3) together with the associated facilities including the construction of new and altered roads, footways; public and private open spaces; landscaping and related works. Details of "design" and "scale" are reserved in relation to the proposed residential and hotel buildings.

Existing Use: Various uses including existing football stadium, light industrial and commercial, retail and place of worship

Proposed Use: Stadium (D2), Hotel (C1), Retail (A1/3/4/5), Museum (D1), Offices (B1) and Housing (C3).

Officer Contact:

Sue Cooke

T: 020 8489 5511

E: sue.cooke@haringey.gov.uk

Drawing numbers of plans:

Stadium Drawings		
06226/110B	06226/213A	
06226/111B	06226/214A	
06226/112A	06226/220B	
06226/113A	06226/221A	
06226/114A	06226/300B	
06226/115A	06226/301A	
06226/116A	06226/310B	
06226/117A	06226/311A	
06226/118A	06226/312A	
06226/120B	06226/313B	
06226/200B	06226/320B	
06226/201A	06226/321A	
06226/210B	06226/322A	
06226/211A	06226/323A	
06226/212A	06226/324A	

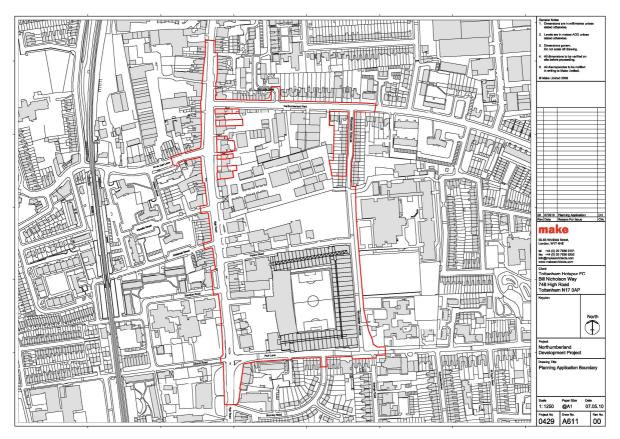
The Northern Development
(Supermarket):
N2020
N2021
N2022
N2023
N2024
N2210
N2211
N3010
N3011
N3110
119
219

Outline Plans for
Residential and
Hotel
A700
A701
A702
A703
A704
A705
A706
A707

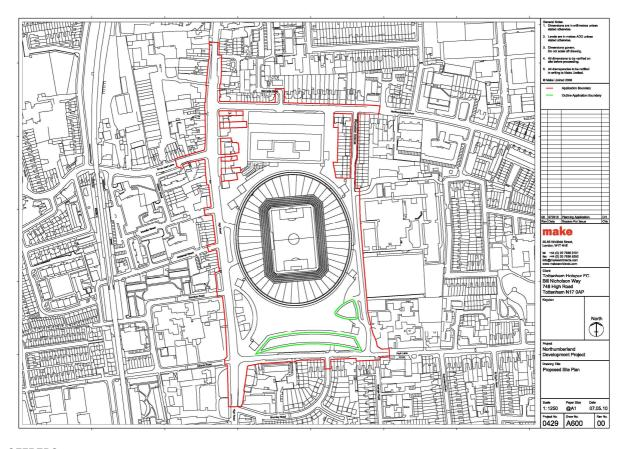
Warmington House		
102	207	
107	208	
217	208C	
120	209	
121	209C	
122	202	
123	221	
124	222	
125	223	
126	224	
127	225	
128	226	
129	227	
202	228	
202C	229	

Landscaping Drawings		
TOWN446(08)5001	TOWN446(08)5007	
TOWN446(08)5002	TOWN446(08)5008	
TOWN446(08)5003	TOWN446(08)7001	
TOWN446(08)5004	TOWN446(08)7002	
TOWN446(08)5005	TOWN446(08)1002	
TOWN446(08)5006	TOWN446(08)1003	

Southern Terrace Drawings			
102	144	208	242
107	145	208C	243
119	146	209	244
130	147	209C	245
131	148	219	246
132	150	230	247
133	152	231	248
134	153	232	250
135	154	233	252
136	155	234	253
137	156	235	254
138	157	236	255
140	158	237	256
141	202	238	257
142	202C	240	258
143	207	241	



Above: Plan of site as existing Below: Plan of site as proposed



Contents

1. DETAILS OF APPLICATIONS	
1.1. Planning Application (HGY/2010/1000)	8
1.2. Conservation Area Consent Application (HGY/2010/1001)	8
1.3. Listed Building Consent Application for Warmington House No. 744 High Road	
(HGY/2010/1002)	8
1.4. Listed Building Consent Application for Fletcher House, No. 774 High Road	
(HGY/2010/1003)	8
2. PLANNING DESIGNATIONS	
3. RECOMMENDATIONS	
4. SUMMARY OF THE SECTION 106 & 278 HEADS OF TERMS	
5. DEVELOPMENT SITE IN CONTEXT	
6. WIDER CONTEXT	
7. PLANNING CONTEXT	
7.1. Strategic – London Flan	۱۷ 12
8. PLANNING HISTORY	۱۵ا ۱۸
9. DETAILS OF PROPOSALS	
9.2. Full application for the following (HGY/2010/1000)	
9.3. Outline application (HGY/2010/2001) for a hotel and housing as follows:	
9.5. Conservation Area Consent Application (HGY/2010/1002)	15
9.6. Listed Building Consent Application for Warmington House No. 744 High Road	
(HGY/2010/1003)	15
9.7. Listed Building Consent Application for Fletcher House, No. 774 High Road	
(HGY/2010/1004)	15
10. CONSULTATION	
11. RESPONSES	16
12. EQUALITIES IMPACT ASSESSMENT	17
13. RELEVANT PLANNING POLICY	17
14. ANALYSIS/ASSESSMENT OF THE APPLICATION	
14.1. Regeneration issues	
14.2. Employment issues	
14.3. Retail issues	
14.4. Housing	
14.4.1. Supply of Housing	
14.4.2. Housing Tenure	
14.4.3. Residential mix	
14.4.4. Space Standards	
14.4.5. Density	
14.4.6. Children's play space/Amenity space	
14.4.7. Car Parking	
15.1. Stadium	
15.2. Supermarket	
15.3. Hotel	
15.4. Housing	
16. CONSERVATION/ HERITAGE ISSUES:	24
16.1. Conservation Area: History, Designations, Character:	
16.2. Policy Context	
16.3. Analysis of Policy	
16.4. Impact of the scheme on heritage assets	
16.5. The principle of demolition of heritage assets:	
OFFREPC	1

16.6. 16.7.	Demolition of Fletcher House (No, 774 High Road)Proposed Scheme: Impact On and Integration With The Conservation Area:	
16.7.	The Southern Terrace	
16.8.	Warmington House (No. 744 High Road)	
16.10.	The Dispensary	
16.10.	The Red House	
16.11.		
16.12.	The Former White Hart (Valentinos)	
	Landscaping:	 22
16.14.	English Heritage ResponseAdditional Conservation Benefits	
16.15.		
16.16.	Assessment:NDSCAPING AND PUBLIC REALM	35
17.5.	The High Road	
17.6.	The podium level:	
17.7.	Worcester Avenue	
17.8.	Park Lane and the residential frontage:	
17.9.	Pedestrian Routes:	
17.10.	Assessment:	
	VIRONMENTAL IMPACT ASSSESSMENT	
	STAINABILITY	
	ANSPORT	
20.1.	Introduction	
20.2.	Policy Context	40
	N MATCH DAY TRANSPORT ASSESSMENT	
21.2.	Existing site and generated trips	
21.3.	Trip Analysis	42
21.4.	Impact of the proposal on the local transportation and highways network	44
21.4.	I .	
21.4.	1 ,	
21.4.	l l	
21.4.		
21.4.	· · · · · · · · · · · · · · · · · · ·	
21.4.	I .	
21.4.	in the state of th	
21.4.	U 1	
21.4.	· · · · · · · · · · · · · · · · · · ·	
21.4.		48
21.4.		
21.4.		48
21.5.	Proposed area for non match day CPZ, subject to consultation	
21.6.	Transport Modelling Report	
21.6.		
21.6.		
21.6.		
21.6.		53
	VIEW OF MATCH DAY TRANSPORT ASSESSMENT	
22.2.	Modal Split	
22.3.	Arrival and Departure profile	
22.4.	Walking	
22.5.	Cycling	
22.6.	Match Day Car usage	
22.7.	National Rail	
22.7.	U	
22.7.	5. Tottenham Hale Rail and Underground	60

	2.8. 2.9.	Station/Interchange Waiting Times	
_		Coaches	
	_	Stadium Parking	
		Traffic Management	
		Accident Assessment	
		Concerts	
		Travel Planning: Local Area Management Plan	
		Cumulative Impact Assessment	
	2.10.	Highways Impact/ Highway Designs	
	2.17.		
_		Delivery, Servicing and Construction Traffic HWAYS MITIGATION MEASURES	
	3.2.	Modal Split Targets	
	3.3.	Retention and attraction Measures for Achieving Modal Split	.00 66
	3. 4 . 3.5.	WalkingCCTV	
		Cycling	
	3.7. 3.8.	Match day CPZ	
	3.9.	Event Day Rail Strategy	
_		The Underground	
		Tottenham Hale Station	
		Bus Service Enhancements	
		Coach Strategy	
		Stadium Parking	
		Traffic Management	
		Accident Assessment	
		Concerts	
		Travel Planning and Local Area Management Plan	
	3.18.	Cumulative Impact Assessment	
	3.19.	Highways Impact/ Highway Designs	
	3.20.	Section 278 and 72 Agreement	
	3.21.	Department of Transport Prior Approval	
	3.22.	Delivery and Servicing and Construction Traffic	
24.		MMARY AND CONCLUSION OF TRANSPORT ASSESSMENT	
25.		MMARY AND CONCLUSION	
26.		COMMENDATION	
27.		CTION 106 AGREEMENT	
	7.8.	Section 106 Agreement: Heads of Terms	
		Phasing Plan	
		Sustainability	
_		Affordable Housing	
_		Transport, Highways, Parking	
	7.13.	Tottenham Hale Interchange Improvement Programme 2011-2026 – THFC prop	
		ion	
		New Public Open Space, Public/Cultural Events and Local Access to the Stadiur	
		lic Open Space	
	7.15.	Local Area Wide Management Plan (LAMP) – "Safe, Clean and Friendly Plan"	
		Community Inclusion and Cohesion Fund for Tottenham	
	7.17.	Existing Business and Job Relocation	
	7.18.	Heritage Building and Area Improvement	
	7.19.	Employment and Skills, Business Improvement and Town Centre Management	
		nning and Regeneration Action Plan	
	7.20.	Community Health	
2	7.21.	Education	.89

27.22. Other and Miscellaneous89

1. DETAILS OF APPLICATIONS

- 1.1. Planning Application (HGY/2010/1000)
 - 1.1.1. The planning application is a hybrid application; that is, it seeks full permission for some parts of the scheme and outline permission for others. Conditions will be imposed upon each of the full and outline matters so as to restrict the proposals to the parameters assessed in the environmental impact assessment and planning application.
 - 1.1.2. Full approval of all matters is sought with the exception of the residential and hotel buildings within the southern development; these are submitted in outline and "scale" and "appearance" are reserved for future determination. The extent of the area where these matters are reserved is shown on Drwg. No. A600. A series of 'parameter plans' define the maximum envelope of these buildings assessed in the Environmental Statement. The parameter plans depict the maximum and minimum parameters of the proposed residential and hotel buildings for environmental impact assessment purposes, where details of "scale and "appearance" are reserved for future determination. Other application drawings depict a more refined residential building footprint, but this is for illustrative purposes only.
 - 1.1.3. Overall the applicant is proposing to redevelop the existing stadium, employment site and some of the High Road frontage for the following development over a period of 7 years. The scheme will involve both demolition, redevelopment and rehabilitation of some buildings in the conservation area:
 - i. A new 11,623sgm supermarket and 401 parking spaces
 - ii. A replacement football stadium comprising 56,250 seats with 319 parking spaces, a new podium public space, a new heritage public space and associated shop and food and drink uses
 - iii. 2,134sqm of football club offices
 - iv. 200 residential units and 130 associated parking spaces
 - v. 150 bedroom hotel with 40 car parking spaces
 - vi. 3,610sqm football club shop
 - vii. 530sqm THFC Foundation offices
 - viii. 570sgm THFC museum
 - ix. 280sqm A1/A3
 - x. 190sqm Ticket office
- 1.2. Conservation Area Consent Application (HGY/2010/1001)
 - 1.2.1. An application for conservation area consent is being submitted seeking approval for the demolition of a number of heritage assets within the conservation area.
- 1.3. <u>Listed Building Consent Application for Warmington House No. 744 High Road (HGY/2010/1002)</u>
 - 1.3.1. An application for listed building consent seeking approval for internal and external modifications to Warmington House (Grade II listed)
- 1.4. Listed Building Consent Application for Fletcher House, No. 774 High Road

(HGY/2010/1003)

1.4.1. An application for listed building consent seeking approval for the demolition of Fletcher House (Grade II listed).

2. PLANNING DESIGNATIONS

- 2.1. The following designations cover part, or all of the application site:
 - 2.1.1. Conservation Area
 - 2.1.2. Designated Area of Employment
 - 2.1.3. Site Specific Allocation
 - 2.1.4. Area of Change: Tottenham High Road Regeneration Corridor

3. RECOMMENDATIONS

- 3.1. The reports Summary and Conclusions are set out at Section 25 page 81 of this report.
- 3.2. That Planning Committee be "minded to" grant planning permission and conservation area consent and listed building consent for applications HGY/2010/1000/01/02/03 subject to the proper signing of a combined legal agreement pursuant to Section 106 of the Town and Country planning Act 1990 and Sections 72 and 278 of the Highways Act 1980 and all other appropriate legal powers (together with an appropriate form of guarantee for both the S278 highways works and S106 contributions) and in the event that the said legal agreement is not signed and competed by Friday 17th December 2010 the Application shall be deemed refused

- and the Assistant Director of Planning & Regeneration shall issue the appropriate notice of refusal of planning permission.
- 3.3. In the event that the Recommendation 1 (Para 3.1) is adopted, the application be referred to the Mayor for his final direction.
- 3.4. The grant of permission and consents set out in 3.1 be subject to a legal agreement covering all the issues set out in section 4 and the Heads of Terms at section 27 of this report and the conditions set out in Appendix 6.
- 3.5. On the grant of the planning permission for the development, the Director of Urban Environment and the Head of Legal Services be authorised to take all steps and actions as may be necessary for either or both the making of an order for the stopping up or a transport regulations order, or a combination of the highways known as Worcester Avenue, Paxton Way, and Bill Nicholson Way and access way off the High Road between Nos 788 & 784 and 774 and 772 opposite Whitehall Street as shown on the agreed plan () pursuant section 247 Town and Country Planning Act 1990 SUBJECT TO the developer indemnifying the Council against all costs and expenses in respect of making such stopping-up Orders.
 - 3.5.1. In the event of a public inquiry by the Mayor into any objections to 3.3, the Head of Legal Services be authorised to take all action reasonably necessary to defend or settle such proceedings.

4. SUMMARY OF THE SECTION 106 & 278 HEADS OF TERMS

- i. Phasing Plan
- ii. Sustainability
- iii. Affordable Housing
- iv. Transport, Highways and Parking
- v. Tottenham Hale Interchange
- vi. Public Open Space
- vii. Local Area Management Plan
- viii. Community Development
- ix. Existing Business and Jobs
- x. Heritage
- xi. Employment, Business and Area Regeneration
- xii. Health
- xiii. Education
- xiv. Miscellaneous

5. DEVELOPMENT SITE IN CONTEXT

- 5.1. The 11.46ha development site is bounded by Tottenham High Road (A1010) to the west, Park Lane to the south, Worcester Avenue to the east and Northumberland Park to the north. The site includes Paxton Road which runs west / east along the north stand of the existing stadium. The site is generally flat but falls by approximately 1m from north to south.
- 5.2. South of Paxton Road lies the existing White Hart Lane stadium with its north, west and stands backing onto Paxton Road, Worcester Avenue and Park Lane. The stadium's west stand is separated from High Road and the buildings that line it by an open forecourt that is largely used for Club car parking. The west stand is the stadium's principal stand and contains the majority of the Club's administrative offices.

- 5.3. The current stadium has a spectator capacity of 36,237. Its four stands have been built at different times with the current east and west stands redeveloped in the 1980s and the north and south stands redeveloped in the early 1990s. The club buildings are a variety of different architectural treatments. The result is a building that is does not make a positive contribution to setting of nearby Listed Buildings of the High Road Conservation Area. The current stadium is generally between 22-24m high, which is broadly equivalent to 7-8 residential storeys.
- 5.4. The 'Spurs Shop' is located immediately west of White Hart Lane stadium which is identified as a detractor in the Conservation Area Appraisal. A group of three notable buildings lie between Spurs Shop and Bill Nicholson Way to the north: comprising No.744 High Road 'Warmington House' (listed Grade II); the Dispensary (locally listed); and Red House Coffee Palace (locally listed).
- 5.5. 'Valentino's' nightclub (750 High Road) occupies a three storey building on the corner of Bill Nicholson Way and High Road with a single storey rear extension ('Rudolph's nightclub). The former is locally listed. A series of three-storey, terraced properties lie between Valentino's nightclub and Paxton Way all locally listed. All these properties are vacant and boarded-up. However, all are described in the Tottenham Conservation Area Character Appraisal as positive contributors to the Conservation Area and several are locally listed. Paxton Hall lies further east on the south side of Paxton Road, which is also identified as a positive contributor to the Conservation Area. The stadium's north stand lies beyond.
- 5.6. A four storey late c.20 office building (which is identified as a detractor in the Conservation Area Appraisal) lies on the northern corner of Paxton Road and High Road with a series of one and two storey light industrial buildings behind lining Paxton Road. They also include a single storey Jehovah's Witness Kingdom Hall. Further east long Paxton Road are ticket offices associated with the Club and an open car park used on match days.
- 5.7. Immediately north of the Paxton Road/High Road office building lies the Grade II listed No.774 'Fletcher House', which is set back from the High Road and partially screened by a semi-mature deciduous tree. Fletcher House was until recently occupied by the Coop funeral parlour. A former petrol filling station, which has been converted to another temporary Spurs Shop, lies immediately north. It is identified as detracting from the Conservation Area in the Character Appraisal. Further north lie two storey, late c.20 office buildings associated with the N17 Studios light industrial estate. These buildings abut Grade II* listed Dial House to the north, which is set closer to the High Road.
- 5.8. A three storey terrace running north of Dial House up to and including 802 High Road comprises predominantly Grade II listed buildings, but includes two Grade II* structures: No.796 High Road 'Percy House'; forecourt walls and railings to Percy House.
- 5.9. The next block of three storey terraced properties (Nos.804/806) are not listed, but are identified a positive contributors to the Conservation Area. Immediately north lie Nos.808/810 High Road, which are listed grade II*. The latter has just benefited from significant English Heritage investment and has been externally renovated.
- 5.10. The two-storey, locally listed 'Thames Bookmakers' shop lies on the corner of Northumberland Park and High Road. Behind it to the east, lie Nos.2, 4 and 6 Northumberland Park, which are also locally listed and within the Conservation Area.

- 5.11. Light industrial buildings (including the 'Stadium Business Park') and various vehicular access points lie further east along Northumberland Park. A pair of three-storey, semi-detached dwellings, lie between this area and the residential properties of Worcester Avenue and are set back behind small gardens.
- 5.12. The northern section of Worcester Avenue is effectively a cul-de-sac and is lined by two storey c.20 terraced housing on both sides. The character of Worcester Avenue then changes as it becomes lined by high razor-topped walls associated with the secondary school along the eastern edge. A section of concrete panel wall separates the Paxton Road match day car park from Worcester Avenue southwards down to Paxton Road. The stadium's east stand lines the western side of Worcester Avenue down to Park Lane.

6. WIDER CONTEXT

- 6.1. The site is located in Northumberland Park Ward, one of the most vibrant and diverse parts of the borough, an area with significant levels of deprivation and higher rates of unemployment than in the rest of Haringey or London.
- 6.2. The area around the site is characterised by a diverse mix building types and uses. The predominant land-use is residential, with a high proportion of Council-owned, social rented housing, privately rented housing and houses in multiple occupation.
- 6.3. The High Road in the vicinity of the site is characterised by Victorian, Edwardian and more recently constructed three/four-story brick buildings; many of which have ground floor shop fronts. The High Road itself is generally of four lanes (with demarked bus lanes). The kerbs and footways have recently been upgraded along this stretch of the High Road by the Council and Transport for London. Some new street furniture (such as cycle stands) has been installed.
- 6.4. The Northumberland Park secondary school lies immediately east of the site on Worcester Avenue beside St Paul and All Hallows Church of England Junior and Infant Schools. St. Francis de Sales Roman Catholic Infant and Junior Schools lies immediately west of the site. Coombes Croft library lies immediately north of these schools opposite the site and is currently being extended and refurbished.

7. PLANNING CONTEXT

7.1. Strategic – London Plan

- 7.1.1. At a strategic level, the London Plan promotes London's role as a World City and the stadium redevelopment would be consistent with London Plan Policy 1.1 ('London in its global, European and UK context') which aims to support London's unique strengths, including culture and tourism. It would also be consistent in principle with Policy 3D.6 of the London Plan ('The Olympic and Paralympic Games and Sports Facilities') which recognises the potential for new or improved stadia to bring forward significant regeneration benefits.
- 7.1.2. The scheme would also be consistent in principle with London Plan Policy 2A.7 ('Areas for Regeneration') and the equivalent policy of the emerging Replacement London Plan (draft Policy 2.14) because it would contribute to the economic and social regeneration of this part of Haringey. A development on this scale would also be consistent with draft Policy 2.7 of the Replacement London Plan ('The Outer London Economy').

- 7.1.3. Individual elements of the development (such as the hotel, foodstore and housing) are also supported by strategic development plan policies. The hotel is consistent with the objectives of London Plan Policy 3D.7; the foodstore contributes to the overall regeneration benefits of the development and is supported by London Plan Policy 2A.7; the housing is supported by London Plan Policy 3A.1 ('Increasing London's Supply of Housing') and by achieving the maximum amount of housing on the site consistent with good design and providing affordable housing in line with local requirements could also comply with the requirements of London Plan Policies 3A.3 and 3A.10.
- 7.1.4. In addition, there is a raft of relevant London Plan policies covering design (Policies 4B.1 and 4B.5), the promotion of world-class architecture (Policy 4B.2) and the requirements for large buildings (4B.10). There is also a suite of policies relating to built heritage (Policies 4B.11, 4B.12 and 4B.13) where the emphasis is on re-use in a way that supports economic development and regeneration.

7.2. <u>Local policy - Haringey Unitary Development Plan (UDP)</u>

- 7.2.1. Haringey's UDP supports the concept of a large-scale, stadium-led mixed use development is embedded in Haringey's Unitary Development Plan.
- 7.2.2. A large portion of the site is given a site specific allocation in the 2006 UDP for a stadium-led, mixed-use development, which includes housing (Proposal SSP13). The allocation includes the part of the site that fronts Tottenham High Road that falls within the North Tottenham Conservation Area but does not make any specific proposals for that part of the site. The majority of buildings on the site are considered to be of no historical or architectural interest, and have a negative impact on the general area. However, there are a number of listed buildings located on the site, as well as a number of locally listed and unlisted buildings within the conservation area that are considered to make a positive contribution.
- 7.2.3. The majority of the rest of the site is within one-of-two Defined Employment Areas (DEAs) where Policies EMP3 and EMP4 apply to protect existing employment locations for employment generating uses and allow redevelopment where it would result in an increase in the number of permanent jobs and wider regeneration benefits. These designations relate primarily to the 'N17 Studios' (also known as the Wingate Trading Estate).
- 7.2.4. Approximately 90% of the N17 Studios have been demolished by the club. Using a jointly agreed Council and THFC relocation strategy, most of the tenants have relocated into the Tottenham area.
- 7.2.5. Policy AC3 describes the redevelopment and expansion of the Tottenham Hotspur Football Club stadium as a 'catalyst for prime regeneration' in the Tottenham High Road Regeneration Corridor.
- 7.2.6. The saved policies of the UDP promote good design, both in general (Policies G1, G2 and UD4), and in specific design and amenity considerations (Policies UD3 and UD6). Policies also encompass the built heritage, largely replicating national policies for heritage assets, such as listed buildings and conservation areas, whilst establishing a local list of buildings of interest (Policies CSV1 to CSV7).

7.2.7. Tottenham High Road and the Northumberland Park Ward are identified as a priority for regeneration in a series of planning, regeneration and neighbourhood renewal strategies produced by London Borough of Haringey, including the Haringey City Growth Strategy, the Tottenham High Road Strategy, Narrowing the Gap: Haringey Neighbourhood Renewal Strategy, Haringey Employment Partnership Employment and Skills Strategy and the Haringey Regeneration Strategy. The High Road Strategy identifies the redevelopment of the stadium as a major opportunity to support wider regeneration and the Regeneration Strategy describes redevelopment as a major gateway project for the borough.

8. PLANNING HISTORY

8.1. The full planning history has been reviewed and there are no issues relevant to the application arising. For the full history, please see Appendix 1.

9. DETAILS OF PROPOSALS

- 9.1. The development is submitted a hybrid application would contain the following elements:
- 9.2. Full application for the following (HGY/2010/1000)
 - 9.2.1. A new Football new stadium with a 56,250 seating capacity provided as follows:

a. Lower Tier: 21,324 seatsb. Middle Tier: 5,510 seatsc. Box Tier: 1,180 seatsd. Upper Tier: 28,236 seats

- 9.2.2. At its highest point, the roof would be 41 metres above the surrounding pavement.
- 9.2.3. The new stadium would be constructed to the north of the existing stadium on land currently occupied by an industrial estate. The phasing programme allows the change from the old to the new stadium over the course of one season so Spurs would not have to be relocated to a temporary pitch.
- 9.2.4. A 7,432m sq. supermarket located between the north of the existing stadium and Northumberland Park. It would be 3 storeys high on Northumberland Park and nearly 8 storeys next to the Stadium. 401 car parking spaces would be provided.
- 9.2.5. Retention and reuse of the 4 heritage buildings in the south western part of the site. Proposals include a courtyard providing an intimate setting for a series of listed and locally listed buildings which are now incorporated in the scheme. To the east would be a new podium plaza, and a major new civic space suitable for open air activities both on match days and at other times.
- 9.2.6. A new Club Museum and Club Shop would be provided beneath the podium plaza, fronting onto the courtyard.

- 9.2.7. New offices for the charitable Tottenham Hotspur Foundation would form the southern edge of the new south podium plaza, occupying first floor of the new block.
- 9.3. Outline application (HGY/2010/2001) for a hotel and housing as follows:
- 9.4. Up to 200 new residential units will be provided. A breakdown of tenure and accommodation size is as follows:
 - i. 50% of habitable rooms are affordable
 - ii. Entrances would be located to the north, east and south of the building
 - iii. 121 car parking spaces are proposed for residents of the development
 - iv. A 150-bedroom hotel (approx 12-storeys) with restaurant in the south eastern part of the site fronting onto Worcester Avenue.
- 9.5. Conservation Area Consent Application (HGY/2010/1002)
 - 9.5.1. An application for conservation area consent seeking approval for the demolition of the following buildings in the North Tottenham Conservation Area
 - 9.5.2. 734-740,742,744a,752a,752b,752c,754-766,768-772,776,778-788,806a and 806b High Road N17 Paxton Hall, Paxton Road and 2-6 Northumberland Park London N17 and any
- 9.6. <u>Listed Building Consent Application for Warmington House No. 744 High Road (HGY/2010/1003)</u>
 - 9.6.1. An application for listed building consent seeking approval for internal and external modifications to Warmington House (Grade II listed).
- 9.7. <u>Listed Building Consent Application for Fletcher House, No. 774 High Road (HGY/2010/1004)</u>
 - 9.7.1. An application for listed building consent seeking approval for the demolition of Fletcher House (Grade II listed).

10. CONSULTATION

- 10.1.The Council undertook wide consultation with both Statutory Consultees and with local Residents.
- 10.2. The Statutory Consultees include:
 - i. The Greater London Authority (GLA)
 - ii. London Development Agency
 - iii. Transport for London
 - iv. English Heritage
 - v. Natural England
 - vi. Environment Agency
 - vii. Thames Water
 - viii. British Waterways
 - ix. Commission for Architecture and the Built Environment (Cabe)
 - x. Greater London Archaeological Service
 - xi. London Waste
 - xii. Network Rail

- xiii. The Highways Agency
- xiv. Corporation of London
- xv. North London Chamber of Commerce
- xvi. The Metropolitan Police
- xvii. London Borough of Barnet
- xviii. London Borough of Camden
- xix. London Borough of Enfield
- xx. London Borough of Hackney
- xxi. London Borough of Islington
- xxii. London Borough of Waltham Forest
- xxiii. The Ancient Monuments Society
- xxiv. The Council of British Archaeology
- xxv. The Society for the Protection of Ancient Buildings
- xxvi. The Georgian Group
- xxvii. The Victorian Society
- xxviii. The Twentieth Century Society

10.3. English Heritage

English Heritage is the governmental advisory body and statutory consultee for the historic environment and heritage assets. It must be notified of every listed building application in Greater London, and may: authorise the Council to determine the application as it sees fit, direct refusal or attach conditions to a permission. It may also recommend to the Secretary of State whether or not the application should be called in on heritage grounds.

10.4. Mayor of London

The Mayor is responsible for strategic planning for London and applications which are of strategic importance to London must be referred to the Mayor to ensure that they are consistent with the London Plan and good strategic planning in London. The Mayor must be notified of the Council's draft decision and conditions, and may either allow the decision to issue as drafted, direct refusal or take over and determine the application (where appropriate for him to do so). If the Mayor decides an application, he will be responsible for setting conditions and collecting section 106 contributions.

- 10.5.23,000 letters were sent to local residents
- 10.6. A Development Management Forum on the scheme was held on the 24th June 2010. The minutes are contained in Appendix 2.

11. RESPONSES

- 11.1.A Development management Forum was held on the revised application on the 24th of June at White Hart lane 6th Form Centre. Approximately 30 residents attended.
- 11.2.To date this time the application has generated 399 responses which have been logged by the council and are available to view on the Planning website. 345 responses were supportive of the plans and 43 are in objection. The remaining numbers are made up of neutral comments and 11 responses from groups and statutory consultees such as neighbouring authorities, the Greater London Authority and CABE. The Planning service has a policy of accepting comments right up to the

Committee hearing and in view of this the figure is likely to rise further before the planning application is determined.

11.3.A summary of all residents and stakeholder objections or comments on the scheme can be found in appendix 2.

12. EQUALITIES IMPACT ASSESSMENT

- 12.1.In determining this planning application the Council is required to have regard to its obligations under equalities legislation including the obligations under section 71 of the Race Relations Act 1976. This section requires that in carrying out the Council's functions due regard must be had, firstly to the need to eliminate unlawful racial discrimination, and secondly to the need to promote equality of opportunity and good race relations between persons of different racial groups. Members must have regard to these obligations in taking a decision on this application. Part of this consideration will be whether the approval of this application could have an adverse impact on equality of opportunity, or disadvantage some racial groups. If the Committee considers that it would, they should consider whether the adverse impact be reduced by taking particular measures.
- 12.2. The impact of this scheme has been considered in relation to section 71 as set out above. The Development will have an impact on the local community and in view of the diversity of the Northumberland Park area where a large proportion of homes and business units are owned by members of Black and Minority Ethnic communities. The conclusion of the attached Equalities Impact Assessment is that this application will have a significant impact on BME communities. However, it is considered, that the delivery of the development itself will ultimately have a positive impact and promote equality of opportunity through improved housing (including affordable and family housing), regenerating the physical environmental, providing local employment and improving sporting facilities.
- 12.3. The full Equalities Impact Assessment is included within Appendix 3.

13. RELEVANT PLANNING POLICY

13.1. Tables of the relevant planning policies, at National, London and Local level can be found in appendix 4.

14. ANALYSIS/ASSESSMENT OF THE APPLICATION

14.1. Regeneration issues

- 14.1.1. The redevelopment of the football stadium as part of a mixed use development is acceptable in principle. The adopted Haringey UDP includes a site specific allocation for an expanded football stadium and mixed use development on the south of the site.
- 14.1.2. The project will enable the significant regeneration of this part of Haringey in accordance with Haringey UDP policy AC3 (Areas of Change) and London Plan policy 2A.7 ('Areas for Regeneration'). The development will bring new jobs, increase local investment and upgrade the local environment

14.1.3. The inclusion of a hotel is welcome and would accord with the above policy objectives. London Plan policy 3D.7 and policy 4.5 of the draft replacement London Plan also support the inclusion of a hotel in the development.

14.2. Employment issues

- 14.2.1. The proposal complies with employment policies within the Haringey UDP. The northern section of the site is covered by Policy EMP3 of the UDP which designates them as Defined Employment Areas (DEA 8 and DEA 20) and which includes the N17 studios. Policy EMP3 seeks to protect employment use and states that such sites are potentially suitable for a range of employment uses, including leisure, retail, and day nurseries, creative and cultural industries.
- 14.2.2. A joint Council and THFC relocation strategy was agreed as part of the pre application discussions on this scheme and has successfully relocated existing businesses on the site. For example of the businesses relocated from N17 studios approximately 70 % have been re-located within 2 miles of the site.

14.3. Retail issues

- 14.3.1. The proposals incorporate a large footprint food store approx 7,150 sq m on the northern edge of the site. The food store is an important element of the scheme as it supports the financial viability of the development. It contributes significantly to the direct and indirect regeneration impacts of the development, creating employment and the potential for major "spin-off" benefits because of the activity associated with the store; and will be a major contributor to the regeneration of this part of Tottenham.
- 14.3.2. The Council's own retail study carried out as part of the LDF evidence base research suggests that there is capacity for 8,000 sq m of additional retail floor space in the Borough. This site is slightly outside the boundary of the Bruce Grove/ Tottenham High Road District Centre. Under the sequential test assessments required, as set out under the terms of P.P.S. 6 'Planning for Town Centres' The Council is required to assess the availability of large sites suitable for retail use within the Town centre. The Council has not to date identified any other site within the existing neighbouring town centres that could accommodate a store of this size.
- 14.3.3. PPS4 sets out the Government's revised policy framework for planning for sustainable economic development in urban and rural areas (including town centres). Four planning statements have been merged to create a single PPS a planning framework designed to support economic growth and pull together town centre and retail policy statements.
- 14.3.4. The new PPS4 sets a wider "impact test" which gives councils a better tool to measure the wider positive and negative effects of retail and other town centre related development. The new "impact" test examines a wider range of factors including retail diversity, sustainable transport and accessibility, consumer spending, loss of trade, impact on town centre investment, addressing climate change, scope for regeneration and job creation.
- 14.3.5. The inclusion of a supermarket also needs to address the criteria relating to the creation of "sustainable economic development" as set out in PPS 4 and

amplified in PPG13 which seeks to locate major developments in locations which are accessible by public transport. The Councils own retail study indicates that over a third of people in the borough do not have access to a car for shopping purposes. This site has a Public Transport Accessibility Level of 4 where 6 is classed as excellent. There are very good bus links to the site which is also very close to White Hart Lane Station.

- 14.3.6. In retail policy terms, the creation of this quantity of retail floor space in this location is acceptable for the following reasons:
 - i. It would meet a demonstrable need for retail facilities in North Tottenham.
 - ii. The location of the supermarket in this part of North Tottenham complies with the sequential test and is located within an accessible location with good public transport links. This gives shoppers the potential for linked trips whereby visitors to the supermarket also shop in other shops in the surrounding area
 - iii. The supermarket would have a positive economic effect on the local economy as it would create approximately 430 jobs directly (370 net jobs) the inclusion of a supermarket in the scheme contributes to the positive impact of development in regeneration terms
 - iv. The supermarket would not be likely to adversely impact on the vitality and viability of any existing town centre

14.4. Housing

14.4.1. Supply of Housing

- 14.4.1.1. The current proposal will provide up to 200 residential units, which represents a reduction in the 500 units originally proposed in the previous scheme. These are welcomed in terms of increasing Haringey's supply of housing in accordance with UDP policy G3 and London Plan policy 3A.1.
- 14.4.1.2. The Haringey UDP 2006 sets an indicative figure of 500 housing units within the site specific allocation for this site. (Site specific proposal No 13 of the UDP) As with all the indicative figures contained within the 2006 UDP sites schedule this figure has not been tested against current design or environmental standards. The southern development will incorporate up to 200 new homes in the form of town houses, maisonettes and apartments. Outline planning permission with "appearance" and "scale" as reserved matters is being sought for this element of the scheme. The inclusion of 200 residential units in the scheme is considered acceptable. Officers are confident that this level of residential accommodation will meet current design and amenity space standards

14.4.2. Housing Tenure

14.4.2.1. The applicant has advised that the housing is proposed as 50% private housing and 50% affordable accommodation with a tenure split between social rented and intermediate accommodation to meet local housing

- needs in this part of Haringey, providing it is secured through the terms of this planning application.
- 14.4.2.2. For assessment purposes, the applicant has provided an indicative mix of unit sizes in accordance with the Council's adopted Housing Supplementary Planning Document on the basis of a 50/50 split of private and affordable housing1 and a tenure split of 70/30 (social rented/intermediate). The indicative mix is as follows:

No. Bedrooms	No. Units	Percentage
1	56	28%
2	56	28%
3	49	24.5%
4	39	19.5%
Total	200	100%

- 14.4.2.3. This would mean approximately 44% of the affordable homes would be suitable for families2.
- 14.4.2.4. The new housing is now arranged in a single crescent-shaped building on an east west axis rising from a minimum height of 23m above site datum at either end to a maximum of 36m in the middle. This height is considered acceptable in this location. However, in view of the potential impact of an increase in the height of the residential building on neighbouring properties. An appropriate condition is recommended seeking to limit the height of the proposed residential building in any future detailed scheme.
- 14.4.2.5. The parameter plans show a which building sits above its own podium, which encloses 121 residential car parking spaces, cycle parking, waste and recycling facilities. A series of three storey townhouses will line the podium along Park Lane with small front gardens to the street.

14.4.3. Residential mix

14.4.3.1. There are major constraints on this site in relation to its suitability for family use given the proximity of the football stadium and this will need to be assessed against current standards on receipt of the detailed scheme.

14.4.4. Space Standards

- 14.4.4.1. All the proposed units comply with the space standards in the Housing SPD.
- 14.4.4.2. All will meet Lifetime home standards and 10% will be wheelchair accessible

¹ Based upon habitable rooms

² Three bedrooms or more with direct access to high quality private amenity space. OFFREPC

14.4.5. Density

14.4.5.1. The football club have not provided a density figure which accords with the guidance for mixed use set out in the Haringey Housing SPD; this will need to be assessed as part of the detailed scheme. A residential density figure has been provided which gives a density figure of approximately 400 habitable rooms per hectare, which places the scheme within the density range set in the London Plan.

14.4.6. Children's play space/Amenity space

14.4.6.1. The Mayor's Draft Housing Design Guide states that all residential units should have private amenity space, or if not possible for exceptional reasons, a winter garden should be provided. The current illustrative scheme includes a private residential garden facing onto Park lane, individual balconies and a green roof. The detailed scheme will need to be assessed with regard to current GLA/Haringey policies at the time it is submitted. The Mayors stage 1 report asks for full details of the proposed play provision which has not been received at the time of writing.

14.4.7. Car Parking

14.4.7.1. The current scheme will incorporate 130 car parking spaces, a ratio of 0.65 spaces per unit which accords with the policies in both the Haringey UDP and the London Plan.

15. URBAN DESIGN

15.1. Stadium

- 15.1.1. The proposal to redevelop the stadium has significant impact on the urban form of the area. The existing stadium, although much larger in bulk, height and massing than surrounding buildings, replicates rectilinear form which fits within the historic street pattern. The current White Hart Lane stadium is also positioned off the High Road, set behind existing historic buildings, and therefore is only glimpsed from the main thoroughfare. However, the building does have an overbearing presence on the streetscape of both Park Lane, Worcester Avenue and Paxton Road, to the south, east and north of the stadium respectively.
- 15.1.2. The proposed stadium would do much to alter the form of the existing urban block and the relationship of the stadium to the High Road. The elliptical form of the stadium, although radically different from any building in the area is considered to be acceptable, as it provides the optimum form for a stadium and can with appropriate detailing and landscaping, be successfully incorporated into an orthogonal street pattern.
- 15.1.3. The proposed siting of the stadium within the application site is considered to be optimal; the site is constrained by the conservation area and listed buildings to the western edge, the school to the east, and residential areas to the north and south. The position of the stadium allows the continual play of fixtures on the site which is a necessity for the Club and provides the best balance possible between the numerous constraints. In particular, it allows for the retention of more historic assets within the conservation area, and largely

- minimises the impact of overshadowing on residential properties adjacent to the site.
- 15.1.4. The position of the stadium also allows the building to become an integral part of the urban fabric; it will positively address the High Road, increasing activity on the back edge of the pavement. It will also be the focal point in long views up and down the High Road; therefore the stadium will act as a landmark.
- 15.1.5. The approach to the architecture of the stadium is welcome, and it will be executed in high quality, durable materials. As such, it is considered that the stadium will positively enhance this part of Tottenham.
- 15.1.6. The stadium, at nearly 14 storeys in height, is categorised as a tall building. Policy UD9 of the Council's UDP promotes a plan lead approach to tall buildings in accordance with guidance issued by Cabe and English Heritage. Applications for tall buildings will be addressed against the following criteria;
 - i. High design quality
 - ii. Appropriate size, setting and relationship to surroundings.
 - iii. Wind turbulence and overshadowing;
 - iv. and impact on historic environment, Green Belt and MOL
- 15.1.7. It is considered that the stadium achieves a high design quality, which is recognised by Cabe. Whilst the stadium is significantly larger than any other building within its context, this is not unexpected. The stadium's proportions are dictated by its use and as such a specialist building it is appropriate that it has a visible presence. Therefore, the stadium will not fit into its context by being of a similar height and massing of the surrounding buildings, or by replicating the setting or characteristics of the existing urban grain. However, officers are satisfied that the proposed stadium is an appropriate size and form, that its setting and relationship with its context is optimal for its use as a stadium, as well as to integrate it into the existing streetscape. considered, as detailed in para 1.1.3, that the stadium siting responds to the constraints of the historic environment, and to acts to minimise overshadowing around the site. There will be some increase in overshadowing of southern properties in Worcester Ave however this must be balanced against the design improvements across the whole of the site and neighbouring area and against the improved design context of what is proposed for the Ave. On balance the design of the stadium is fully supported.

15.2. Supermarket

- 15.2.1. The proposed supermarket is significantly larger than any of the buildings in the vicinity (with exception to the new proposed stadium), with an expansive footprint.
- 15.2.2. The proposed supermarket is 140m in width, and 85m deep. The building is 10m/3 storeys in height on the Northumberland Park elevation, which rises to 15m/5 storeys in height after a set back of 16m to the rear. The revised scheme also includes an additional set back storey with roof garden which will house the Club's office and hospitality lounges, which takes the total height of the building to 19.5m. The hospitality accommodation is linked to the stadium by way of a footbridge.

- 15.2.3. The differentiation in the heights of the building is important as the development presents a 3 storey elevation to Northumberland Park, which respects the height of the adjacent Victorian buildings. The rear 5 storey element of the building is also considered acceptable; the set back will limit the impact on the street scene of Northumberland Park. To the west of the site is a terrace of three storey Georgian buildings (No. 796- 813 High Road). Although the listed buildings are lower than the maximum height of the supermarket, the distance between the flank of the supermarket and the rear of the terrace, plus the set back of the upper storey is sufficient so that the supermarket will not be able to be viewed from the public realm within the High Road, and therefore will not have a detrimental impact on the setting of the conservation area, or on the setting of the listed buildings. However, the proposal to include green screening to the western flank of the building is considered vital to ensure the outlook from the rear of the listed buildings is maintained.
- 15.2.4. The design details of the supermarket are considered largely acceptable; the building has a long frontage, which at first floor level has slim, vertical windows which help break-up the façade and give a sense of rhythm. The proposed windows will be installed with opaque glass; this will ensure the level of privacy for the residents opposite is maintained, and that light pollution at night is minimised. However, the success of the frontage will be dependent on the quality, and colour palette of materials used and how the proposed materials blend with building materials within the vicinity. Cabe, the Haringey Design Panel and residents have raised this issue, as such it should be conditioned for approval by officers.
- 15.2.5. At the street level, the original designs for the supermarket showed very little activity; the street elevation was largely dominated by screened car parking, and only one entrance to the store at the western corner of Northumberland Park. It was considered unacceptable as it provided a dead frontage to the street, and had the potential to cause safety concerns for pedestrians.
- 15.2.6. The revised scheme includes a café and an increase in the number of entrance lobbies which will increase activity and overlooking both into the street, and into the ground floor car parking. The uses will also shield the view of car park, which would improve the amenity of the streetscene.
- 15.2.7. There has been some concern raised in consultation responses that the footpath outside the supermarket is too narrow. The minimum distance between the proposed building frontage and the back of footpath will be 4m and this is acceptable in design terms.
- 15.2.8. Consultation responses have also shown that a number of local residents from Northumberland Park Road are concerned that the supermarket building will cause a reduction in the levels of daylight and sunlight that they currently enjoy. Officers asked for further analysis of this issue, and its has now been demonstrated that whilst there will be a reduction in the daylight and sunlight levels for certain properties on the northern side of Northumberland Park around the winter equinox, the losses are within the thresholds set by BRE guidelines. Therefore, whilst the officers recognise that there may be a reduction for certain residents in the amount of light they normally receive over December and January, the reduction is within normally accepted design criteria, and as such, this issue alone does not provide justification for the redesign of the supermarket which residents are requesting.

15.3. Hotel

- 15.3.1. The revised scheme includes a new 150 bed hotel (13,335m2) which has been relocated to the eastern side of the site adjacent to Worcester Avenue. The outline application for the hotel includes all elements of the proposed hotel with "appearance" and "scale" as reserved matters.
- 15.3.2. The proposed hotel, which has a triangular plan form, will rise to a maximum height of 41m above site datum. The proposed hotel is conjoined with the stadium at its lower levels, which accommodates 40 parking spaces.
- 15.3.3. The hotel will accommodate its own restaurant, but the facilities normally associated with an upper medium tier hotel (e.g. conferencing and banqueting) will be provided by the stadium's facilities.

15.4. Housing

- 15.4.1. The new housing is now arranged in a single crescent-shaped building on an east west axis rising from a minimum height of 23m above site datum at either end to a maximum of 36m in the middle which is approximately 12 storeys.
- 15.4.2. The building sits above its own podium, which encloses 121 residential car parking spaces, cycle parking, waste and recycling facilities. A series of three storey townhouses will line the podium along Park Lane.
- 15.4.3. Access to the residential parking is from Park Lane. Access to podium level is adjacent the residential building and via staircases and two lifts at the eastern and western ends.

16. CONSERVATION/ HERITAGE ISSUES:

- 16.1. Conservation Area: History, Designations, Character:
 - 16.1.1. Tottenham High Road has its origins in the Roman period as it forms the successor to Ermine Street, which connected London, via Bishopsgate with Lincoln and York. From this point onwards, the High Road has always been part of the important line of communication through North London, and has developed from as early as the 14th and 15th Centuries, with inns, almshouses and residential properties lining the road. The history of the High Road, which includes periods of prosperity and decline, has resulted in a wide range of historic buildings, from different periods and architectural styles which now line the High Road.
 - 16.1.2. The historic and architectural importance of the High Road was recognised by English Heritage, who encouraged Haringey Council to create a continuous conservation area covering the whole length of the High Road, a distance of 2 ¼ miles (3.6km) known as the Tottenham High Road Historic Corridor. The corridor comprises of 6 individual conservation areas.
 - 16.1.3. It is the North Tottenham Conservation Area which is affected by the proposals. Originally designated in 1972, it has been subsequently extended 3 times, with the current boundary being adopted on the 13th July 1998. The North Tottenham Conservation area is characterised by a range a range of buildings fronting the High Road, of varying age, scale, materials and architectural form. It includes some important groups of early Georgian

properties that represent the most architecturally and historically noteworthy features of the area. It is also fronted by Victorian terraces and groups of infill properties built in the late 20th Century. A full description of the character and appearance of the conservation area is contained within the North Tottenham Conservation Area Appraisal which was adopted on 26th February 2007, with amendments made and adopted on the 9th March 2009.

16.2. Policy Context

- 16.2.1. The Council have assessed the proposals as set out in the guidance within the Planning (Listed Buildings and Conservation Areas) Act 1990, PPS5: Planning for the Historic Environment 2010, the London Plan and the UDP.
- 16.2.2. Section 66 of the Planning (Listed Buildings and Conservation Areas) Act 1990 requires local planning authorities to have special regard to the desirability of preserving listed buildings and their settings. Section 72 of the Act states that local authorities have a duty to ensure that new development within conservation areas pays special attention to the desirability of preserving or enhancing the character or appearance of that area.
- 16.2.3. On 23 March 2010, the Department of Communities and Local Government issued PPS5 Planning for the Historic Environment ('PPS5'). This document is accompanied by an Historic Environment Planning Practice Guide, which was published at the same time.
- 16.2.4. PPS5 replaces both PPG15 and 16 to bring in a new integrated approach to the historic environment removing the distinction between buildings, archaeological remains and landscapes grouping all as 'Heritage Assets'. The definition of 'Heritage Asset' has been broadened and now covers all designations listed buildings, conservation areas, scheduled monuments etc. but also recognises locally listed buildings (not nationally designated) as being sufficiently important to warrant consideration.
- 16.2.5. Significance is defined in PPS5 as the 'value of a heritage asset to this and future generations because of its heritage interest. That interest may be archaeological, architectural, artistic or historic' (PPS5 Annexe 2). Significance is therefore the total heritage interest of an asset covering all the statutory designations and also those assets considered important in heritage terms but without national designation, such as 'locally listed' buildings.
- 16.2.6. The Government's overarching aim that 'the historic environment and its heritage assets should be conserved and enjoyed for the quality of life they bring to this and future generations' is set out in paragraph 7 of the introduction to PPS5. Policy HE7.4 sets out two general principles that local planning authorities should take into account when determining applications for consent relating to heritage assets: (1) 'the desirability of sustaining and enhancing the significance of heritage assets, and of utilising their positive role in place-shaping; and (2) the positive contribution that conservation of heritage assets and the historic environment generally can make to the establishment and maintenance of sustainable communities and economic vitality by virtue of the factors set out in HE3.1.'
- 16.2.7. Policy HE7.5 provides guidance on new development, and states that local authorities 'should take into account the desirability of new development making a positive contribution to the character and local distinctiveness of the

historic environment. The consideration of design should include scale, height, massing, alignment, materials and use.'

- 16.2.8. Policy HE9 sets out the additional policy principles guiding the consideration of applications for consent to designated heritage assets (listed buildings and conservation areas included). HE9.1 states that substantial harm or loss of a grade II listed building should be wholly exceptional. HE9.2 states that where an application would lead to substantial harm or loss this should be refused unless it can be demonstrated that there are substantial public benefits which outweigh the harm or loss. Alternatively harm or loss can only be justified where it can be demonstrated that there is no viable future for the building or site. HE 9.4 states that the greater the harm to significance the greater the need for justification. HE9.5 states the need to consider the relative significance of an undesignated element of a conservation area affected by a proposal. Where an element makes a positive contribution it should be considered against the guidance set out in HE9.1 to 9.4.
- 16.2.9. Policy HE10 sets out principles for development affecting the setting of a designated heritage asset. HE10.1 states that local authorities 'should treat favourably applications that preserve those elements of the setting that make a positive contribution to or better reveal the significance of the asset', and that any harm to the setting needs to be weighed against the wider benefits of the application. HE10.2 states that local authorities 'should identify opportunities for changes in the setting to enhance or better reveal the significance of a heritage asset. Taking such opportunities should be seen as a public benefit and part of the process of place-shaping'.
- 16.2.10. The emphasis on the preservation and enhancement of the historic environment is also reflected in Haringey's UDP policies, which upholds a presumption against the demolition of heritage assets (of listed and locally listed buildings and positive contributors to the conservation area).

16.3. Analysis of Policy

- 16.3.1. The Club's current proposals include the demolition of one statutorily listed building, and a number of locally listed buildings which make a positive contribution to the character and appearance of the conservation area.
- 16.3.2. The Club have predicated the case for demolition of the listed building and those within the conservation area, on the regenerative impact of the scheme and the benefits the scheme will have in terms of improvements to retained heritage assets in and around the site.
- 16.3.3. PPS5 does provide a basis for the principle of demolition in exceptional circumstances:

PPS5 Para HE9.1 states that: "Loss affecting any designated heritage asset should require clear and convincing justification. Substantial harm to or loss of a grade II listed building, park or garden should be exceptional."

PPS5 Para HE9.2 states: "Where the application will lead to substantial harm to or total loss of significance local planning authorities should refuse consent unless it can be demonstrated that:

- The substantial harm to or loss of significance is necessary in order to deliver substantial public benefits that outweigh that harm or loss;"
- 16.3.4. Policy CSV 7 of Haringey's UDP mirrors PPS5 and supports the case for demolition in a conservation area in exceptional circumstances. CSV7 states: "In some exceptional circumstances, if substantial community benefit would result from total or substantial demolition of buildings in Conservation Areas the Council may consider this argument to be acceptable. Each case will be judged on its merits and weighed against arguments in favour of the buildings preservation".
- 16.3.5. Officers consider that there is relevant and appropriate justification for the demolition in this case. Whilst a proposal for a new stadium is not unusual, it is considered that the context of the Spurs stadium is unique within London and probably the UK. There are very few football clubs that have remained on their original site, throughout their history, and are situated within a densely populated urban area, abounded by listed buildings, and a conservation area. As such, the proposal is unique as it allows the Club to stay on their historic site and the demolition as part of the scheme would result in wider regeneration benefits for the local and wider community.
- 16.3.6. Given the environmental, economic and social context of the site, the scope and content of the community/public benefits case is critical. Northumberland Park ward is the 10th most deprived ward in the country and suffers from high crime rates, high unemployment and has a highly transient community.
- 16.3.7. Therefore, the Council expect that the scheme should not only have a regenerative impact on the area, but will also have material benefits for the character and appearance of the conservation area, and the heritage assets, to balance any negative impacts of the scheme.

16.4. Impact of the scheme on heritage assets

- 16.4.1. In order to accommodate the proposed development, it will be necessary to demolish a number of buildings within the North Tottenham High Road Conservation Area. These include 1 Grade II statutory listed building No. 774 Fletcher House, 11 Locally listed buildings, and 4 buildings which make a positive contribution to the Conservation Area.
- 16.4.2. Heritage Assets within the conservation area to be demolished:

Listed Grade II:

• Fletcher House (No. 774)

Locally Listed:

- 742
- 754 to 766 (even) (7 buildings)
- 2 to 6 Northumberland Park (3 buildings)

Positive Contributors:

- 752 A, B and C (3 buildings)
- Paxton Hall
- 16.4.3. There are also four buildings to be demolished which currently detract from the character and appearance of the Conservation Area and therefore are suitable for careful redevelopment. These are:
 - 738 -740 (Spurs Club shop)
 - 744a
 - 768-772
 - 776 (disused petrol station and Spurs shop).

16.5. The principle of demolition of heritage assets:

- 16.5.1. The primary reason for this extent of demolition is that the heritage assets either sit under the footprint of the proposed stadium, or they are sited within space that is required to ensure safe crowd circulation on match or event days. The applicant has carefully demonstrated that the proposed siting is the optimum position in terms of causing the minimal disturbance to the conservation area and the heritage assets. Council officers are satisfied that the proposed position of the stadium provides the best balance between of the constraints of the historic environment, the relationship of the stadium with the High Road, and ensuring that the stadium functions safely.
- 16.5.2. Ordinarily the extent of demolition would be considered detrimental to the character and appearance of the conservation area; however, it is considered that the high quality architecture displayed within the stadium and the landscaping combined with the retention of the selection of the best of the High Road frontage could provide an improvement to the conservation area. The combination of high quality modern architecture, and the conservation and re-use of the most distinctive buildings will create a dynamic environment with a strong sense of place which will positively address the conservation area.
- 16.5.3. On this basis both the officer recommendation and English Heritage support the demolitions subject to conditions and legal agreement.

16.6. Demolition of Fletcher House (No, 774 High Road)

- 16.6.1. No. 774 Tottenham High Road (Fletcher House, Grade II listed) dates from the early 19th century. Built as one of three villas, it is now the sole survivor, but retains its original form of setting; the building is set back from the street, behind a semi-private front garden. Previous conversion to a range of uses such as flats, offices and funeral parlour has resulted in very little of the internal historic fabric being retained. The building possesses historic and aesthetic value as a handsome survivor of the late Georgian residences that developed along the High Road. It is flanked by 20th century buildings that detract from both the setting of the listed building and the character of the conservation area.
- 16.6.2. As a statutorily listed building, the presumption is in favour of its retention and preservation. PPS5 Para HE9.1 states that: "Loss affecting any designated heritage asset should require clear and convincing justification. Substantial

- harm to or loss of a grade II listed building, park or garden should be exceptional."
- 16.6.3. The proposal to demolish Fletcher House is as a result of the proposed positioning of the stadium, as the stadium will cover the majority of the footprint of Fletcher House. It is considered that although Fletcher House would lost in order to allow the positioning of the stadium, the proposed siting does provide the best balance between the constraints of the adjacent heritage assets and the relationship of the stadium with the High Road.
- 16.6.4. Due to objections by conservation groups and in particular the Georgian Group (statutory consultees), the Club did prepare case studies for officers and English Heritage to show how Fletcher House may be retained and incorporated into the stadium development. This resulted in only the façade being retained within the western edge of the stadium which compromised the authenticity and significance of the historic building and created an anomalous element within the façade of the modern building. As such, this was considered to be inappropriate as it fails to preserve the listed building in any meaningful sense and was to the detriment of the design of the stadium.
- 16.6.5. As such, officers agree that the proposal for demolition is clear and justified; the demolition is necessary for the design success of the stadium and the scheme as a whole. It should also be noted that the context and the form of the development a stadium in a conservation area is considered to be exceptional. Therefore, it is considered that PPS5 HE9.1 is satisfied.
- 16.6.6. As demolition of the listed building is being recommended a number of conditions should be applied to the scheme. PPS5 policy HE12.3 states that "Where the loss of the whole or a material part of a heritage asset's significance is justified, local planning authorities should require the developer to record and advance the understanding of the heritage asset before its lost... The extent of the requirement should be proportionate to the nature and level of the asset's significance. Developers should publish this evidence and deposit copies of the reports with the relevant historic environment record."
- 16.6.7. As a statutorily listed building it should conditioned that if Royal Commission on Historic Monuments of England (RCHME) do not wish to undertake the recording of Fletcher House themselves, the Club should procure the recording of the building to Level 2 as stated within English Heritage's publication "Understanding Historic Buildings: A guide to good recording practice". The documentation should be approved by the Council and EH prior to any demolition taking place. It should also be specified that this material should be deposited at Bruce Castle Local History Library.
- 16.6.8. It should also be conditioned that the Club should offer the Brooking Collection any original features of historic and/or architectural interest, and pay for the removal and transportation of the features to the museum. This would ensure that the materials can be used to positively in an educational manner for those interested in historic conservation and architectural history.
- 16.7. Proposed Scheme: Impact On and Integration With The Conservation Area:
 - 16.7.1. When viewing the site from the conservation area, the proposed stadium will be situated centrally along the length of the site. To the north and south of the

- stadium are two terraces consisting of a number of heritage assets which will flank the stadium.
- 16.7.2. The northern terrace is No. 790 812 High Road (even) and consists of four Grade II* listed buildings, five Grade II listed buildings, one locally listed building and two buildings that make a positive contribution to the conservation area. This terrace is considered to be one of the finest example of early Georgian architecture in the Borough, and its retention is paramount.
- 16.7.3. The southern terrace consists of No. 744 Warmington House (listed Grade II), No. 748 The Dispensary, No. 750 The Red House and No. 752 the Former White Hart, all of which are locally listed and make an important contribution to both local, and Club history.
- 16.7.4. The retention and preservation of these two terraces are considered to be key in integrating the new stadium within the historic environment. These terraces are considered to reinforce the line of the High Road, and provide a sense of continuity along the length of the Tottenham High Road Conservation Area and maintain a sense of the original scale of the conservation area.
- 16.7.5. Whilst the bulk and massing of stadium is radically different from any other building in the conservation area, it is considered that it is sited in the optimum position to positively address the conservation area and the High Road. The elliptical form allows the stadium to actively address the High Road at the main entrance where a curved glass canopy combined with the proposed feature walls meet the historic building line of the High Road, but then the stadium's form curves away from the High Road allowing the terraces to retain their prominence on the High Road.
- 16.7.6. This design also allows the activity generated by the use of the football club to increase the vitality of the character of this part of the conservation area; the current conservation area appraisal mentions the activity generated by the club on match days as being integral to the character of the area. In this way, it is felt by officers that the design approach responds positively to Policy HE7.5 of PPS5 which states: "Local planning authorities should take into account the desirability of new development making a positive contribution to the character and local distinctiveness of the historic environment. The consideration of design should include scale, massing, alignment, materials and use".

16.8. The Southern Terrace

- 16.8.1. The approach taken by the club to integrate heritage assets in the southern terrace within the modern development provides an opportunity to improve the setting of heritage assets and emphasise their significance.
- 16.8.2. The Club are proposing to retain and repair Warmington House (Grade II), No. 748 The Dispensary, No. 750 The Red House and No. 752 and adapt them to provide new, active uses which will address both the High Road, and a plaza to be created at the rear of the buildings. This change is welcomed; these buildings are easily recognised by their distinctive architectural designs, and all are key note buildings in terms of local and Club history. The creation of a plaza will enhance the setting of the heritage assets, and by virtue of being the centre pieces of the new space, it increases their significance as the heritage assets are being used positively to create a distinct sense of place. The new

plaza will provide a fusion between historic Tottenham and modern Tottenham. This approach is supported in PPS5 Policy HE10.2 which states: "Local authorities should identify opportunities for changes in the setting to enhance or better reveal the significance of a heritage asset. Taking such opportunities should be seen as a public benefit and part of the process of place shaping".

- 16.8.3. To create this plaza, two existing infill buildings (No. 742 and 744a) will have to be removed. No. 742 is a locally listed Victorian building, which was built along the flank of Warmington House. The building, although it has some merit due to its age and being contemporary with, and typical of many of the buildings along the High Road, it has an unadorned façade and a poorly integrated ground floor, which limits its contribution to the streetscene. It is also considered that removal would improve the setting of the Grade II listed building Warmington House.
- 16.8.4. The removal of No. 744a is considered by officers to be an improvement to the character and appearance of the conservation area, and the setting of the listed building as No. 744a is positioned partially over the façade of Warmington House, and has little architectural or historic merit. As such, 744a has been identified in the conservation area appraisal as being a detractor.
- 16.8.5. On balance, it is considered by officers that the loss of No.742, although locally listed, will improve the setting of the remaining buildings. Each of the buildings were designed to stand alone, due to their differing architectural styles and functions. It was only due to later unsympathetic development that the heritage assets formed a terrace and the removal will enhance the setting, and help reveal the significance of the heritage asset.

16.9. Warmington House (No. 744 High Road)

- 16.9.1. Listed building consent is sought for minor internal alterations to the ground floor and the repair, restoration and refurbishment of the building.
- 16.9.2. The proposed works are considered acceptable in principle, as not only will the works refurbish many of the historic and architectural features but they will reverse several unsympathetic alterations, especially made to the layout of the ground floor and the elevations of the building.
- 16.9.3. It is regretted that the Club have not gone further to ensure DDA compliancy throughout the building as means of 'future proofing' the building and ensuring the long term viability of the building for a range of uses.
- 16.9.4. It is considered that the submitted information with the application lacks some detail in relation to specific detailing and materials. However, a condition can be attached to ensure all works are appropriate and will preserve the special architectural and historic character of the building. A method statement for the demolition of the adjoining buildings should also be supplied to the Council for approval to ensure that the removal of accretions will not cause harm to the listed building.
- 16.9.5. With these conditions, it is recommended that the application for listed building consent be granted.

16.10. The Dispensary

- 16.10.1. The proposed works to the Dispensary are minimal and are largely confined to repair and refurbishment of the building. The minimal approach to this building is supported by officers; although not nationally listed the building has significant historic interest and retains many of its original features. It is hoped that the building can be preserved largely in its current form.
- 16.10.2. The main alterations to the building include new entrances through the eastern elevation, which are considered acceptable as they will improve the relationship of the building with the new piazza.

16.11. The Red House

- 16.11.1. The proposals to the Red House are acceptable in principle, although it is considered that further consideration of design issues will need to be undertaken by the Club to ensure that the special character of the heritage asset is preserved or enhanced.
- 16.11.2. At present, there are no proposals to alter the front elevation, however it is considered that a commercial style frontage should be created to improve the building's relationship with the High Road. Historic photographs taken in 1883 show a central entrance on the High Road frontage, with clear glazed windows and cornice and fascia; whilst it is recognised that the alterations to the front are now 'historic' they do not suit, or support the commercial nature for which the building was designed Therefore it considered appropriate to alter the front elevation to recreate a commercial frontage in line with the original design.
- 16.11.3. It is also considered that the design of the proposed rear extension needs revision; the proposal is functional in form and does not respect the architectural character of the building and would not contribute to the public space's character. Any extension should be sensitively designed to compliment the historic character of the retained building, but be modern to ensure that the piazza fuses the historic with the 21st century building; creating an exciting sense of place with a transitional character.
- 16.11.4. As such, it is considered that should the application be approved, there should be conditions that the Club provide further details of specific design details, treatment of artefacts and materials to ensure all works are appropriate and will preserve the special architectural and historic character of the building.

16.12. <u>The Former White Hart (Valentinos)</u>

16.12.1. The proposals for the alteration of the building are considered acceptable in principle. However, the design proposals for the rear and northern elevation are unacceptable; the design quality is poor and not considered to preserve the architectural character of the building. In particular, the Club should readdress the design of the northern flank; it is currently proposed that features will be applied to the flank to give the false impression of architectural detailing. This is not acceptable as due to the removal of the adjacent terrace, the building will subsequently be viewed in the round, with the northern flank being highly conspicuous in views along the historic corridor. As such, all the facades must be of the same quality now exhibited in the western and southern frontages which have historically been the primary facades.

16.12.2. As such, should the application be recommended for approval, conditions should be applied to ensure full design details for the building are submitted for the approval of officers prior to the commencement of work to ensure the special historic and architectural character of the heritage asset is preserved.

16.13. <u>Landscaping:</u>

- 16.13.1. The landscaping of the site has been identified as a public benefit of the application; as it is sited within the conservation area the Council are seeking the highest quality scheme, which will reflect the modern architecture of the new development, yet provide a new and appropriate setting for the retained heritage assets and the conservation area.
- 16.13.2. The current landscaping scheme is acceptable in principle, however, it lacks design details which are integral in ensuring that there is a cohesive and coordinated approach taken across the site.
- 16.13.3. The applicant has provided some indicative drawings showing a new High Road front boundary to Warmington House. Whilst the boundary to Warmington House is acceptable in principle, the design details are lacking to ensure that the proposal will preserve and enhance the special historic and architectural character of the listed building.
- 16.13.4. The Club have also proposed a series of 'art' panels within the indicative landscaping scheme, which would be set along the line of the historic High Road frontage on an oblique angle, which when viewed from the north or south of the site will appear as a continuous frontage on the historic building line. This proposal is not considered beneficial to the character and appearance of the High Road; whilst it would hold the line of the historic building line, the art panels combined with the bollards that are proposed between each panel (as anti-terrorist measures) is not acceptable, as they would clutter the streetscape with unnecessary elements and would not preserve or enhance the character and appearance of the conservation area.
- 16.13.5. Further details are also required in relations to the steps and balustrades, the walls, art panels, ironwork and street furniture, however, officers feel that these issues can best be dealt by condition. As such, should the application be recommended for approval, conditions should be applied to ensure a fully detailed landscaping scheme is submitted to officers for approval to ensure the scheme enhances the character and appearance of the conservation area.

16.14. English Heritage Response

- 16.14.1. English Heritage have written to support the permission and consents.
- 16.14.2. English heritage had initially objected to the scheme on the basis that whilst the retention of the southern terrace was a clear improvement to the scheme, several issues remained unresolved. These issues related to the relationship of the stadium with the High Road, reinforcing the linear character of the conservation area and improving the landscaping scheme.
- 16.14.3. The Club subsequently submitted further drawings to address the specific concerns of EH, detailing up a new canopy of the western entrance on the High Road and a new landscaping scheme for the frontage of Warmington

House. Further information was presented on the landscaping of the High Road.

16.14.4. These revisions have been considered acceptable in principle by English Heritage, however further detailing is required and as such they have specified a series of conditions which relate to the elevational treatment of the retained buildings, the design detail of the entrance canopy and the landscaping scheme. With these conditions applied to the application, EH consider that the revisions offer an appropriate balance between the wider substantial public benefits of the scheme and harm to the historic environment and that the justification for demolition has been made. As such, EH are now willing to advise the Secretary of State that listed building consent for the demolition of Fletcher House can be granted.

16.15. Additional Conservation Benefits

- 16.15.1. To readdress the balance caused by the loss of a number of heritage assets, the Council are seeking additional benefits for the Conservation Area to be secured through the Section 106 agreement.
- 16.15.2. Within the red line drawing of the application site, are two Grade II* listed buildings; No. 810 High Road, and Percy House No. 796 High Road which are both included on English Heritage's 'Heritage at Risk' Register. Both these buildings have been included within the site as they are under THFC ownership, but the Club have not proposed any works to these buildings as part of the applications. As such high quality listed buildings which are prominent buildings within the conservation area, the full repair and restoration of these buildings and the securing of long-term viable uses, which would allow their removal from the 'At Risk' Register would be considered a public benefit of the scheme. Therefore, these measures will be secured within the Section 106 Agreement.
- 16.15.3. The Club have also agreed to undertake works to the railings, where necessary, to the properties within the northern terrace, to improve the setting of the heritage assets, and their contribution to the character and appearance of the conservation area.
- 16.15.4. Further improvements have also been sought for additional listed buildings with the Club's ownership. The Club have agreed to restore and maintain the following buildings on the High Road:
 - i. Nos. 797 and 779 (both Grade II Listed)
 - ii. Nos. 818, 820, 822 (all Grade II Listed).
 - 16.15.4.1. This will be secured, with appropriate standards and timescales within the Section 106.
- i. For wider improvement to the North Tottenham Conservation Area, the Club have agreed to provided funding, in the realm of £240,000 to create a heritage improvement fund for heritage assets within the vicinity of the stadium. This fund will be administered by the Council on the basis of a Townscape Heritage Initiative Scheme, and will require a level of joint funding from other bodies.

16.16. Assessment:

16.16.1. As such, on balance, it is considered by officers that whilst the loss of heritage assets are regrettable, the scheme and its context is considered to be exceptional, and would provide public benefits in terms of regeneration of the area and by securing improvements to the conservation area. In terms of historic environment, the scheme, whilst involving the loss of 1 listed building and an additional 14 heritage assets, is outweighed by the restoration and reuse of the southern terrace (1 listed and 3 locally listed buildings), the removal of arguably the two best Georgian buildings in Tottenham (No. 769 Percy House and 810 High Road both GII*) from the English Heritage At Risk Register and funding for improvements to Heritage Assets within the North Tottenham Conservation Area.

17. LANDSCAPING AND PUBLIC REALM

- 17.1. The public realm surrounding the stadium has to function with major constraints imposed by safety standards. Crowd movement and dispersal around the stadium results in the need for a cleared space with no physical obstacles or obstructions, and to allow emergency vehicular access. However, there also need to be physical barriers to prevent unauthorised vehicles entering the site and approaching the stadium.
- 17.2. These constraints could therefore result in a utilitarian space. However, the positioning of the site within the conservation area means that a high quality public realm is required to ensure the character and appearance of the conservation area is preserved.
- 17.3. The primary design concept for the site has been developed with the aim of unifying the different elements of the scheme within the site, and to tie the site into the local context. Due to the size of the site and the differing requirements for individual spaces, the landscape architects have split the site into a series of spaces. These spaces are:
 - i. The High Road
 - ii. The podium level
 - iii. Worcester Avenue
 - iv. Park Lane and the residential frontage.
- 17.4. Each of these spaces has been individually designed to ensure the follow aims are achieved:
 - i. Create an attractive and comfortable environment for the public to use and enjoy
 - ii. Establish an identity for the area and link the site into its context and the High Road
 - iii. Create new, high quality public spaces and routes that work on match day and non-match day
 - iv. Ensure that the site is designed to afford access and enjoyment for everyone and without prejudice

17.5. The High Road

- 17.5.1. The High Road frontage between Park Lane and Northumberland Park will be treated in the following manner:
 - i. Paved in Yorkstone paving along the length of the site to create a unifying surface between the retained buildings and the new stadium where it has presence on the street frontage.
 - ii. Alongside the stadium, surrounding the main entrance and the VIP drop off point, there will be bollard elements to provide a secure boundary. Where vehicular access is necessary, the bollard elements will be retractable.
 - iii. The VIP entrance to stadium is highlighted by piers and gates which will incorporate art work.
 - iv. Tree planting where the space opens out, responding the existing pattern of tree planting along the length of the High Road.
 - v. There will be three stepped entrances to the podium level, each with lifts.
 - vi. To the rear of the southern terrace, a piazza has been created to provide a spill out area for the café and public house, and an alternative route to the High Road footpath.

17.6. The podium level:

- i. The podium level is accessed by steps, lifts and vehicular ramps from both the High Road and Worcester Avenue.
- ii. Paved in Blue Irish Limestone, it will be visually distinctive from the street level spaces, giving the space a sense of identity.
- iii. The northern podium provides access to 4 entrances into the stadium, and one into the community space provided within the supermarket building.
- iv. The southern podium is larger and provides access to the main spectator entrances.
- v. Beneath the southern podium is the Club shop, and there are two kiosks on the podium which have a dual role as a ticket booth and to provide access to the Club shop or the ground level parking.
- vi. The southern podium has a flexible play/sport space positioned centrally for Club, its Foundation and community use.
- vii. Some seating is provided around the edge of the podium to enable people to stay and relax within the space.

17.7. Worcester Avenue

- Worcester Avenue provides pedestrian access between Northumberland Park and Park Lane, the eastern entrances of the stadium and to the two adjacent schools.
- ii. Worcester Avenue also provides a vehicular route to the stadium and hotel parking, and provides a service road for the school.
- iii. Vehicle access onto Worcester Avenue is controlled by retractable bollards at the southern end, close to the junction with Park Lane, therefore traffic will be limited.
- iv. Although there is a dual use for the road, the traditional kerbs have been removed in favour of a flush carriageway; this is to ensure that trip hazards are removed for match days, and on non match days the space can be used as a spill out space by the adjacent schools.

- v. The area will be surfaced in resin bound gravel, with granite sets demarking the carriageway.
- vi. The residential area to the north of the road will be repaved with pre-cast concrete pavers.
- vii. An avenue of trees are to be planted along the length of the road, with clusters at the junction of Park Lane, adjacent to the hotel and at the end of the residential part of Worcester Avenue.
- viii. The existing breeze block wall providing the boundary to the schools is to be removed and replaced with a green wall.

17.8. Park Lane and the residential frontage:

- i. The Park Lane frontage to the residential units is proposed to be largely soft landscaped to provide a space that the residents can use.
- ii. Both private and semi-private space is provided to the front of the building, demarked by planted boundaries.
- iii. An avenue of trees will be introduced to soften the streetscape of Park Lane
- iv. Some cycle parking will be provided adjacent to the footpath.
- v. The footpath will be paved in pre-cast concrete pavers.

17.9. Pedestrian Routes:

- 17.9.1. The position of the stadium results in the removal of Paxton Way which currently provides a through-route from the High Road to Worcester Avenue which is a key route for school children accessing the schools. Whilst the loss of the street is not problematic, it is considered detrimental to the amenity of the residents of the local area to lose a direct and importantly, a relatively traffic free walking route.
- 17.9.2. As such, it is considered essential that the proposed podium around the stadium should remain at all necessary times, to ensure that the levels of permeability in and around the site is improved, and that a traffic free route to the schools on Worcester Avenue from the High Road is maintained.

17.10. <u>Assessment:</u>

- 17.10.1. It is considered by officers that the landscaping scheme is successful in responding to the differing demands of the areas of the site. The scheme provides a series of well defined spaces with defined uses, all of which will be executed in high quality materials with increased planting and trees. The requirements of match-day crowds and the non-match day public has also been well catered for; the landscape allows the unbridled movement of a match day crowd; whist providing interest, and new places for the public to go to on non-match day, and providing a flexible space for community use.
- 17.10.2. The scheme is also considered to respond well to the context of the site; the proposals will reflect the modern architecture of the new development, yet provide a new and appropriate setting for the retained heritage assets and the conservation area.
- 17.10.3. At present, whilst the form of the spaces has been defined and some soft landscaping and paving materials have been specified, design details relating to the High Road frontage, and street furniture has not yet been provided. To ensure that the public realm remains appropriate to its context and cohesive

- throughout the site, should the application be recommended for approval a conditions should be applied to ensure the applicant provides a fully detailed landscaping scheme to officers for approval.
- 17.10.4. Should this condition be applied, it is considered that the scheme will improve the streetscape and the environment of this section of north Tottenham and the conservation area.

18. ENVIRONMENTAL IMPACT ASSSESSMENT

- 18.1.The Town and Country Planning (Environmental Impact Assessment) (England and Wales) Regulations 1999 require (in accordance with EU Directives) that certain development be assessed by the local authority to whether it is likely to have significant environmental effects. If it is determined that there are likely to be significant environmental effects, the development must undergo environmental impact assessment ("EIA").
- 18.2. The EIA procedure requires the applicant to submit a detailed Environmental Statement (ES) with its planning application which describes all likely significant effects and sets out proposed mitigation measures. The ES must be consulted upon and its contents, together with any responses to consultation, must be taken into account by the Council before deciding to issue permission. Members must be satisfied that any permission which is issued relates only to the proposals whose environmental effects have been described, assessed and mitigated in the ES.
- 18.3. As a type of development which falls within a category to be considered for likely significant impacts (Schedule 2 Category 10(b) Urban Development Projects) the Spurs' proposals were considered and decided to be likely to have significant environmental effects.
- 18.4. An ES was submitted to support the planning application. The ES describes the effects of the proposed development on the existing and future environment. The ES is a well presented document with a wealth of supporting studies. The following provides a summary of the topics covered and any significant environmental effects identified. In addition to identifying significant effects the ES presents mitigation measures which are required in order to reduce the effects of the proposed development on environmental receptors. The implementation of this mitigation should be conditioned in order to ensure that the environment is protected through the demolition, construction and operation phases.
- 18.5. A summary of the Environmental Statement and the proposed mitigation measures is set out in Appendix 5. The most significant issue raised is in relation to the identification of some negative effects of the proposed development on surrounding properties as a result of a reduction of daylight and sunlight levels. The applicant has identified that there will be residual impact on neighbouring properties and these are identified in the Environmental Statement.
 - 18.5.1. Officers have checked the daylight sunlight studies and concur with its findings. In summary, there will be a moderate to major effect on sunlight to 31-41 Worcester Avenue and a moderate effect on daylight to Concord House on Park Lane and Kathleen Ferrier Court to the west on the High Road. In addition a number of the rooms in the proposed new housing development may not meet BRE standards but as this scheme is in outline these can be redesigned at the detailed stage. The ES sets out in detail the clubs

consideration of a number of options in relation to the placement of the stadium on the site. Officers have assessed these options and concluded that the current proposals are the optimum solution, which would have the least impact on local residents and the conservation area.

19. SUSTAINABILITY

- 19.1. The Planning application is submitted with an accompanying Sustainability Statement which sets out to demonstrate how the proposed design, construction and operation will meet the appropriate planning policies of Haringey Council and the Greater London Authority. The Sustainability Statement addresses mainly those issues related to environmental impact and the depletion of natural resources. Social and economic aspects of sustainable development are addressed in many parts of the application.
- 19.2. The proposals have been assessed against the relevant GLA and Council's policy and has been found to comply with them.
- 19.3.A summary of the sustainable measures are included within Appendix 6.

20. TRANSPORT

20.1. Introduction

- 20.1.1. The applicant Tottenham Hotspur Football Club (THFC) has proposed redeveloping the existing site and the sites located to the north of the existing stadium to the junction with Northumberland Park; the site is enclosed to the east by Worcester Avenue and to he the west by the A1010 High Road. This section of the High Road has a public transport accessibility level of 4 which is average and is part of the strategic road network (SRN). There are ten bus routes serving this area: routes 149, 279, 259, 341, 476, 123, 243, 318, W3 and 349 with bus stops on the High Road and on Northumberland Park. There are two national rail stations within reasonable walking distance of the site. White Hart Lane station is approximately 450m to the west and provides access to services on the Seven Sisters branch of the Lea Valley Line. Northumberland Park station is approximately 600m to the east and provides access to services on the Tottenham Hale branch of the Lea Valley line. The nearest underground station is Tottenham Hale on the Victoria Line, approximately 2.2 km from the stadium. Seven Sisters is 2.3km to the south. of the stadium. Although Tottenham Hale station is closer to the stadium than Seven Sisters station most spectators currently use Seven Sisters Station as it perceived to be closer and more accessible by foot and has direct bus services.
- 20.1.2. The applicant has proposed redeveloping the existing site to:
 - vi. A new 11,623sqm Foodstore and 401 parking spaces
 - vii. A replacement football stadium, comprising 56,250 seats with 319 parking spaces
 - viii. 2,134sqm of football club offices
 - ix. 200 residential units and 130 associated parking spaces
 - x. 150 bedroom hotel with 40 car parking spaces
 - xi. 3,610sqm football club shop

xii. 530sqm THFC Foundation offices

xiii. 570sqm THFC museum

xiv. 280sqm A1/A3

xv. 190sqm Ticket office

20.1.3. The development proposals have been the subject of a series of preapplication discussions between the applicant, Haringey Council, Mayer Brown (acting for LBH), Transport for London and MVA (Acting for TfL).

20.2. Policy Context

20.2.1. The transport impact of the development has been assessed in the context of the Council's policies in the UDP and SPG:

M2: Public Transport Network

The Council will require that developers consider the needs of public transport users in the design of new development and roads. The Council will also support the continued development of the London bus network and bus priority measures.

- **7.8** The provision of new bus services and enhancements to existing bus services can support higher density developments at locations well served by public transport as well as influencing on-site car park provision. Greater bus service reliability and speed can be achieved through bus priority measures, which can complement bus service provision.
- **7.9** The Council will encourage the increased provision of improved public transport facilities by ensuring that public transport facilities, including taxi facilities, provide safe, easy and inclusive access for all potential users, regardless of disability, age or gender. For example new retail developments should be designed with the bus stop close to the exit of the retail units. Furthermore, new rail and transport infrastructure facilities should include access for wheelchair.

M3: New Development Location and Accessibility

The Council will require that:

- a) Developments with high trip generating characteristics locate where public transport accessibility is high.
- b) Developments locate where the need for travel by car will be reduced and the use of public transport will be increased; and
- c) The location and building design encourages cycling and walking so that all potential users, regardless of disability, age or gender can use them safely and easily.
- **7.10** All development proposals will be assessed for their contribution to traffic generation and their impact on congestion and against the present and potential availability of public transport and its capacity to meet increased demand. Development proposals for new high density housing, office, and shopping, industrial, educational and recreational facilities will be guided to locations which have a high rating on the Public Transport Accessibility Index, as set out in Appendix 1. Access to new developments by a range of transport modes will also be considered to ensure that they can be reached by people without a car.

M4: Under this policy, it is stated that new development proposals should have a design layout that encourages walking and cycling to and from the site.

M5. Protection, Improvement and Creation of Pedestrian and Cycle Routes

The Council will support the protection, improvement and creation of pedestrian and cycle routes in the borough to encourage walking and cycling both as a means of transport and as a recreational activity. The Council will also encourage improved links between pedestrian and cycle routes and public transport facilities.

- **7.13** The Council will encourage walking and cycling in and around the borough and will improve, protect and create new walking and cycling routes and cycle parking facilities across the Borough. The provision of safe walking and cycling environments is critical to encouraging these forms of travel and Safety by Design principles Haringey Unitary Development Plan: July 2006 should be adopted in providing for pedestrians and cyclists.
- **7.14** Further guidance on providing for pedestrians and cyclists is set out in Safety by Design SPG5.

M8: Access Roads

The Council will only promote access roads to commercial and industrial premises if the premises are:

- a) Located advantageously in relation to main roads and railways to accommodate the generation of heavy freight.
- b) Provide facilities for the handling of freight to secure efficient distribution.
- c) Located to reduce the movement of vehicles on roads not suitable for them.
- d) Located to encourage the use of rail and water to carry freight traffic.
- e) Located and designed to minimise any adverse impact on the strategic road network.
- **7.18** The Council recognises the need for road access to commercial and industrial premises but wishes to minimise the environmental damage which goods vehicles, especially heavy goods vehicles, can cause. The Council will support and improve industrial and commercial access roads where it is deemed both necessary and appropriate. However, this will be combined with traffic management measures such as lorry bans and support for the London Night Time and Weekend Lorry Ban in order to minimise the impact of freight movements in residential areas...

M9: Car-Free Residential Developments

Proposals for new development without the provision of car parking will be permitted in locations where:

- a) There are alternative and accessible means of transport Available;
- b) Public accessibility is good; and
- c) A controlled parking zone exists or will be provided prior to occupation of the development.
- **7.19** Residential developments without car parking provision are only likely to be viable where there are alternative and accessible means of transport available, in particular a good level of public transport accessibility and where a Controlled Parking Zone (CPZ) is in existence or planned within the timescale for the proposed development. Appropriately located on-site disabled parking will be required for wheelchair accessible homes. In addition people with disabilities may also be eligible for a parking permit. Within existing or planned CPZ's residents of car-free developments will not be eligible for residential permits. Although residents of car-free housing are unlikely to walk a long distance from their home to access their parked car

on street without parking controls, the Council will seek, in the longer-term, extensions to existing controlled parking zones. Where public transport provision can be improved to increase the levels of public transport accessibility and facilitate car-free residential development the Council may seek to augment provision through a section 106 agreement.

7.20 The construction of new residential developments without car parking would support Council policies to reduce car dependency and the encouragement of other modes of transport. The Council will negotiate viable means to implement car-free developments where it is appropriate.

M10: Parking for Development

Development proposals will be assessed against the parking standards set out in Appendix 1. Proposals that do not meet these standards will not normally be permitted. Parking requirement will be assessed on an individual basis as part of the Transport Assessment in cases where this is deemed necessary according to Policy UD1.

7.21 As PPG 13 Transport notes [para 49], "The availability of car parking has a major influence on the means of transport people choose for their journeys". A limitation on the provision of private non-residential (PNR) parking for new development can help to restrain car use. Haringey Unitary Development Plan: July 2006 117 7.22 The Council will apply its parking standards to restrain car use, to reduce congestion, to improve road safety, to give priority to essential users and people with disabilities, to improve the environment, to improve local accessibility and to encourage sustainable regeneration.

21. NON MATCH DAY TRANSPORT ASSESSMENT

21.1. This section of the review will focus on the non-match day activities, these include: the supermarket of 11,623sqm; THFC offices of 2134sqm, 200 residential units; a 150 room hotel, a THFC Megastore of 3,610sqm; 570sqm THFC museum; 530sqm THFC office, 190sqm ticket office and 280sqm A1/A3 as part of the southern development.

21.2. Existing site and generated trips

21.2.1. The applicants existing condition report has categorised the existing site use from A1 (retail) to D2 (Religious building). Our observation of the existing highways network concludes that most of the junction along the High Road are close to capacity and experience extensive queuing from the junction of the A406/Fore Street in the London Borough of Enfield to the junction of the A10 Bruce Grove/ High Road N17.

21.3. Trip Analysis

21.3.1. The table below shows the existing and proposed vehicle trips that will be generated by the supermarket aspect of the proposed development. In addition to the trips estimated by the developer for 2016; the Council has requested a sensitivity test which seeks to provide a more robust analysis of the impact of the proposed supermarket on the highways and transport network in 2016 when the development has been fully completed.

Table of Vehicular Trips for the Northern Section of the development (supermarket).

	AM		PM		Saturday	
	IN	OUT	IN	OUT	IN	OUT
Existing	176	24	62	200	143	133
Estimated Trips for 2016	426	160	351	554	511	393
Sensitivity Test 2016	423	143	420	575	643	543

- 21.3.2. The existing and proposed trip were analysed in the following three sections:
 - 1. The North Area. The northern area includes trips from the supermarket only. The proposed THFC offices above the supermarket will use the stadium car park, hence the trips have been reviewed as part of the middle section (non-math day stadium trips), and all other activities above the supermarket (sky bar and corporate hospitality facilities) will be linked to the stadium operation and have been reviewed as part of the event day analysis. The north of the site will experience the largest increase in trip due to the proposed supermarket. The largest generation in trips will accrue in the Saturday peak, this period account for some 904 (in/out) vehicular trips in the peak hour, the second largest number of trips are by pedestrians followed by public transport trips. Access to the proposed supermarket will be from Northumberland Park. The applicant has proposed extensive improvement to this junction including widening of the carriageway to provide one additional northbound and southbound lane on the High Road. Our comments on the junction of High Road N17 with Northumberland Park can be seen below in the highway impact analysis below.
 - 2. The Middle Area. The middle area includes trips from the non-event day activities in the stadium THFC offices; Tottenham Hotspur Foundation (THF) office and Megastore which includes the ticket office. The largest increase in generated trips, accrues in the week day evening peak period with an increases of some 127 vehicular and 247 public transport trips. The main vehicular access to this development will be via Park Lane and Worcester Avenue.
 - 3. The South Area: The southern area includes trips from the 200 Residential units and 150 bed Hotel. The applicant suggests that there will be a reduction in the number of vehicular trips generated to the south of the site and an increase in the number of trip by public transport. The reduction in vehicular trips generated by the south of the site is a result of moving the stadium activities to the middle of the site. The applicant predicts that the number of public transport trips will increase by some 386 person trips on Saturday. The numbers of vehicular trips generated by the southern section of the development will reduce as a result of moving the stadium further north. The table below shows the change in vehicular and pedestrian trips.

Table of existing and proposed trips generates by the different areas of the three site areas:

		Existing			Proposed		
	Modes	Am	Pm	Sat	Am	Pm	Sat
	Vehicles	29	35	23	317	574	744
Northern Area	Pedestrian	3		6	180	718	539
	Public Transport	14	17	27	72	455	258
	Vehicles	143	153	12	219	280	99
Middle Area	Pedestrian	0		0	52	63	30
	Public Transport	0	51	0	191	298	63
	Vehicles	165	244	271	35	24	245
Southern Area	Pedestrian	55		83			
	Public Transport	108	338	177	78*	266*	604*

^{*} Pedestrian and public transport trips combined

21.4. Impact of the proposal on the local transportation and highways network

21.4.1. Impact on Pedestrians

- 21.4.1.1. As part of the application many areas and routes around the scheme would be improved, widened and renewed. However at the junction of the High Rd and Northumberland Park a wide pavement on the High rd is proposed to be narrowed (to a standard width) to provide road space for turning and on Northumberland Rd in front of the proposed supermarket the footway will be at a 4m standard width. Overall this is acceptable in design and access terms.
- 21.4.1.2. The proposed additional northbound and southbound lane on the High Road will result in a reduction in the footway width for pedestrians. Officers do not consider this proposal acceptable, as sections of the proposed new/realigned footways may be in private ownership. This may mean that if these sections of the footways were to be utilised by the owners the residual footway width would be below that recommended by the Council's adopted UDP. The developer will be required to resolve this issue.
- 21.4.1.3. The footways on the High Road south of the junction of White Hart Lane will largely be unchanged with the exception of the one new signalised pedestrian crossing and a new coach drop off area. The new pedestrian crossing will improve the east-west connectivity for pedestrians on non-match days.
- 21.4.1.4. The developer has proposed improving the junction on High Road and Park Lane and realigning the carriageway along Park Lane including creating a new vehicular access to the residential development, creating new inset parking bays and realigning the junction of Park Lane with Worcester Avenue. The existing footway width along Park Lane between the High Road and Worcester Avenue is some 3.68m. The proposed realignment and landscaping of Park Lane will reduce the residual

footways width to less than 2 metres with street furnishing and trees to navigate. Therefore, it is required that the applicant provides a revised design with residual footways width of no less than 3 metres on the north side of Park Lane between the High Road and Worcester Avenue. The developer has proposed realigning and landscaping Worcester Avenue. The Council is supportive of the preliminary design subject to detailed design, Stage 1& 2 safety audit and agreeing construction materials for finishes.

21.4.2. Impact on Cyclists

- 21.4.2.1. The applicants existing conditions report has highlighted that there is lack of cycle facilities in the area. In addition the stopping up of Paxton Road in order to facilitate the stadium development will result in the loss of an established local cycle route. The applicant proposes that by increasing the number of traffic lanes on Northumberland Park, creating inset-parking bays on Park Lane and by providing a secure sheltered cycle parking, the impact created by the proposal on the cycling network will be mitigated.
- 21.4.2.2. The proposal will remove an established cycle route and subject cyclists to much busier roads, with higher turning movements in and out of Northumberland Park and Park Lane. The latter forms part of key seminal cycling route from. The Council will therefore require the applicant to provide a financial contribution of towards improving the cycle infrastructure in the surrounding area by way of S.106 contribution.

21.4.3. Impact on Public Transport

- 21.4.3.1. The applicants transport assessment suggests that there will be an increase in the number of trips by public transport, with the Saturday peak period accounting for the largest increase in public transport trips with some 645 trips.
- 21.4.3.2. The applicant has proposed improving the pedestrian routes to nearby stations in particular across the High Road to White Hart Lane station and down the High Road to access Bruce Grove, Seven Sisters and Tottenham Hale stations including improved signage and station facilities. Officers require a S.106 contribution to secure these improvements.

21.4.4. Impact on Rail

21.4.4.1. Officers agree that the applicant's assessment of the number of trips allocated to rail is robust and consider that the non match day activities generated by the site would not have any effect on the rail network as there is sufficient capacity both in the peak and inter peak to deal with existing and proposed demand.

21.4.5. Impact on the Underground

21.4.5.1. The proposed development would not have any effect on the underground network on a non event day as there is sufficient capacity to deal with the trips generated by the proposed development. On event

days the LBH agrees with TfL that queue management at rail and tube stations are required and that an appropriate contribution to Tottenham Hale Station Interchange is required. This is set out in the S106 Heads of Terms section 27.

21.4.6. Impact on Buses

- 21.4.6.1. Junction of High Road, White Hart Lane and Northumberland Park.
 - 21.4.6.1.1. The applicant suggests that the improvement to the junction of the High Road with Northumberland Park will result in an improvement to bus journey times of the W3 bus route. The Council's analysis of the modelling suggest there would be a reduction in the journey times in the AM peak, from White Hart Lane, to Northumberland Park by -11.9 second and +32.9 increase in the journey times in the reverse direction (Northumberland Park to White Hart Lane) in the AM peak.
 - 21.4.6.1.2. The PM Peak will result in a reduction in the journey times travelling West from Northumberland Park to White Hart Lane by -19.7 seconds and an increase in the journey time by +23.2 seconds travelling East from White Hart Lane to Northumberland Park.
 - 21.4.6.1.3. The Saturday Peak Period will result in an increase in the journey times in travelling east and west by +46.8 and +32.3 seconds respectively.
 - 21.4.6.1.4. A summary for the journey times for through the junction can be seen below.

	Time (seconds)									
Direction	AM Base	AM with Dev	AM delay	PM Ba se	PM with Dev	PM delay	Sat Base	Sat with Dev	Sat delay	
Northumberland Park to White Hart Lane	133.5	166.4	+32.9	140 .6	120.9	-19.7	87.7	134.5	+46.8	
White Hart Lane to Northumberland Park.	147.1	135.2	-11.9	112 .0	135.2	+23.2	108.9	141.2	+32.3	

Table of Bus Journey Time and Delay - W3 Service

- 21.4.6.2. Junction of High Road, Lansdowne Road, Lordship Lane.
 - 21.4.6.2.1. The review of the bus journey times through this junction suggests that there will be a delay to buses routes 318, 341 and 476 of between +0.9 and +16.6 seconds the largest increasing in bus journey time will be in the PM from Lansdowne Road to Lordship Lane. This junction will have to be widened to allow 2 Westbound lanes. It is considered reconfiguration the junction combined with

the bus priority measures which are to be included as part of the S.278 agreement would reduce the bus journey times through this junction. A summary of the bus journey times can be seen in the table below.

	Time (secs)								
Direction	AM Base	AM with Dev	AM delay	PM Base	PM with Dev	PM delay	Sat Base	Sat with Dev	Sat delay
Lansdowne Road – Lordship Lane	49.9	51.3	+1.4	44.7	61.3	+16.6	68.4	69.5	+1.1
Lordship Lane - Lansdowne Road	38.3	39.2	+0.9	42.8	56.8	+14	57.2	64.2	+7

Table of Bus Journey Time and Delay – 318 Service (96 second cycle)

21.4.7. Impact on Parking

21.4.7.1. There are currently 486 car parking spaces spread over the existing site between Park Lane and Northumberland Park. The developer has proposed increasing the number of parking spaces to 894 off street parking spaces which includes: 401 parking spaces for the proposed supermarket; 319 parking spaces for the stadium, 130 parking spaces for the residential development, 40 spaces for the hotel and 4 parking spaces for the Megastore. The developer has proposed utilising a proportion of the stadium parking for the THFC office and conference on a non match day.

21.4.8. Review of Parking Space Allocation and Council Policies.

21.4.8.1. Of the proposed 401 parking spaces proposed for the supermarket, 18 are disabled parking spaces and 8 are for parents and children. The applicant has also proposed providing 18 cycle parking spaces. The Councils adopted UDP requires the transport assessment to identify the level of parking required. The developer has submitted a parking accumulation study using the developers proposed 2016 forecast flows and the Council requested sensitivity testing which adds an additional 32% of vehicular trips in the critical Saturday peak hour. Our analysis of the parking accumulation survey observed that, the developer has provided sufficient parking spaces to facilitate their estimated development traffic. However using the Council's sensitivity test (worst case scenario) there is a shortfall of between 6 and 69 parking spaces on Saturday between 14:00-16:00 hours, with 15:00-16:00 hours being the worst shortfall in parking with a shortage of 69 off street parking spaces. A non match day CPZ will be required to ensure that any shortage in parking does not result in customers of the supermarket parking on local roads. A map of the proposed area to be covered by the non match day CPZ can be seen in Section 21.5 below.

21.4.8.2. The applicant has not provided sufficient disabled parking space inline with the Council's 2006 adopted UDP, which required the applicant to provide a total of 23 disabled parking spaces. In addition, the vehicle accumulation survey assumed the car park was empty at the start of the analysis (no staff parking). Officers would therefore need a condition applied to the application to ensure that the car park would not be for the use of staff with the exception of disabled staff.

21.4.9. Residential Development

- 21.4.9.1. The residential aspect of the development has been submitted as an outline application as such details of the dwelling mix have not been agreed. Nevertheless we consider that the 130 proposed parking spaces is sufficient to facilitate the proposed 200 residential units, with the provision of a local CPZ and with residents of the proposed development prevented from having access to on street parking.
- 21.4.9.2. The developer will need to include details of car club parking space and cycle parking spaces as part of the planning application for the residential development.

21.4.10. Hotel

21.4.10.1. The hotel is an outline application and as such the developer has not submitted details on the cycle parking for the hotel. In relation to car parking provision the Council's standards are maximum parking standards and it is our view that with a local CPZ to restrict parking demand, the proposed level of off-street parking (40 parking spaces) is acceptable.

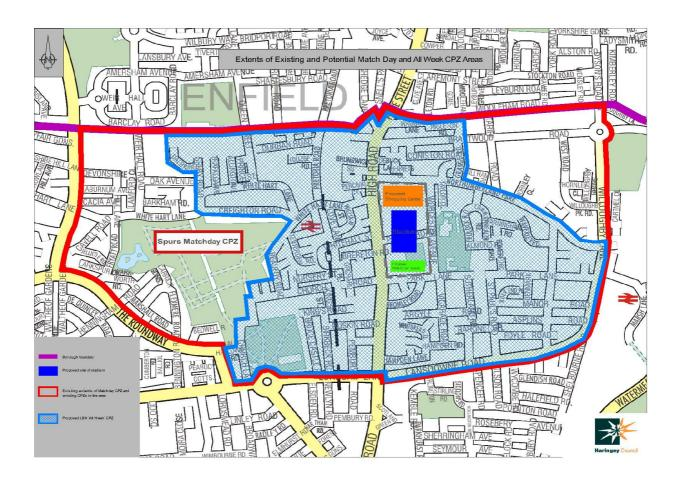
21.4.11. Tottenham offices and Tottenham Foundation

21.4.11.1 The applicant has proposed utilising the stadium parking for the THFC offices and THFC Foundation. In principal, this acceptable however, officers would have to restrict access to the number of spaces that can be utilised for non-match Day activity by a condition attached to the application. This is in order to ensure that staff and visitors are encouraged to use sustainable transport for their journeys to and from the stadium.

21.4.12. THFC Megastore

- 21.4.12.1. The applicant has proposed providing 4 off-street parking spaces for staff of the mega store; the parking spaces will be located in the stadium car park. We consider the level of parking proposed appropriate for the size of the development. In addition, with a local CPZ in place, most of the visitors to the mega store will travel by public transport or use the proposed Pay and Display parking on Park Lane.
- 21.4.12.2. Mitigation measures are required to ensure that the proposal is acceptable. These works, which are to be secured through conditions or the Section 106 agreement, are detailed within the appendices attached to the report.

21.5. Proposed area for non match day CPZ, subject to consultation.



21.6. Transport Modelling Report

- 21.6.1. The Council have accepted the traffic model validation from the applicant which is based on how well the models reflected recorded queue information taken from site. TfL/DTO guidelines are more stringent and would normally require a validation to be undertaken based on Capacity (Degree of Saturation) of capacity of each stop line. The model is for planning purposes only and the developer will need to undertake further modelling to TfL/DTO standards before the Borough can enter into a S.278 agreement.
- 21.6.2. In order to ensure that the Council obtains the most robust analysis of the network officers have asked the developer to model the network based on the average trip rates of 3 food stores which have higher proportion of car trip. Through out this analysis much higher trip rates are being used compare to those that have been proposed by the developer. The trip rates that were used in the sensitivity test assumes that the Saturday peak period will result in an additional 31% in/out movement from the supermarket compared to the trips proposed by the developer on a Saturday. Officers therefore conclude that the review of the proposed network model based on the sensitivity test is robust and represents a worst case scenario which is likely to occur in practice.

21.6.3. This section of the modelling report concentrates on the effect of the proposal using the sensitivity test (worst case scenario) to analyse the impact of the development proposal on the highway network at the junctions of: White Hart Lane/ High Road/Northumberland Park and Lansdowne Road, High Road/Lordship Lane/ Dowsett Road and Bruce Grove. The junction at Bruce Grove, Fore Street/ A406 and A10/ Great Cambridge Way were reviewed by TfL and their consultants Parson Brinkerhoff's in their role as the Highways Authority for the TLRN (Transport for London Road Network).

21.6.4. Technical analysis

- 21.6.4.1. Officers are happy that the traffic modelling is robust and has tested traffic congestion in a worst case situation.
- 21.6.4.2. In general junctions should operate at 90% capacity, however in many London locations including junctions in Haringey; junctions are often congested and are operating at more than 90% capacity.
- 21.6.4.3. On the matter of pedestrians and cycle time, it is generally accepted that if a pedestrian has to wait for more than 90 seconds for a green man, they may decide to "risk it" and walk on a red man. The applicant is proposing to increase the cycle times on a Saturday to 104 seconds at White Hart Lane/ High Road/ Northumberland Park junctions and 96 seconds Lansdowne Road/ High Road/ Lordship Lane junction. These junctions currently operate on a 104 second cycle in the PM peak.
- 21.6.4.4. Whilst it is not desirable to make pedestrians wait longer than 90 seconds, it is clear that the precedent has already been set in the existing evening peak at both Junctions. The pedestrian demand at the existing PM is similar to Saturday. It is also to be noted that whilst the 104 seconds cycle time is greater than the recommended cycle times of 90 seconds some location across London already have cycle times of 120 seconds in place, which have pedestrian stages. Therefore, whilst not desirable, it is not considered unacceptable. The table below gives a summary of existing and proposed cycle times.

White Hart Lane/ High Road/ Northumberland Park	АМ	PM	Sat	Notes
2010	96	104	96	As per operating on site in 2010
2016 Baseline	96	104	96	
2016 + Development traffic (Devt)	96	104	104	The only change from recorded on site cycle time is Sat + Devt

Lansdowne Road/ High Road/ Lordship Lane	АМ	PM	Sat	Notes
2010	96	104	80	As per operating on site in 2010
2016 Baseline	96	104	80	
2016 + Devt	96	104	96	The only change from recorded on site cycle time is Sat + devt

Table- Summary of Cycle Times Used for Modelling

21.6.5. White Hart Lane/Northumberland Park/Brantwood Road Junctions

- 21.6.5.1. The modelled increase in cycle time for this network is on the Saturday, where it has been increased from 96 seconds (2016 baseline) to 104 seconds (2016 with development).
- 21.6.5.2. In the morning peak period (96 second cycle, as existing), the development has little impact on reserve capacity, with the largest decrease at White Hart Lane where the junction's reserve capacity falls from 15.5% to 9.9%, which is still considered a satisfactory figure. In the morning peak, most links operate below 80% capacity, which is satisfactory. The only notable increase in queue length for the morning is High Road Northbound at White Hart Lane, with an increase from 10 to 15. This does not appear to be a problematic time for capacity and queues and the 96 second cycle is lower than the 104 presently run at this location in the PM time period, so there is scope to increase the capacity were the cycle to be increased.
- 21.6.5.3. In the evening peak period (104 second cycle, as existing), the development has a slight impact on reserve capacity, with reductions of about 5%. This is still an acceptable level of performance as capacity. The greatest impact is on capacity at the White Hart Lane junction, with the junction operating at a capacity of 86.1% (up from 80.3% in the baseline). In terms of queues, High Road Southbound and Northbound at White Hart Lane see the largest increases in queues from 5.6 and 12.3 to 14.2 and 16.5 respectively; however these queues can be adequately accommodated in the lanes provided.
- 21.6.5.4. The Saturday peak period has always resulted in the most concern as it appears to be the most congested time period considered. The modelling presented uses an increased cycle time (from 96 second baseline to 104 seconds in the sensitivity test. This cycle time is used already in the PM peak. Understandably, the development has the greatest impact at the Northumberland Park junction in this network, where the junction's overall reserve capacity falls from 45.4%to 1.1%, which includes the benefit from their additional lane on Northumberland Park. The 1.1% reserve capacity suggests all arms (High Road and Northumberland Park) will be running close to 90% Capacity. In terms of notable impacts on queues, there are 3 links which suffer an increase, being High Road northbound (at Brantwood Road) which increases from 5.3 to 14.2, High Road southbound (at Northumberland Park) which

goes from 8.1 to 16.8 and High Road southbound (at White Hart Lane) which increases from 1.8 to 11.5 vehicles.

- 21.6.6. Park Lane/Lordship Lane/Bruce Grove/Dowsett Road junctions
 - 21.6.6.1. The junction of Lansdowne Road with High Road has been modelled with westbound lanes on Lansdowne Road. Analysis of the video surveys identifies that while marked as a single lane, Lansdowne Road will operate as two on occasion. The modelling presented relies on this road having two lanes constantly available, which is not the case for all cycles of the signals.
 - 21.6.6.2. Given the findings of the modelling, it is essential that two lanes are provided in this location. This could potentially be done in a number of ways, with the most obvious widening the northern side of Lansdowne Road, although it may be possible to move the stop line back and undertake the work with lining. Given there is no presently acceptable solution presented on this matter, there must be an obligation for the applicant/developer to agree a scheme prior to any works happening on the development site.
 - 21.6.6.3. Referencing the previous table, the only modelled increase in cycle time for this network is on the Saturday, where it has been increased from 80 seconds (2016 baseline) to 96 seconds (2016 with development). This cycle time increase to 96 seconds is less than the existing 104 second cycle operating at this junction in 2010 for the evening peak.
 - 21.6.6.4. In the morning peak period (96 second cycle, as existing), the development's impact on overall junction capacity is greatest at the Park Lane/High Road junction most probably a result of the hotel/residential traffic generated by the site. At this location the reserve capacity falls from 51.9% to 24.8%, which is still acceptable. With reasonable reserve capacity values, it is understandable that there are no material impacts on any particular links capacity or queue. There is additional comfort that this modelling has been undertaken at a cycle time of 96 seconds, which leaves scope in terms of queues and capacity by potentially increasing the cycle time to 104 seconds, as presently happen during the PM peak.
 - 21.6.6.5. During the PM peak (run at 104 second cycle, as presently happens), the development starts to show a greater impact. The reserve capacity of the Park Lane junction falls from 71.3% to 17.2% and Dowsett Road from 62.6 to 36.7%. All reserve capacities are still above 0% which is the normal minimum to achieve. All reported capacity's are below 78.6%, which is acceptable. There are no material changes to queues resulting from the development with no queues exceeding 4 vehicles.
 - 21.6.6.6. In respect of the Saturday model, as presented this uses an increased cycle time (from an 80 second baseline to 96 in the sensitivity test) Notably, a longer cycle time (104 seconds) is used in the PM peak which puts the modest increase in cycle time modelled for a Saturday in context.
 - 21.6.6.7. The development has its greatest impact in terms of reserve capacity at Dowsett Road, where the reserve capacity drops from 40.9% to 6.3%.

- Lordship Lane & Bruce Grove junctions are likely to suffer congestion, although there remains a little theoretical capacity with maximum capacity of 93.5% on High Road Southbound.
- 21.6.6.8. The most notable increases in queues on a Saturday are at High Road northbound and southbound at Bruce Grove, which increase by 8 each way to 10 and 14 respectively, which are satisfactory. Following communications with the applicant, they have subsequently provided Capacity Tables for this network operating at 104 second cycle, which confirms that increasing the cycle time to 104 second would allow the junction to operate satisfactorily.
- 21.6.6.9. However the Northumberland Park/ High Road junction has a large intergreen associated with pedestrians crossing High Road Northbound some 17 seconds, which is unusually high and has a material impact on the junction's capacity. While a reasonable inter-green for the crossing proposed, it is noted that the proposed crossing is some 16.9m in length. According to the guidance an interim pedestrian refuge should be provided for crossings in excess of 15m. A revised highways layout and pedestrian crossing facility will have to be condition as part of the detail design required for approval of the revised model modelling by the Borough and DTO /TfL.

21.6.7. Modelling Summary and Conclusions

- 21.6.7.1. It is the officers view that based on the high level "sensitivity test" the applicant has undertaken, it has been adequately demonstrated that this development proposal can be accommodated on the transport and Highways Network, TfL and the consultant's analysis has concluded that the non-match day element of the proposal will not have any significant impact on the TLRN.
- 21.6.7.2. Although the applicant will be providing additional north and south bound lanes on the High Road and increase the cycle times from 96 second to 104 second. This development proposal will significantly reduce the various junctions' reserve capacities during the morning and evening peak periods and will utilise all the available capacity on the network on Saturday during the peak period, which will result in a slight increase in queues and congestion on the network.

22. REVIEW OF MATCH DAY TRANSPORT ASSESSMENT

22.1. This section will review the proposed 56,250 seat stadium for a match day and event days such as a concert. The following report is a summary of the review of the match day Transport comments submitted by the Borough's and TfL consultants, Mayer Brown and MVA respectively, and meetings with Transport for London, the Metropolitan Police Service and Senior Highways and Parking Enforcement Officers. Our comments are in line with the Council's adopted UDP and SSPG policies as outlined in section 19.3 of this report.

22.2. Modal Split

- 22.2.1. The table below shows a summary of the existing and proposed modal split targets; car use dominates travel to and from the stadium and accounts for between 41.4% week day and 43.2% weekend trips to and from the existing stadium. The developer's event day TA has assumed that the number of car trips will not increase beyond the existing modal share as a result of increasing the capacity of the stadium (nil detriment effect model)
- 22.2.2. In fact the developer event day TA has proposed reducing the number of trips by car on a match day from 14,901 person trips to 12,601 person's trips post match. The proposed reduction in person trip would result in some 958 less car trips from the stadium. Officers have reviewed the proposed estimated modal split targets and the resultant impact on the various travel modes in the subsequent sections. Officers have also considered the mitigation measures proposed by the applicant as part of the Stadium transport assessment including the Event Day Travel Plan.

Existing and Proposed modal split targets for Home and Away supporters

	Existing Arri	val	Proposed Arr	ival	Existing De	parture	Proposed Depa	rture
Mode	9/	6	People	%	People	%	People	%
Underground	4321	12.0%	12990	23.1%	6043	16.8%	20470	36.4%
Rail	12626	35.1%	20220	35.9%	10916	30.3%	15410	27.4%
Bus	4179	11.6%	7310	13.0%	2451	6.8%	3030	5.4%
Car	13054	36.3%	11000	19.6%	14901	41.4%	12601	22.4%
Cycle	59	0.2%	530	0.9%	58	0.2%	530	0.9%
Coach	366	1.0%	1790	3.2%	277	0.8%	1790	3.2%
Taxi	357	1.0%	810	1.4%	413	1.1%	810	1.4%
Walk all the way	728	2.0%	1600	2.8%	547	1.5%	1609	2.9%
Motorcycle + other	311	0.9%	0	0.0%	396	1.1%	0	0.0%
Total	36000	100.0%	56250	100.0%	36000	100.0%	56250	100.0%

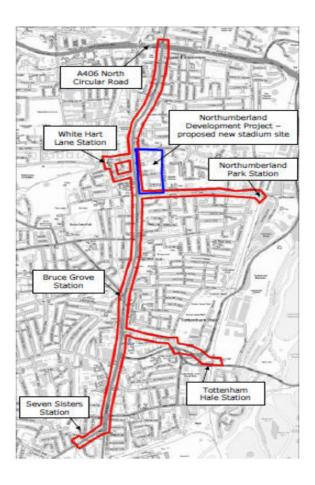
22.3. Arrival and Departure profile

- 22.3.1. At present 85% of spectators arrive and depart within 45 minutes of kick off and final whistle respectively, with some spectators leaving before the final whistle. This peak arrival and departure adds to the loading of the public transport system, resulting in longer queuing times at stations and traffic delays and congestion on the local highway network.
- 22.3.2. The developer has suggested that by providing better facilities at the stadium resulting from better design and post match entertainment, some 14,600-18,000 spectators (26%-32%) will arrive early and some 20,000 (36%) of

spectators will delay their departure for a minimum of 20 minutes. Insufficient evidence has been provided in the Transport Assessment to demonstrate that such large percentage attraction and retention can be achieved pre and post match for weekday games. However we support the applicant desire to alleviate the peak loading on the public transport system and would therefore request that these attraction and retention measures, as itemised in section 23.3 are conditioned as part of the Travel Plan; and target are agreed with the Council for monitoring as part of the THFC event day monitoring programme.

22.4. Walking

- 22.4.1. The Transport Assessment suggests that pre kick off 23% of home fans and 25% of away fans will walk to/from Seven Sisters and Tottenham Hale to the stadium. The total percentage equates to some 13,800 spectators walking within an estimated minimum distance of 2.2km of the site boundary.
- 22.4.2. The applicant has submitted a PERS (Pedestrian Environmental Review System) audit of the five main walking routes to and from the local transport interchanges. The issues highlighted by the PERS audit have been investigated by our engineers who have conducted site visit and preliminary designs to address most of the critical section. The section include in order of severity:
 - i. White Hart Lane
 - ii. Whitehall Street/Love Lane
 - iii. High Road Chestnut Road
 - iv. Park Lane
 - v. High Road South of the proposed stadium.
- 22.4.3. A map of the walking route can be seen below:



- 22.4.4. The PERS audit did not include routes to the coach parking on West Road, Tariff Road, Brantwood Road and Pretoria Road and section via Northumberland Park Blaydon walk and a section of Willoughby Park Road. The Council's engineers have reviewed these sections and have proposed a number of critical improvements in order to ensure that the section that the walking routes combined with an effective signage scheduled (Legible London) will be effective in complementing the proposed publicity in achieving the modal split target.
- 22.4.5. There are concerns regarding pedestrian/vehicular movements along Worcester Avenue. This area is largely traffic free as Park Lane and Worcester Avenue would be stopped up as part of the development. The proposal will increase the number of vehicles accessing Worcester Avenue creating potential pedestrian/vehicular conflict. Officers also have concerns regarding the broadcasting vehicles which will be parked in Worcester Avenue as they include HGVs. As such, it should be conditioned that the developer is to submit a management plan for Worcester Avenue for Event and non-event days indicating the proposed parking layout for the broadcasting vehicles on a event day, including what management will be put in place to ensure that pedestrian in particular school children accessing Worcester Avenue will be safe guarded and to ensure that access to the current users will not be affected by the proposed development.
- 22.4.6. In addition to the above safe guards, it is required that comprehensive CCTV coverage throughout the public domain is provided to facilitate the policing of match days and other large public events. The coverage should extend to the principal transport hubs (White Hart Lane Station, Northumberland Park

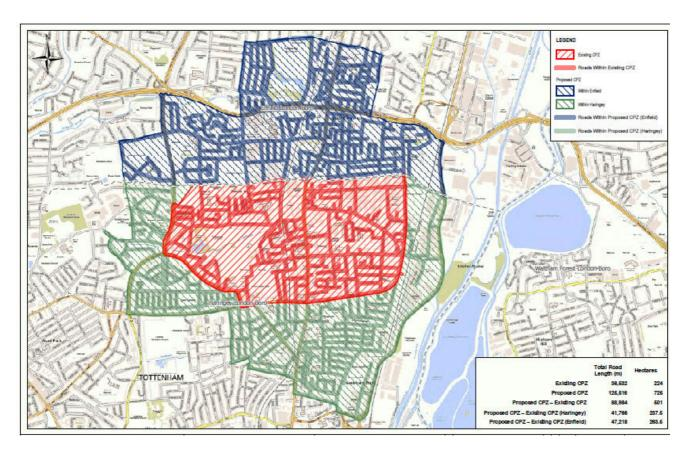
Station, Tottenham Hale Station, Seven Sisters Station) and Coach parking areas.

22.5. Cycling

- 22.5.1. The applicant modal split target suggests that some 530 people will arrive by bicycle. However the TA has not proposed any substantial improvements to the existing cycle infrastructure or indicated where the 530 cycle parking spaces will be provided. The applicants existing condition report highlighted a lack of cycle facilities in the area. By not providing adequate cycle parking and supporting infrastructure we do not consider the cycle modal split target can be achieved. Discussions with Islington and their experience in trying to achieve their cycling modal split target has highlighted inadequate cycle parking as a contributory factor for not achieving Arsenal's cycling modal split target for their stadium.
- 22.5.2. The TA suggests that 5% (2672) of spectators live within 5km of the stadium. However the event day travel plan does not include sufficient measures to achieve the indicated increase in cycling. Officers therefore recommend that the applicant produces a Cycling Action Plan as part of the travel plan, which seek to promote cycling to and from the stadium. The Council will also require a financial contribution to upgrade the cycle infrastructure along the High Road as part of the Mayor's Cycle Superhighway Route 1 and Haringey Greenways Link 03 which runs via Park Lane which provides East/West cycle connectivity to the stadium. In addition the Developer is required to actively promote and prioritise tickets to local residents to try encouraging and increasing in the number spectators cycling to the stadium as part of the Cycling Action Plan.

22.6. Match Day Car usage

- 22.6.1. The existing conditions report suggests that current car use is between 37.8%-43.9% of spectators arrive in the local area by car. The applicant suggest that be restricting the ease of access to the stadium incorporated with measures in their Travel Plan the proposed modal split target for cars can be achieved. The key driver to achieve the proposed modal shift is behavioural change as a result of increasing the current match-day CPZ from 221 hectares to around 716 hectares. A map of the proposed CPZ and seen below.
- 22.6.2. The applicant has compared the proposed extension with the Emirates CPZ extension, which resulted in a reduction in arrival by car in the local area from 31% to 12%. The applicant proposes to complement the proposed CPZ by implementing a Match Day Travel Plan.



Proposed match day CPZ subject to consultation

- 22.6.3. On receiving technical guidance from our consultant Mayer Brown and TfL's consultant MVA we have reached the following conclusions on the CPZ strategy:
 - 22.6.3.1. Whilst officers are not convinced that the proposed CPZ will result in large reduction in the total number of spectators travelling by car as part or their entire journey, we are in agreement with the applicant's assumption that there will not be an increase in the number of cars entering the local area (as determined by of the proposed CPZ) as a result of increasing the stadium capacity. The CPZ will restrict the availability of on street parking close to the stadium and disperse any onstreet parking in a larger area; this will result in less congestion within the local area. Expanding the CPZ beyond the A406 will help to allow the free flow of buses and pedestrians along the High Road.
 - 22.6.3.2. Officers accept that this stadium will have 22-23% of spectators arriving by car. Officers have agreed in principal that the CPZ will assist in achieving the modal split target and have highlighted additional areas to the west outside the proposed CPZ which may need to be included in the proposed event day CPZ if they experience displaced parking due to the implementation of the proposed event-day CPZ.

22.7. National Rail

- 22.7.1. The review of the proposed modal shift for spectator using rail has identified, that the Event Day Transport Assessment proposed reducing the percentage modal split by rail on departure by 3% (1688 spectators). Officers believe that a higher percentage of spectators will use rail on departure from the stadium (White Hart Lane and Northumberland Park Stations) and interchange at Seven Sisters and Tottenham Hale rather than walking to these stations and having to queue. The queues at White Hart Lane stations and Northumberland Park Station will be larger than that forecasted by the TA and will require management and monitoring. In addition there are concerns regarding the operation of 12 car services at Northumberland Park station, and will need assurance from Network Rail/rail operator that selective door opening will enable 12 car services to stop at Northumberland Park.
- 22.7.2. In relation to the Access and Egress from stations, the applicant has proposed closing the level crossing at Northumberland Park station post match. This will have implications on the clearing of the south bound platform. The footbridge to access the southbound platform is narrow and will reduce the rate of movement from the southbound platform. The footbridge will need upgrading. The applicant will need to provide a crowd management plan to support the forecasted increase in passenger expected at Northumberland Park Station. This will need to be supplemented by an improved queuing area outside the Station.
- 22.7.3. The station access and egress for White Hart Lane has been reviewed by our consultants Mayer Brown, whose comments are as follows "The waiting area outside of the station has not been formalised and there is considerable street furniture, such as cycle parking stand, guard railing etc, outside of the White Hart Lane entrance, which may prohibit easy access. It is also noted that the footways along White Hart Lane to the station are in poor condition and pedestrian improvements should be considered". The review of the match day timetable and the demand forecasted by the applicant, indicates that the continuous operation of 8 car service or better (12 car service) is needed to achieve sufficient on-train capacity to deal with capacity post match. An obligation has been set out to ensure THFC work with Network rail to ensure on going appropriate rail provision.

22.7.4. Seven Sisters station Rail and Underground

22.7.4.1. The existing conditions report has highlighted that Seven Sisters Station is often closed due to overcrowding. However the applicants suggest that there is sufficient capacity to cope with the proposed demand. Officers have concerns regarding the additional demand at his station resulting from spectators travelling from White Hart Lane interchange at Seven Sisters Station. These passengers will get priority access to the Victoria Line platform over those spectators/passengers that are queuing at surface access. This will result in longer queues outside the station, which may affect traffic and cause further traffic delays at the junction of West Green Road with the High Road. An obligation has been agreed for THFC to ameliorate the situation.

22.7.5. Tottenham Hale Rail and Underground

- 22.7.5.1. At present there is spare capacity at Tottenham Hale Station post matches. This station is under utilised as spectators are unaware that it is closer to the stadium than Seven Sisters station. However there are no direct bus routes from the stadium to Tottenham Hale station. The applicant has proposed a walking route from the stadium via the High Road Chestnut Road, Park View Road and Hale Road. The applicant has completed a PERS audit of the proposed walking route; the recommendations have been developed to enhance the route. TfL has highlighted that the station concourse will have to be improved to facilitate any substantial increase in numbers of passengers at Tottenham Hale Station. Whilst officers are supportive of increasing the use of this station we have concerns that if the journey to the station is not made as convenient and attractive as possible, the station will remain under utilised.
- 22.7.5.2. In addition to the comments above, is Transportation's view that there is an over reliance on one line (Victoria Line) and that no contingency measures have been proposed to mitigate the over loading of the Victoria line. As such, it is required that the applicant improves mitigation measures by providing a shuttle bus or enhancement of the routes (W3, 279) to Wood Green/ Manor House to utilise the Piccadilly Line.

22.8. Station/Interchange Waiting Times

22.8.1. On reviewing the queuing time proposed by the developer for the interchanges, it is viewed that these waiting times are very conservative and we would estimate total the duration of queues to last up to: 75 minutes at White Hart Lane station, 60 minutes at Northumberland Park station, 70 minutes at Seven Sisters Station and 45 minutes Tottenham Hale. Officers estimate that a spectator will not wait more than 10-20 minutes to get onto a train at any of the interchanges. In addition the queuing times forecasted by the developer for the rail stations will be longer as the calculations are based on no delay to rail services operating on a match day. The table below shows the applicants estimated additional numbers of spectator that will get to each interchange.

Table of current and estimated future demand forecast

	Current	Future	Change
Station	Demand	Demand	Demand
White Hart Lane	6000	12500	6500
Northumberland Park	4500	7000	2500
Seven Sisters	5500	8500	3000
Tottenham Hale	500	6500	6000
Totals	16500	34500	18000

22.8.2. The waiting time at the various interchange will be dependent on the success of the developers proposed retention measure and the provision of shuttle bus service to load the Piccadilly Line.

22.9. Buses

- 22.9.1. Additional bus services will be required in order to achieve the modal split target. The majority of fans use buses from Seven Sisters northbound to the Stadium; the post-match situation is some what different with only 4% of home spectators use buses post-match. This is mainly due to the closure of the High road post match for 40 to 50 minutes. This percentage may increase as a result of the proposed bus diversion route which will bring the buses back onto the High Road after 20 minutes post match.
- 22.9.2. The event day Transport assessment has proposed an alternative match day bus diversion route, via Northumberland Park, Shelbourne Road and Lansdowne Road which would result in the buses running closer to the High Road; spectators could access buses north and south of the proposed development when the High Road is close for 20 minutes post match. The bus diversion route proposed by the applicant will need some additional bus priority measures along Northumberland Park Road and Lansdowne Road and management by stewards along Willoughby Lane and Shelbourne Road in order to provide an effective service. Extra Shuttle Bus Services have been agreed with THFC.

22.10. Coaches

- 22.10.1. The Council support the applicant's proposal to increase the number of spectators travelling by coach, however the applicant will be required to submit a Coach Strategy to outline how this increase to 2.5% for home supporters will be achieved. It is therefore recommended that this percentage modal shift is included as a travel plan target and the applicant provide a commitment as part of the S.106 agreement to fund coach service if required to ensure that the modal split target is met.
- 22.10.2. The existing coach parking is located to the north east of the stadium on West Road; the Transport Assessment has proposed providing coach parking on West Road, Brantwood Road, Tariff Road and Pretoria Road. A site visit observed that Pretoria Road is very narrow and any proposed coach parking will have to be supplemented with a traffic management scheme to facilitate two-way traffic flow. Officers have concluded that the section of Pretoria Road

proposed for coach parking requires repaving as well as street lighting, as well as improved street lighting at all four proposed coach parking locations. On a site visit to West Road it was observed that spectators use residential estates as a cut-through to access the stadium; therefore this location will need to be included in the area management plan.

22.10.3. The Area management plan and the coach strategy should include coach routing pre and post matches, via Watermead Way and Leeside Road to ease congestion on the High Road and Northumberland Park. Coach Parking for Pretoria Road should be routed via the A10, White Hart Lane.

22.11. Stadium Parking

- 22.11.1. It is considered that the level of parking proposed (319 car parking spaces) is appropriate for a stadium of this size. Officers have concerns regarding the operation of the car park on event days as there is a potential for vehicular conflict between OBVs (outside broadcast vehicles), stadium parking and pedestrians. Therefore the applicants should be required to provide additional safeguards on a match day to ensure that vehicular/pedestrian conflict is minimised.
- 22.11.2. The applicant has proposed providing a Team coaches and VIP drop off in front of the stadium. Officers have concerns regarding the proposed use of the coach drop off by any other vehicle with the exception of team coaches, as continuous use of the drop off area will create a tail back on the High Road for both Northbound and Southbound carriageways as a result of vehicles waiting to enter and will create conflict between vehicle crossing and pedestrians using the footway. It is therefore required that it is conditioned that the arrival and departure point on the High Road is for team coaches only.

22.12. Traffic Management

- 22.12.1. It is essential to maintain a safe environment around the stadium for fans attending the stadium, especially so, post match when streets experience the most congestion. Officers will therefore require the developer to use reasonable endeavours to secure and pay for the closure and management of the following road closures and the management of the proposed diversions resulting from the closures of the High Road. It is also required that the developer agrees to the following conditions in order to safe guard fans/ pedestrians and assist in achieving the modal split targets.
- 22.12.2. Mitigation measures are required to ensure that the proposal is acceptable. These works, which are to be secured through conditions or the Section 106 agreement, are detailed within the appendices attached to the report.

22.13. Accident Assessment

22.13.1. Transport Assessment accident analysis covered a significant area from the junction of Sevens Road junction in the south to Tottenham High Road borough boundary with Enfield in the north; Great Cambridge Road / The Roundway to the West and Meridian Way in the east. During the 3 year period, there were 560 accidents recorded in the area. It was found that the

accidents occurred across the whole of the assessment area with a concentration at the following junctions:

- i. High Road / North Circular;
- ii. Grove Street / High Road / Claremont Street;
- iii. Glover Drive / Meridian Way;
- iv. White Hart Lane / Great Cambridge Road;
- v. Great Cambridge Road / The Roundway;
- vi. Bruce Grove / High Road;
- vii. Phillip Lane / High Road / Monument Way;
- viii. High Road / Broad Lane; and
- ix. Seven Sisters Road / High Road.
- 22.13.2. Despite the high number of recorded accidents in the study area, the majority of the accidents recorded were classed as "slight", 88% are slight, 11% are serious and only 1% are fatal. The majority of the accident happened some distance away to the south of the site between Seven Sisters Road and Bruce Grove/High Road on the TLRN, this section of road also accounts for the majority of the fatal accidents.
- 22.13.3. The developer has proposed a number of junction improvement works as part of the development we will require the developer to ensure that the safe movement of pedestrians, cyclists and vehicles are considered at all time in the development of the designs. As such, it is required that the following condition is applied to any planning permission:
 - i. The developer to complete Stage 1 and 2 Safety Audit with an independent safety auditor approved by the Council. This is essential in order to ensure that proposed improvement to enable the development will not have any adverse impact on accident incidents in the area.

22.14. Concerts

- 22.14.1. Officers have assessed the proposed concert scenario and agree with the applicants TA that a concert would generate fewer trips by car; however this will result in a greater demand for public transport services. We can only support the use of the stadium for non-football events (concerts) to a maximum capacity of 45,000 spectators. It is required that additional non-football events measures are devised in the form of a management plan to ensure that there is suffice bus service (local and shuttle bus) to accommodate in increase demand for public transport.
- 22.14.2. Mitigation measures are required to ensure that the proposal is acceptable. These works, which are to be secured through conditions or the Section 106 agreement, are detailed within the appendices attached to the report.

22.15. Travel Planning: Local Area Management Plan

22.15.1. The applicant has produced a detailed Event Day Travel Plan and outlined Local Area Management Plan. The two plans are essential in tying the whole event day transport strategy together and will be a key factor in achieve the modal split targets. In addition the applicant has submitted travel plans for the other aspect of the development; will require all Travel Plans to be secured as

part of the S.106. Agreement these include the: THFC event day travel plan, THFC non-event day travel plan, Foodstore work place travel plan; Residential Travel Plan; Hotel Workplace travel plan and Constriction workplace travel plan.

22.15.2. Appropriate S.106 obligations are set out in Section 27.

22.16. <u>Cumulative Impact Assessment</u>

- 22.16.1. Officers have accepted that, based on a nil detriment car mode share target for an event day, the non match day assessment will examine the worst case cumulative assessment on the highways network. It is considered that there will be a reduction in the numbers of trips generated by supermarket on a match day. There is the possibility that these trips may be transferred to another period of the day, which will result in a higher proportion of trips before or after the match. The potential impact of these trips on the Highways network was examined using the sensitivity test which analysis the impacts of an additional 30% of trips on the network in the Saturday peak. Officers therefore believe that the cumulative effect of the non match day impact combined with the match day impact would not result in adverse impact greater than that of the non match day impact on the highways network.
- 22.16.2. However there are concerns that spectators may chose to park in the supermarket car which would undermine the CPZ strategy. It is I therefore required that the applicant submits for approval a parking management plan for the supermarket on event days. This will need to be approved by the local planning authority before the supermarket is opened for business.

22.17. <u>Highways Impact/ Highway Designs</u>

- 22.17.1. Officers have reviewed the Highways and access design and road safety audit and have Stage 1 Road safety Audit our comments can be seen below. Whilst we the applicant has provided detailed design for Phase 1 of the development, Phase 2 and 3 designs are less detailed and will have to be developed further before the Council can enter into a S.278 agreement.
- 22.17.2. The Council has estimate that the cost to complete the Phase 1 at £1,361,338 (one million three hundred and sixty one thousand pounds) as per the applicants drawings.
- 22.17.3. In relation to Phase 2 and 3 drawing which includes the stadium, Megastore and residential development the developer has submitted a number of drawings. These have been reviewed by officers and the followings issues have been identified: the drawings do not include any visibility zones, the developer will need to provide viability view for identified junctions and the barrier to the stadium car park will only permit 3 cars to queue before blocking back onto the public highways, therefore the proposed barriers will need to be manned at all time.
- 22.17.4. The review of the proposed highways boundary realignment has identified that the developer will need to dedicate sever sections Section 72 agreement under the Highways Act 1980 to create the footway in front of the proposed Team coach drop off area and on the entry/exit to the Megastore and Hotel from Worcester Avenue.

22.17.5. The Council has estimate that the cost to complete the Phase 2 and at £2,996,597 (two million nine hundred and ninety six thousand pounds) as per the applicants drawings.

22.18. <u>Delivery, Servicing and Construction Traffic.</u>

- 22.18.1. The developer has proposed creating 6 new vehicular accesses, and retaining an existing vehicular access to service the proposed development. Two new vehicular access will be located of Northumberland Park; one existing access on the High Road which will used as an egress from the proposed supermarket, 1 new vehicular access on the High Road to be for Team coaches, 1 new access of Park Lane to residential car park and 2 new access of Worcester Avenue 1 for the Hotel and Megastore and a second for the stadium car park.
- 22.18.2. The supermarket and stadium will share a service access located on Northumberland Park; this access will use for supermarket and stadium deliveries and refuse collection. This access will be use by Rigid Vehicles 10 metres long and Articulated Vehicles 16.5 metres long. The developer has provide swept paths analysis in drawing BHC-1071 of an articulated vehicle accessing and leaving the site in forward gear, however we have concern regarding the vehicle existing the site access as the swept part analysis showed, articulated turning right left out of the service access crossing the centre line. It is therefore required that the developer provides further swept path analysis to demonstrate that large delivery vehicles can exit the site safely without causing delays to eastbound traffic along Northumberland Park.
- 22.18.3. The service access is expected to get some 10-14 deliveries for the supermarket per day. The deliveries to the stadium will vary depending on the events taking, the applicant suggest that on a non event day the stadium will get 10 deliveries on an event. On the days leading up to an event, 2 days before the event the stadium deliveries will increase to 40 vehicles and 1 day before the event the deliveries will increase to 100 vehicles.
- 22.18.4. Officers will require a detailed service and delivery plan.
- 22.18.5. It will also be required that all deliveries, as part of the service and delivery plan, take place outside the morning and evening peak hours.
- 22.18.6. For the servicing of the Megastore, there will be a new vehicular access on Worcester Avenue to service the store and Hotel in which vehicles will be routed via Park Lane. Officers require that the developer is to provide drawing to demonstrate that articulated vehicles and enter and leave in a forward gear.
- 22.18.7. The application for the Hotel and residential aspect of development are within an outlined application, hence details on the location of the bin storage in relation to the Highways has not been provided. However it should be noted that the maximum carrying distance for dustbins and sack, and the maximum pushing distance for wheeled bins must not exceed 25 metres.

23. HIGHWAYS MITIGATION MEASURES

23.1. There are a number of mitigation measures that should be secured via Section 106 Town and Country Planning Act 1990 and Sections 72 and 278 Highways Act 1980. These are set out below.

23.2. Modal Split Targets

- 23.2.1. In the event that the developer cannot achieve the modal split target of 20-23% by car, within 1 year of the stadium achieving 56,250 capacities the developer will use best endeavours to implement further measures to achieve the modal split targets. These should include the following measures:
 - a. Review and improve the communication strategy with fans (further measures to be identified by the event day monitoring plan)
 - b. Provide additional funding to increase the event day CPZ from the proposed the proposed 716 hectare (additional area to be agreed with the Council)
 - c. Enhance the bus service to and from the site (shuttle bus/ TfL bus service)
 - d. Improve attraction and retention measures (additional measures to be agreed with the Council).

23.3. Retention and attraction Measures for Achieving Modal Split

23.3.1. The following mitigation measures should be included in the Section 106 agreement in relation to attraction and retention measures in order to ensure that the attraction and retention target are achieved.

Attraction measures:

- a. Pre-Match build up programme including, player match previews, the manager pre-match press conference and fixture preview.
- b. An increased retail offer for food and drinks purchase before matches
- c. Retail happy hour offers which offers discounts during the hours before games.
- d. Show other matches before games in stadium or associated facilities (club pub)
- e. Provide pre-match live entertainment for selected games.

Post match retention measures:

- a. Live Studio premier league round-up
- b. Videotron Post match highlights
- c. TV live press conference
- d. Tunnel Bases Interviews
- e. Hospitality packages structures to encourage staying in the lounge post match, including complementary refreshments, player appearances, post match presentation.
- f. Loyalty points awarded for staying half hour after the final whistle (enhanced
- g. ticket priority)
- h. E-purchase on stadium access card with club cash which can be spent post matches or at forthcoming games.
- General admission packages that include free drinks post-match happy hour
- j. Catering kiosks and bars to stay open for a minimum of 1 hours post matches.

- k. Post match entertainment kids/family zone,
- I. Real-time travel information- CCTV footage of station and people queuing (CCTV feed to be delayed by 20 minutes)
- m. Post matches entertainment "Comedy Zones".
- 23.3.2. In order to ensure that adequate attraction and retention measures are provided for each match, the developer must provide attraction and retention attraction programme for each game which should include all or a combination of the above activity. The programme should be submitted to the Council at least 4 weeks before each game for approval.

23.4. Walking

- 23.4.1. In order for the applicant to achieve the proposed modal split targets for spectators walking to and from the stadium the follow conditions must be attached to the planning permission:
 - a. The developer provides funding for the following walking routes:
 - i. 1.Stadium to Seven Sisters
 - ii. Stadium to Tottenham Hale
 - iii. Stadium to Northumberland Park
 - iv. Stadium to White Hart Lane Station
 - v. Stadium to Borough Boundary with Enfield
 - b. Provide funding for the implementation of comprehensive signage to walking routes:
 - c. Provide stewarding and management of all the 5 main walking routes (numbers to be agreed as part of the area management plan).
 - d. The Developer submits a management plan for Worcester Avenue for event and non-event days indicating the proposed parking layout for the broadcasting vehicles on an event day in order to safeguard pedestrians.

23.5.<u>CCTV</u>

- 23.5.1. The Developer provides compressive CCTV coverage of the main walking routes to the transport interchanges (locations to be agreed with the police, TfL and Haringey).
- 23.5.2. The applicant to fund the provision of CCTV cameras as part of the Local Area Management Plan

23.6. Cycling

- 23.6.1. The Council requires the following mitigation measures as part of the S.106 agreement in order to ensure the development achieves the proposed modal split target for cycling:
 - a. The developer provides submits a cycle action plan including a cycle parking strategy, to be submitted to the Council for approval before construction of the stadium commences.

- b. The developer contributes towards the Mayors Superhighway Route 1.
- c. The developer provides funding towards improving Haringey local cycling routes.
- d. The developer uses reasonable endeavours to achieve the modal split targets by actively promoting and prioritising tickets to local residents

23.7. Match day CPZ

- 23.7.1. Officers would recommend that the proposal be acceptable subject to a Match Day CPZ and would require the following S106 provisions:
 - a. The applicant should agree to pay for the implementation of the proposed event-day CPZ including the issuing of the <u>first year</u> of residents match day parking permits.
 - b. The Applicant agrees to fund the expansion of the CPZ to address displaced parking and to achieve the modal split target.
 - c. The applicant agrees to monitor the proposed event-day CPZ and areas outside the event-day CPZ. A monitoring programme to be agreed Local Planning authority before construction commences.
 - d. The applicant agrees to pay for the cost of management of the proposed CPZ above, if generated revenue is insufficient to cover the cost of enforcing the CPZ (to be monitored annually).
 - e. The CPZ must be completely implemented at least 3 months before the second phase of the stadium is developed (capacity above existing 36,300).

23.8. Event Day Rail Strategy

- 23.8.1. The Council and TfL require the following mitigation as part of the planning permission in order to achieve the modal split proposed by rail an to supplement the Event Day rail strategy:
 - The applicant agrees to use best endeavours to secure and maintain a minimum of 8 car service with the current and future train operating company.
 - b. S.106 obligation to fund the design and implementation of enhance waiting areas as White Hart Lane and Northumberland Park Station and the refurbishment the northern footbridge at Northumberland Park.
 - c. S.106 obligation to funding or provide staff to manage crowds during the operation of White Hart Lane and Northumberland Park on an event day.
 - d. S.106 obligation to funding platform sensors at Northumberland Park to secure selective door opening to happen in order to achieve the modal split target.

23.9. The Underground

- 23.9.1. TfL require the following mitigation measures as part to the planning permission in order to support the proposed transport strategy for Seven Sisters Station namely:
 - a. Improve the waiting areas outside Seven Sisters Station.
 - b. stewarding to manage queues at Seven Sisters and the Junction of Seven Sisters Station with the High Road.
 - c. Improve the walking conditions to Seven Sisters Station as per the PERS audit identified above.
 - d. A S.106 obligation for the developer to uses best endeavours to assists TfL with the development of an operations plan for Seven Sisters to maximise the operation of the station.
 - e. Travel Communication strategy

23.10. Tottenham Hale Station

- 23.10.1.TfL have requested that the applicant provide the following mitigation measures in order to support the strategy for Tottenham Hale station:
 - a. Improve the walking routes to the station and promote
 - b. Shuttle bus to increase use of the station
 - c. Improvements to the future rebuilding of the Interchange as its use grows

23.11. <u>Bus Service Enhancements</u>

- 23.11.1. The Council and TfL require the developer to agree to provide the following mitigation measures in order to support the proposed bus strategy:
 - a. Enhance bus routes to Seven Sisters post match
 - b. bus priority measures along Northumberland Park and Lansdowne Road
 - c. bus stop accessibility measures along the High Road Northumberland Park and Lansdowne Road
 - d. stewarding and management of Willoughby Lane and Shelbourne Road.
 - e. stewarding and additional information including signage on bus diversion stops when the High Road is closed.
 - f. improved bus stop waiting area for Northbound and Southbound bus service north of Northumberland Park and South of Lansdowne Road
 - g. bus diversion route and bus use as part of the Event day monitoring Plan.

23.12. Coach Strategy

- 23.12.1. The Council and TfL require the following mitigation by the developer in order to support the proposed coach strategy:
 - a. provide a coach strategy to achieve the modal split target including an agreement to fund coach service and if required to achieve the modal split target is met.
 - improve the walking route to coach parking as per the PERS recommendations and highways engineers site visits cost included in the walking section.
 - c. management the Coach parking area and routes to the coach parking by stewards.

23.13. Stadium Parking

- 23.13.1. The Council require that the following mitigation measures and conditions to be applied to the use of the Stadium Parking:
 - a. The Team coaches drop off area is only used by Team coaches,
 - b. all enter and exist of the drop and arrival area is supervised by trained stewards
 - c. vehicle management plan is implemented for the use of the car park and any vehicles to park on Worcester Avenue.
 - d. All stadium parking is allocated before arrival into the local area, and car arrives at least 1 hour before start time of the event.
 - e. That egress should be prevented until a minimum of 35 minutes after an event.
 - f. The 319 spaces under the stadium must only be used on the day of a 'major event' which is any event where the attendance is planned to be in excess of 10,000.
 - g. Usage at all other times must be limited to a maximum of 80 spaces, no including blue badge holders.

23.14. <u>Traffic Management</u>

- 23.14.1. It is essential to maintain a safe environment around the stadium for fans attending the stadium, especially so, post match when streets experience the most congestion.
- 23.14.2. Officers therefore require the developer to use best endeavours to secure and pay for the closure and management of the following road closures and the management of the proposed diversions resulting from the closures of the High Road. We will require the developer to agree to the following in order to safe guard fans/ pedestrians and assist in achieving the modal split targets:

- a. Match day car parking restriction and management of Worcester Avenue, which must be closed on match days to all traffic from a minimum of 2 hours before kick-off.
- b. the closure and management of Park Lane, between the High Road and Vicarage Road, which will need to be closed on a match day.
- c. fund and manage the closure of the High Road between White Hart Lane and Lansdowne. The developer should use reasonable endeavours to have the road reopen with 30 minutes of the final whistle.
- d. fund the closure and management of White Hart Lane between Pretoria Road and the High Road.

23.15. Accident Assessment

- 23.15.1. Transport Assessment accident analysis covered a significant area from the junction of Sevens Road junction in the south to Tottenham High Road borough boundary with Enfield in the north; Great Cambridge Road / The Roundway to the West and Meridian Way in the east. During the 3 year period, there were 560 accidents recorded in the area. It was found that the accidents occurred across the whole of the assessment area with a concentration at the following junctions:
 - i. High Road / North Circular;
 - ii. Grove Street / High Road / Claremont Street;
 - iii. Glover Drive / Meridian Way;
 - iv. White Hart Lane / Great Cambridge Road;
 - v. Great Cambridge Road / The Roundway;
 - vi. Bruce Grove / High Road;
 - vii. Phillip Lane / High Road / Monument Way;
 - viii. High Road / Broad Lane; and
 - ix. Seven Sisters Road / High Road.
- 23.15.2. Despite the high number of recorded accidents in the study area, the majority of the accidents recorded were classed as "slight", 88% are slight, 11% are serious and only 1% are fatal. The majority of the accident happened some distance away to the south of the site between Seven Sisters Road and Bruce Grove/High Road on the TLRN, this section of road also accounts for the majority of the fatal accidents.
- 23.15.3. The developer has proposed a number of junction improvement works as part of the development we will require the developer to ensure that the safe movement of pedestrians, cyclists and vehicles are considered at all time in the development of the designs. Officers therefore require a s106 covenant requiring:
 - i. The developer to complete Stage 1 and 2 Safety Audit with an independent safety auditor approved by the Council. This is essential in order to ensure that proposed improvement to enable the development will not have any adverse impact on accident incidents in the area.

23.16. Concerts

- 23.16.1. Officers have assessed the proposed concert scenario and agree with the applicants TA that a concert would generate fewer trips by car; however this will result in a greater demand for public transport services. Officers can only support the use of the stadium for non-football events (concerts) to a maximum capacity of 45,000 spectators. As the applicant has not provide sufficient evidence to proved that the public transport system can cope with the increase in trips as a result of reducing the number of spectators that will travel by car to a concert. Officers also require additional non-football events measures in the form of a management plan to ensure that there is sufficient bus service (local and shuttle bus) to accommodate in increase demand for public transport.
- 23.16.2. The following should therefore be included in the S.106 agreement:
 - Non-football events (concerts) over 10,000 spectators be limited to a maximum capacity of 45,000 until further assessment works has been undertake and approved to increase the capacity supported by a transport strategy.

23.17. Travel Planning and Local Area Management Plan

- 23.17.1. The applicant has produced a detailed Event Day Travel Plan and outlined Local Area Management Plan. The two plans are essential in tying the whole event day transport strategy together and will be a key factor in achieve the modal split targets. In addition the applicant has submitted travel plans for the other aspect of the development; will require all Travel Plans to be secured as part of the S.106. Agreement these include the: THFC event day travel plan, THFC non-event day travel plan, Foodstore work place travel plan; Residential Travel Plan; Hotel Workplace travel plan and Constriction workplace travel plan.
- 23.17.2. The following mitigation measures are required in the S106:
 - i. The Modal split target most is included in the travel plan as targets.
 - ii. The Event Day Travel Plan should be fully implemented by the end of phase two construction of the stadium.
 - iii. The Following should include in the event day travel plan:
 - a. A match day cycling action plan.
 - b. A shuttle bus strategy to Tottenham Hale and Piccadilly Line (Wood Green/ Manor House)
 - iv. The following sections of the Travel Plan document should be submitted in full for review post construction of the stadium:
 - i. cycle action plan
 - ii. Shuttle bus strategy
 - iii. Communication strategy
- 23.17.3. appoint and pay the cost for an independent third party to review the event day monitoring plan, travel plans and area management plan.
- 23.17.4. pay the sum of £25,000 (twenty five thousands pounds) per year for 10 years to monitor the Travel Plans, Local area management, service and delivery plan and the Public Open Space, Access and Management Plan.

23.18. Cumulative Impact Assessment

- 23.18.1. Officers have accepted that, based on a nil detriment car mode share target for an event day, the non match day assessment will examine the worst case cumulative assessment on the highways network. It is the officers view that there will be a reduction in the numbers of trips generated by the supermarket on a match day due to the difficulties shoppers would experience in access the supermarket. There is the possibility that these trips may be transferred to another period of the day, which will result in a higher proportion of trips before or after the match. The potential impact of these trips on the Highways network was examined using the sensitivity test which analysis the impacts of an additional 30% of trips on the network in the Saturday peak. The cumulative effect of the non match day impact combined with the match day impact would not result in adverse impact greater than that of the non match day impact on the highways network.
- 23.18.2. However there are concerns that spectators may chose to park in the supermarket car which would undermine the CPZ strategy. As part of the S106 agreement, the applicant is therefore required to submit a parking management plan for the supermarket on event days. This will need to be approved by the Council before the supermarket is opened for business.

23.19. Highways Impact/ Highway Designs

- 23.19.1. The Highways and Access Design and Road Safety Audit has been reviewed and the Stage 1 Road Safety Audit and comments upon this are set out below. The applicant has provided detailed design for Phase 1 of the development, Phase 2 and 3 designs are less detailed and will have to be developed further before the S.278 agreement can be signed.
- 23.19.2. In relation to the Stage 1 Road Safety Audit conducted by CRASHNOT Solutions, this safety auditor has not been approved by the Officers hence the developer will be required to agree a Safety Auditor with the Council and provide a Stage 1 and 2 Safety Audit for each Phase of the scheme before the S.278 Agreement is signed.
- 23.19.3. In relation to Phase 1 Designs Which includes:
 - 1) Drawing BHC1020 the east section of Northumberland Park from Worcester Avenue to the west of the Superstore service exit
 - 2) Drawing BHC1021 the central section of Worcester Avenue from west of the Supermarket exit West to the west Bonnets Close
 - 3) Drawing BHC1022 the West of Bonnets Close including junction of the High Road and Northumberland Park
 - 4) Drawing BHC1023 south of the Junction of High Road and Northumberland Park to south junction of with the High Road and White Hart Lane.

23.20. Section 278 and 72 Agreement

23.20.1. The applicant has not provided and visibility zones for the above drawing and the developer will be required to provide further information illustrating the visibility zones. In addition the proposals which included realigning the highways boundary and will require the developer to dedicate to a strip of land

- between 1-2 metres byway of Section 72 agreements under the Highways Act 1980.
- 23.20.2. The Council has estimate that the cost to complete the Phase 1 at £1,361,338 (one million three hundred and sixty one thousand pounds, three hundred and thirty eight pounds) as per the applicants drawings.
- 23.20.3. In relation to Phase 2 and 3 drawing which includes the stadium, Megastore and residential development the developer has submitted the following drawings:
 - 1) Drawing BHC-1024South of High Road junction with White Hart Lane, This drawing includes the team coach drop off entrance and exit.
 - 2) Drawing BHC-1025, south of Team coach parking to north of the Junction of Park Lane High Road.
 - 3) Drawing BHC1026, junction of High Road with Park Lane to the east of Park Lane.
 - 4) Drawing BHC1027 central section of Park Lane between High Road and Worcester Avenue.
 - 5) Drawing BHC1028 junction of Park Lane with Worcester Avenue, including access to residential development and access to Hotel and Megastore.
 - 6) Drawing BHC1029 Worcester Avenue, access to Stadium car park.
 - 7) Drawing BHC1030 northern section of Worcester Avenue, access to school on eastside of Worcester Avenue.
- 23.20.4. The above drawings do not include any visibility zones, the developer will need to provide viability view for all the above junctions. The barrier to the stadium car park will only permit 3 cars to queue before blocking back onto the public highways, hence the barriers will need to be manned at all time.
- 23.20.5. The proposed highways boundary realignment has identified that the developer will need to dedicate sever sections Section 72 agreement under the Highways Act 1980 to create the footway in front of the proposed Team coach drop off area and on the entry/exit to the Megastore and Hotel from Worchester Avenue.
- 23.20.6. It is estimated that the cost to complete the Phase 2 and at £3m per the applicants drawings.
- 23.20.7. The developer must provide the following in order for Officers to be able to support this application:
 - 1) Revised and correct Drawings BHC-1020 to BHC-1030;
 - 2) The Stage 1 and 2 safety audits for the entire scheme, should be agreed by the Safety Auditor with the developer before the work is undertaken.
 - 3) The developer/ applicant agrees to enter into a S.278 agreement and agrees to pay £1,361,338 (one million three hundred and sixty one thousand three hundred and thirty eight pounds) to complete the proposed Phase 1 works as per the applicants drawings.
 - 4) The developer/ applicant agrees to enter into a S.278 agreement and agrees to pay at £2,996,597 (two million nine hundred and ninety six thousand five hundred and ninety seven pounds) to complete the proposed Phase 2 and works as per the applicants drawings.

- 5) Junction works for Lansdowne Road based on the modelling output to be costed and paid for by the developer in full.
- 6) The developer dedicates the following strip of land under as Section 72 agreement Highways Act 1980 to create the footway in front:
 - i. The supermarket as per Section 4.8.1 condition 2(dedicate a minimum of 1m trip of land to increase the footway width from 44m east of the junction of High Road/Northumberland Road to the entrance to the service yard.
 - ii. The proposed Team coach drop off area and on the entry/exit to the
 - iii. Entrance to the Megastore and Hotel Car Park and service entrance.

23.21. <u>Department of Transport Prior Approval</u>

- 23.21.1. In order to ensure that these works can be implemented in accordance with the developers work schedule and to ensue the superstore opening date can be achieved the developer will be required to:
 - 1) Obtain DTO approval for the scheme in including a time table to implement signal works.
 - 2) Required to work with the Councils to produce a highways works implementation plan which must consider: restriction on the amount of road works which would be permitted in this Corridor (Tottenham High Road), potential conflicts with the Olympic restrictions and implementation of the Gyratory scheme.
 - In addition it is essential that a scheme implementation working group is created to deliver the highways works, this should include the following stakeholders, developer representative, DTO coordinator and Senior Borough engineer. The developer must use best endeavours to ensue that DTO joins the project deliver group. The Council cannot be held liable for any implications due to delays to scheme resulting from DTO actions (or lack of them).

23.22. Delivery and Servicing and Construction Traffic

- 23.22.1. The developer has proposed creating 6 new vehicular accesses, and retaining an existing vehicular access to service the proposed development. Two new vehicular access will be located of Northumberland Park; one existing access on the High Road which will used as an egress from the proposed supermarket, 1 new vehicular access on the High Road to be for Team coaches, 1 new access of Park Lane to residential car park and 2 new access of Worcester Avenue 1 for the Hotel and Megastore and a second for the stadium car park.
- 23.22.2. The supermarket and stadium will share a service access located on Northumberland Park; this access will use for supermarket and stadium deliveries and refuse collection. This access will be use by Rigid Vehicles 10 metres long and Articulated Vehicles 16.5 metres long. The developer has provide swept paths analysis in drawing BHC-1071of an articulated vehicle accessing and leaving the site in forward gear, however we have concern regarding the vehicle existing the site access as the swept part analysis showed, articulated turning right left out of the service access crossing the centre line. We will therefore require the developer to provide further swept

- path analysis to demonstrate that large delivery vehicles can exit the site safely without causing delays to eastbound traffic along Northumberland Park.
- 23.22.3. This service access is expected to get some 10-14 deliveries for the supermarket per day. The deliveries to the stadium will vary depending on the events taking, the applicant suggest that on a non event day the stadium will get 10 deliveries on an event. On the days leading up to an event, 2 days before the event the stadium deliveries will increase to 40 vehicles and 1 day before the event the deliveries will increase to 100 vehicles.
- 23.22.4. The applicants service and deliver plans does not include the number of vehicular trips required to collect the waste generated by the stadium and supermarket. Or any measures to reduce the number of delivery and waste collection trips. The developer is therefore required to provide a detailed service and delivery plan.
- 23.22.5. We have reviewed the applicants 3 proposed service and delivery routes to service the stadium and supermarket aspect of the development as per drawing FIG 4.1. Officers only support Routes B and C as Route A is via the High Road. We will require a condition to prevent deliveries via the High Road and the junction of the High Road with Northumberland Park. We will also require all deliveries as part of the service and delivery plan to take place outside the morning and evening peak hours.
- 23.22.6. Servicing of the Megastore, there will be a new vehicular access on Worchester Avenue to service the Megastore and Hotel vehicles will be routed via Park Lane. The developer is required to provide drawing to demonstrate that articulated vehicles and enter and lave in forward gear.
- 23.22.7. The application for the Hotel and residential aspect of Development are outlined application, hence provided details on the location of Bin storage bin relation to the Highways has not been provided, the maximum carrying distance for dustbins and sack, and the maximum pushing distance for wheeled bins must not exceed 25 metres.
- 23.22.8. The developer is therefore required to provide the following by way of clauses in the S106 Agreement:
 - 1) The developer to provide further swept path analysis to demonstrate that large delivery vehicles can exit the site safely without causing delays to eastbound traffic along Northumberland Park.
 - 2) The developer will be required to provide a detail service and delivery plan for the entire development including no deliveries via the High Road and the junction of the High Road with Northumberland Park and deliveries to be outside the morning and evening peak hours.
 - 3) The developer to provide drawing to demonstrate that articulated vehicles and enter and leave the Megastore service year in forward gear.

24. SUMMARY AND CONCLUSION OF TRANSPORT ASSESSMENT

24.1.On reviewing the transport assessment and supporting documentation, officers agree that the development proposal can be adequately accommodated on the Highways and transport network subject to the applicant agreeing to enter into a S.106 obligation and S.278 agreement to fund the required transport infrastructure to enable

- the development to achieve the modal split target for the event day (stadium use) activities and to mitigate the impacts of the proposed non-event day (supermarket, offices, Hotel and residential development) on the Highway and transport Network.
- 24.2. The proposed event-day and non event day Controlled Parking Zone (CPZ) is the most important element in achieving the transport modal split target. Without the proposed event day CPZ the proposed transport strategy cannot be achieved. Using aerial survey from a match day compare to that of a non match day officers have been able to identify where spectators park and the parking pressures on the streets. This research has been used to develop the scope of the event day CPZ required. The proposed CPZ will have to be developed in conjunction with the London Borough of Enfield who have agreed that they will require an event day CPZ to mitigate against the potential increase in traffic that will be created by the proposal. In addition to the event day CPZ, we will require an all week CPZ to ensure that the parking demand generated by the proposal (supermarket, offices, Megastore and residential development) does not overspill onto the local highway network and increase the parking pressures in the local area. The initial scope of the all week and event day CPZ is outlined in the report. The Council will require the developer to contribute a sum of £1,222,650 (one million two hundred and twenty-two thousand six hundred and fifty pounds) to implement the event day and all week CPZ and to issue residents free event day resident parking permits for the first year of event day CPZ operation. It is also required that the non-match day CPZ is in place and functioning prior to the opening of the supermarket.
- 24.3. In addition to the CPZs proposed above the applicant will be required to develop their Travel Plans and Local Area Management Plan to ensure that they achieve their modal split targets and to encourage, staff and spectators to use sustainable modes of transport to and from the site.
- 24.4. The development proposal will result in an increase in the numbers of pedestrians walking to and from the site on event and non-event days. The development proposal will slightly disadvantage pedestrians to the north of the development site (junction of Northumberland Park and High Road) where the footway width will be reduced to create additional road capacity. The negative impact of this aspect of the proposal on pedestrians at this location is insufficient to cause major concern. Furthermore pedestrians will benefit from extensive walking route improvements proposed to local transport interchanges, including landscaping at White Hart Lane station and Chesnut Road and new and improved public open spaces and access. The Council will require a S.106 and S.278 financial contribution from the developer in relation to improving the walking routes in the local area to the coach parking, to the local rail and underground stations and to improve the waiting area outside the rail and underground stations. A summary of the S.106 and S.278 funding required in relation to upgrade are listed below:
 - 24.4.1. S.278 financial contribution to improve the walking routes from the stadium to, Northumberland Park Station, Tottenham Hale Station, and the coach parking to the north and west of the site. Based on the PERS (Pedestrian Environment Review System) was estimates at £1,116,279 (one million one hundred and sixteen thousand two hundred and seventy-nine pounds), for physical works.
 - 24.4.2. In addition the PERS review has recommended Legible London signage to sign the local walking routes to and from the stadium this has been estimated to cost £300,000 (three hundred thousand pounds).

- 24.4.3. In order to improve the waiting areas outside the both rail station the developer has agreed to pay by way of a S.106/S.278 agreement £1,200,000 (one million two hundred thousand pounds). This funding will be spent on improving the route the walking route to White Hart Lane Station and the waiting area outside both rail stations.
- 24.5. Officers have reviewed the proposed development impact on the public transport network and have made a number of recommendations to ensure the development proposal does not adversely affect buses, rail and the underground. The review of the operation of the rail stations concluded that spectators will have to queue longer than they currently do. However there is sufficient rail capacity at White Hart Lane and Northumberland Park to deal with the increased demand.
- 24.6.In relation to the underground stations, the largest increase in the number of spectators will accrue at Tottenham Hale Station, TfL are seeking a financial contribution of £5.6m towards providing further capacity at Tottenham Hale to ensue that the station can cope with future growth forecasted for the station. The Applicant has offered £1.3m. LBH insists there should be a contribution to the improved interchange since all agree there will be an impact on the station once the new stadium is built. At the time of writing the final figure is not agreed. LBH will therefore recommend approval subject to a contribution being agreed. (It is our view that on the opening year of the development in 2016 there will be sufficient capacity at Tottenham Hale and Seven Sisters to deal with the demand generated by the development, provided a revised station operation plan is produced for each station and the waiting areas are improved outside the underground stations).
- 24.7.In order to ensure that walking routes on the TLRN and queuing area outside Seven Sisters station cope with the increase passenger demand created by the development TfL are seeking through a S.278 agreement £500k to improve the area outside Sevens Sisters Station and to enhance the crossing and walking environment on the section of the TRLN between Bruce Grove and Seven Sisters Station. LBH do not agree this figure and is proposing an obligation of £300k to focus on improvements between Bruce Grove and Monument Way and the Seven Sisters Area.
- 24.8. The development proposals will have slightly increase the East/West bus journey times from White Hart Lane to Northumberland Park and Lansdowne Road to Lordship Lane, the maximum increase in bus journey time is +46.8 seconds from Northumberland Park travelling west to White Hart Lane on a Saturday. The Borough has proposed bus priority measure along Northumberland Park, Shelbourne Road and Lansdowne Road to mitigate the increase in bus journey time that will generated by the proposal on a non-event day. The applicant has also proposed a number of bus route improvements on an event-day to mitigate the impacts of the development on bus route and bus journey times. These include a new bus diversion route when the High Road is closed after the match, the opening the High Road 30 minutes post match to resume normal bus service and providing a shuttle bus service to Tottenham Hale and the Piccadilly Line service to Wood Green and or Manor House (to be developed as part of the shuttle bus strategy).
- 24.9. The development proposal will result in the removal of an established cycle route. The increase in the volume of traffic will also result in a disbenefit to cyclists. Officers require that the developer mitigates the impact of the development on cycling by providing advance stop lines on all the reconfigured junction on the High Road and by making financial contribution of £161,000 towards implementing the Haringey's Greenway Link 3 local cycle route which provides a east to west link to the High Road

via, Church Lane and Park Lane and £200,000 (two hundred and forty thousand pounds) towards extending the Mayor's Cycling Super Highway from Bruce Grove via the High Road to the Borough boundary with Enfield. The proposed cycle improvements will improve the East to west and North to South cycle connectivity to the site and encourage more spectators to cycle to and from the site.

- 24.10. Officers have reviewed the proposed impact of the development proposal on the highways network; the developer has proposed upgrade of the White Hart Lane/ High Road/ Northumberland Park junction and reconfiguring of the Park Lane, High Road Church Lane Junction; realignment and upgrade of Park Lane and Worcester Avenue. We have considered the propose highways realignment in this report. On reviewing the proposed highways proposal in combination with the propose changes to the network cycle times by increasing them from 96 seconds to 104 seconds the developer has demonstrated that the traffic generated by the development can be accommodated on the highways network. We will require a covenant to be included in the s106 agreement that prevents commencement of construction of the development until such time as a scheme for the improvement works at Lansdowne Road junction has been agreed with the Council. The full cost of those works to be met by the developer and that there is no occupation of Supermarket until those works have been completed. The necessary improvement works at Lansdowne Road junction are to include widening of the carriageway to provide to west bound lanes.
- 24.11. Officers would require the developer to pay the cost of making the proposed changes to the Highways Network by way of a S.278 agreement; these will be in 3 phases. Phase 1 highways works to enable the development to be achieved, the works include the reconfiguration on the following junctions: Northumberland Park, High Road and White Hart Lane, including constructing of one additional northbound and an additional southbound lane on the High Road. These works has been estimated at £1,361,338.
- 24.12. Phase 2 and 3 works include the reconstructing the pavement on the east side of the High Road, provision of 2 new signalised crossings to the north of Park Lane, reconfiguring the junction of Park Lane with the High Road, realigning and reconstruction of the pavement between the High Road and Worcester Avenue and the realignment and reconstruction of Worcester Avenue. These work have been estimated at £2,996,597. The cost estimates for Phase 2 and 3 work are based on preliminary designs and are likely to change once more detailed designs have been provided by the developer. The S278 works should be protected by a full performance bond with a reputable financial institution.

25. SUMMARY AND CONCLUSION

- 25.1. The detailed assessments outlined in this report demonstrate that there is strong planning policy support for these proposals embodied in the Local Development Plan and backed by National Planning Guidance.
- 25.2. The current scheme represents a significant improvement over the previous scheme which was withdrawn in May of this year. Tottenham Hotspurs FC have developed a cohesive design vision for the site which integrates much more successfully into the local environment in this part of Tottenham, whilst successfully providing a world class stadium for the club and its supporters. The current scheme contains proposals of very significant quality both in terms of the built form on the site and its landscaping. This scheme has also improved the layout of buildings and the quality of spaces between buildings. The revised scheme successfully addresses the

- conservation deficit caused by the loss of heritage assets and will positively enhance the character and appearance of the North Tottenham Conservation Area.
- 25.3. Over the past year the football Club has positively engaged with key stakeholders, (local businesses, residents, members, London wide statutory agencies and the local MP) to develop a scheme which successfully addresses local issues and overcomes previous objections.
- 25.4. The scheme is also supported by a comprehensive transport strategy which demonstrates that subject to appropriate conditions and mitigation measures, the development can be accommodated on the highways and transport network.
- 25.5. The Tottenham Hotspurs site is one of the single largest development opportunities in Haringey, with substantial implications for the Borough as a whole. This development has the potential to act as a catalyst for the regeneration of the wider Tottenham area. It also offers enormous potential to contribute positively to the Councils regeneration, housing, community and environmental strategies and to the delivery of the London Plan.
- 25.6. The proposals are therefore supported subject to conditions and Section 106 /278 agreements as set out in the recommendation in Section 3 of this report.

26. RECOMMENDATION

GRANT PERMISSION AND CONSENTS as set out in Section 3 of this report.

27. SECTION 106 AGREEMENT

- 27.1. Section 106 agreements, or planning obligations, are legally binding commitments by the applicant/developer and any others that may have an interest in the land to mitigate the impacts of new development upon existing community facilities, and/or to provide new infrastructure for residents in new developments.
- 27.2. The obligations may be either in cash or kind, to undertake works, provide affordable housing or provide additional funding for services. They can also be used to restrict the development or use of the land in a specified way or require specific operations or activities to be carried out on the land.
- 27.3. Payment of financial contributions, or compliance with providing in-kind obligations, can be triggered by a certain phase of the development being implemented, such as commencement, occupation or completion.
- 27.4. The policy tests which planning obligations must meet in order to be lawful were recently enshrined in statute by the Community Infrastructure Levy Regulations 2010. The Regulations provide the framework for the transition from the current planning obligation system to the new tariff-style charge the community infrastructure levy (CIL). Planning obligations must be: 1) necessary to make the development acceptable in planning terms, 2) directly related to the development, and 3) fairly and reasonably related in scale and kind to the development.
- 27.5. The obligations set out below meet the key tests and have been agreed in principle with the Applicant and THFC

- 27.6. This planning application will require a range of mitigation measures to be secured via a section 106 agreement. It should be noted that given the scale and complexity of this scheme the measures required are extensive.
- 27.7. Where a development requires works to be carried out on existing adopted highway, the developer must enter an agreement with the Council under Section 278 of the Highways Act 1980. Works would include the construction of new accesses, junction improvement of the highway/junctions, or safety related works such as traffic calming or improved facilities for pedestrians and cyclists.
- 27.8. Under the Section 278 Agreement, the Council provides the works at the developer's expense. The works are not commenced until the Section 278 agreement is completed and a sufficient bond for the works is provided by the developer.

27.9. Section 106 Agreement: Heads of Terms

27.10. Phasing Plan

27.10.1.A phasing plan will be produced by THFC before works start on site. The 1st Phase of the Development will be the supermarket.

27.11. Sustainability

- 27.11.1. Sustainability: Reducing Carbon Emissions and Developing Decentralised Energy is to include:
 - 27.11.1.1. All new housing will be at least Sustainable Code for Homes Level 4
 - 27.11.1.2. All new non residential development will be at least BREEAM "very good" (or equivalent)
 - 27.11.1.3. All new development will reduce its carbon emissions by at least 44% of those set out in 2006 Building Regulations
 - 27.11.1.4. As part of the stadium/supermarket development a (Cooling and Combined Heat and Power Plant) CCHP will be onsite to help the whole development site (extent of the planning application) deliver at least 44% reduction in emissions from new buildings.
 - 27.11.1.5. Northumberland Park Secondary School will be offered (at no cost) with a connection to the CCHP within a specified period to be agreed with LBH in the Phasing Plan
 - 27.11.1.6. THFC will establish a new mechanism to supply energy and a CCHP to the development and the Northumberland Park School. The LBH will be kept informed of progress through annual reports from the occupation of the 1st development phase.
 - 27.11.1.7. THFC will fund a study, (specification to be agreed by the applicant and LBH) to determine how to deliver and promote decentralised energy and decentralised renewable energy in the Tottenham Area. Study to be no more than £25k. Study to be carried out with 12 months of CCHP operation.

- 27.11.1.8. THFC will use all reasonable endeavours to replace the gas fired CCHP with a renewable source at the earliest practicable time. It will produce annual reports on the economics and delivery of this aim and discuss on an annual basis a proposed plan with the LBH. This report will also include all aspects of sustainable development and processes operating across the development. This will begin within 12 months of the completion of the 1st phase.
- 27.11.1.9. THFC will ensure that all on site parking spaces could be spaces for electric vehicles and will provide a to be agreed % of actual electric parking spaces. This obligation to be agreed before occupation of the 1st phase of development.

27.12. Affordable Housing

- 27.12.1. Details of the reserved matters will specify the final, number, mix and tenure. The LBH expects detailed planning permission for 200 units. An average of 3 habitable rooms per unit is agreed in principle with at least 300 to be affordable in a mix of 11x 1 bed; 28x 2 bed; 25x 3 and 18x 4bed making 83 units (derived from LBH Housing SPD). There would be 117 private units (58x 1 bed and 59x 2 bed).
- 27.12.2. The LBH will consider a mixture of on and or off site provision of the affordable homes.
- 27.12.3. There will be a 70:30 split in the Affordable homes between rented and intermediate.
- 27.12.4. On site development will ensure common foyer/entrance/exist areas and concierge services between private and affordable homes
- 27.12.5. Building for Life/Access for All standards will apply to all the homes as will the latest GLA guide standards on internal space

27.13. Transport, Highways, Parking

- 27.13.1. Before the 1st phase of development opens THFC will agree with LBH a "Transport, Highways, Parking and Travel Plan" (THPTP). This will set out a plan for the Applicant to achieve a mode share of Stadium Event non car travellers of 77% by the end of 1 year of the stadium's full operation and will monitor progress on all Transport, Highways, Parking and Travel Plan aims and projects associated with the scheme (local and strategic).
- 27.13.2. The plan and monitoring regime will be agreed by THFC and LBH in consultation with TfL and the LB Enfield. The Plan must be in place before the 1st Phase of the Development is occupied. Where the mode share targets are not being achieved, the monitoring regime will set out why and make recommendations to address the shortfall including further agreed actions and funding by the Applicant. Further funding and actions must be reasonable and agreed by LBH and THFC, (in consultation with TfL and LB Enfield), given that the scheme will have been granted planning permission.
- 27.13.3. This Plan will include at least the following sub plans and capped funding elements:

- Plan to integrate the LAMP and the THPTP
- Mode Share Target and Travel Plan to move car use for event/match days to 23%, to retain agreed numbers of event/match users by 15,000 for a minimum of 1 hour
- Monitoring and Target regime
- Transport, Highways, Parking and Travel Plan Projects Plan
- Event and Non Event Day Parking and Enforcement Plans
- Event Day Station Management Plans
- Train Capacity and Operating Plan
- Shuttle Bus Plan
- CPZ plans (Match Day and Non Match Day) £1.23m
- Coach Capacity Parking and Management Plan and Coach Parking Physical Improvement Plan for North Tottenham
- Smart Stadium and travel ticket system plan
- Transport Marketing and Communications Plan
- Retention of Visitors Measures Plan
- S278 Essential Highway Works Plan for the following roads –
 Lansdowne Rd (£500k), Paxton Rd, Worcester Ave, Park Lane, Bill
 Nicholson Way, High Rd (£3m) and High Rd, White Hart Lane,
 Northumberland Park Rd (£1.3m)
- S278 Essential Works Walking Plan for routes to Northumberland Park Station, Coach Parking Areas and Tottenham Hale (£1.12m)
- S278 Essential Works Access to Stations Plan for improved access and waiting areas relating to White Hart Lane and Northumberland Park (£1.2m). Seven Sisters and Tottenham Hale Station Access and Improvements are set out in LAMP and in separate obligation.
- S278 Essential Works Highway Stopping Up/TRO Plan particularly for Bill Nicholson Way, Paxton Rd and Worcester Ave
- Bus Services Improvements Plan (agreed diversions and shuttle buses to and from both Victoria and Piccadilly Lines funded by THFC based on LBH agreed performance target)
- Bus Priority Improvement Plan £370k
- Bus Stops Improvement Plan (TfL/LBH) £20k
- Stations (Rail and Tube) Arrival and Platforms Management and Improvement Plan - £25k for Selective Door Opening for Northumberland Park Station. Disabled Parking and Disabled Access to Stadium and Podium Adaptation Plan and Improvements – this is to ensure the stadium and the public open space are regularly checking existing and improved access to facilities for disabled people
- Strategic TfL Pedestrian Environment Routes Plan High Rd (£300k)
- Legible London and Area Signage Plan (TfL/LBH) £300k
- VIP car and coach drop off Plan
- Taxi and Cab Waiting Plan
- Cycling and Parking Plan and Event Day Cycling Plan £161k
- Mayor's Cycle Super Highway Plan (TfL and LBH) £200k
- Service and Delivery Route and Access Plan
- Preliminary Station and Highway Naming Plan to consider and support the re-branding of the area to support local identity and inward investment
- 27.13.4. All S278 Essential Works funding elements are minimum sums. They will also be subject to cost scrutiny by THFC. If costs are challenged THFC will be allowed to take costs to arbitration (which THFC will pay for) and if arbitration finds the costs should be reduced that will be agreed as long as the quality of

the scheme and its proper performance as set out by the regulations governing the responsibility of the Highway Authority and the Council stadards are not prejudiced. Arbitration will also examine quality and performance. All delays caused by Arbitration will be at the Developer's expense.

- 27.13.5. The detailed S106 agreement will agree the trigger dates for the THTPT, its sub plans and the elements and funding contained in it. No development on site until this is agreed by THFC and the LBH.
- 27.13.6. Monitoring of the THPTP will carry on for at least 10 years (unless the monitoring agrees the THPTP has been achieved before this date) and the Applicant will pay £30k pa for this period to LBH to support monitoring, (monitoring reports to be produced and funded by the Applicant). Monitoring funding will start when the planning application is triggered. Irrespective of this start, the monitoring will also be carried out for 10 years from the full occupation of the proposed stadium.
- 27.13.7. The £30k per annum will start when the planning application is triggered and will cover the "Transport, Highways, Parking and Travel Plan" (including), the "Local Area Management Plan", and the "Public Access and Open Space Management Plan" set out in the S106 Heads of Terms.

27.14. <u>Tottenham Hale Interchange Improvement Programme 2011-2026 – THFC proposed</u> contribution

27.14.1. The Developer will provide a contribution to the Transport for London Tottenham Hale Interchange Project. The extent of the contribution is still to be finally agreed. The principles of a methodology to calculate the impact of the THFC development have been broadly agreed. This involves calculating the Stadium travel demand on the Interchange during the PM midweek peak. (agreed to be the most stressful demand), then to calculate the capacity of the Interchange based on an agreed station improvement design which will be needed between 2011 and 2026. The demand is then divided by the capacity - this produces a percentage. The current cost of the station improvement is £23.5m (though this is not broadly agreed). The percentage is then applied to the £23.5m. At the time of writing the report TfL calculate the contribution to be £5.6-3.7m and THFC calculate the contribution to be no more than £1.3-2m. All are agreed the stadium could open and capture current capacity at the Hale Interchange but that should all planned development in the area up to 2016 plus the stadium come forward the station would need improving. The disagreement is about what proportion of the improvement plans should be allocated to local or strategic contributions and how much of the station improvements will be driven by local or strategic growth. With no agreement at the time of writing the report – LBH recommends the Planning Cttee approves the planning application subject to a legal agreement on an agreed contribution between THFC and the GLA/TfL which will be resolved at the Mayor's Stage 2 Direction. Once a contribution is agreed LBH recommends that THFC be required to fund on a non returnable basis £100k for further feasibility work to be agreed by THFC, LBH and TfL (before occupation of 1st Phase of development). Then there will be a cap of a further agreed sum towards the Interchange improvement. The THFC will only make the contribution of the further agreed sum available to TfL if all the funding is in place to deliver the scheme by 31-12-20. Funding will be drawn down quarterly in advance once a contract for the improvement has been made - subject to THFC being able to scrutinise and agree costs and pay for arbitration if costs are not agreed. Should the cost of the scheme go up – THFC will not be obliged to pay more than the further agreed sum cap. Should the cost of the scheme go down THFC will only pay a pro rata reduction based on the further agreed sum cap.

- 27.15. New Public Open Space, Public/Cultural Events and Local Access to the Stadium and new Public Open Space
 - 27.15.1. THFC will provide with the new stadium a new "podium public open space" which will be open to the public at least 364 days a year. The stadium will not open fully with out the public open space being completed.
 - 27.15.2. THFC will also make access to the 3 public toilets on the podium public open space accessible to the public for 364 days a year and for reasonably agreed hours each day.
 - 27.15.3. THFC will provide after the completion of 1st Phase of development a new "heritage public open space", (open 364 days pa) as set out in the drawings around 740-750 High Rd. This will be provided whether or not later stages of the scheme are implemented.
 - 27.15.4. THFC will agree a "Public Access and Open Space Management Plan" with the LBH before the 1st Phase of Development opens. This will set out how temporary and permanent open space accessible to the public will be designed, maintained and kept safe and accessible and how it will be used. This will be at the cost of the Applicant. This could include appropriate charges but nothing that would prevent it from being substantially used as public open space.
 - 27.15.5. THFC will make the THFC Foundation responsible for the management of the public open space in the scheme in consultation and agreement with the LBH
 - 27.15.6. THFC will submit a Phasing Plan/Strategy to the LBH before the the 1st Phase of development is brought into use. This phasing plan/startegy will include the timing and temporary development of land within the scheme between the 1st Phase of development, the existing stadium and all other land in the scheme. This space will be designed, delivered and used for temporary open space (accessible to the public) and access, community, cultural, sports and commercial uses to the satisfaction of LBH for an agreed period before the final phases of the overall scheme can be completed, (in line with the phasing plan/strategy).
 - 27.15.7. THFC will offer and organise monthly free site, podium and stadium visits to schools and community groups within a defined area beginning when the planning application is triggered.
 - 27.15.8. THFC will design, fund and support the delivery of the stopping up of Worcester Ave, Bill Nicholson Way and Paxton Rd as set out in the Phasing Plan which will be designed to deliver both temporary and permanent public open space and access.

- 27.15.9. THFC will provide and fund a minimum of 6 community/cultural events a year on the public open space for 6 years from the completion of the 1st Phase of development and notwithstanding this at least 6 events per year for 6 years from the completion of the stadium. The types of events to be agreed by the Foundation and the LBH.
- 27.15.10. THFC will operate a stadium/event priority booking system for Haringey (5000 tickets pa) and Enfield (5000 tickets pa) based on a defined area to be agreed by the Applicant and the LBH. THFC will consider the opportunity to offer some of theses tickets at a reduced price.
- 27.15.11. THFC will provide a one off small grants fund of £50k for small community public open space projects in the Northumberland Park Area to be agreed with both by LBH and the Foundation. This fund to be available within 12 months of the 1st Phase of the development opening
- 27.16. Local Area Wide Management Plan (LAMP) "Safe, Clean and Friendly Plan"
 - 27.16.1.THFC within a defined area to be agreed with the LBH and consulted upon with the LB Enfield and the Police Authorities will ensure that public space (public open space, public highway and usual walking routes) is appropriately safe, clean and well managed on and after all event days/matches at no cost to the London Boroughs of Haringey and Enfield.
 - 27.16.2. The specification for this performance to be agreed by all THFC and LBH in consultation with LB Enfield and the Police with no one unreasonably withholding agreement. The specification will be called a "LAMP" and it will be produced before the 1st Phase of the development is occupied and will be put in place through an agreed phasing regime and funded by THFC for every year from within 12 months of the occupation of the 1st Phase of development.
 - 27.16.3. Key LAMP service provisions will include as a minimum:
 - i. Event Day overall management plan including strategic and local information and consultation plan and action
 - ii. Annual monitoring and action plan
 - iii. Road and traffic management, pedestrian and public transport access/egress plan
 - iv. Overall environmental and safety audit plan
 - v. Plan for street vending
 - vi. Public toilets plan
 - vii. Noise and Public Address systems control plan
 - viii. Artificial lighting management plan
 - ix. New CCTV regime agreed between the Police, THFC and the LBH funded by the THFC
 - x. an appropriate increase in stewarding on all walking routes, estates and public open space to ensure agreed crowd supervision:
 - xi. measures to support business premise, public realm and citizen safety
 - xii. event and area wide cleaning and measures to prevent litter and anti social behaviour and crime
 - xiii. stewarding and queue management at all key bus stops and rail and tube stations and their approaches

- xiv. Physical Improvements will include CCTV, lighting, public realm management and some limited, necessary and appropriate entrance and waiting area physical improvements in and around rail and tube stations and key bus stops.
- xv. The LAMP will also involve a "keep it clean, safe and friendly" campaign funded by THFC within defined and agreed area(s).

27.17. Community Inclusion and Cohesion Fund for Tottenham

27.17.1.THFC and or the Foundation will guarantee an increase of up to £200k over the 3 years from when the planning application is triggered to be spent on Tottenham community development, inclusion and cohesion projects agreed by the Foundation and LBH.

27.18. Existing Business and Job Relocation

27.18.1.THFC will continue to use its best endeavours to negotiate the successful relocation of businesses and jobs to Haringey, North London and London. THFC will submit monthly reports to LBH.

27.19. Heritage Building and Area Improvement

- 27.19.1.THFC will carry out repair works to and ensure removal from the English Heritage "at risk register" of 796 and 810 High Rd by 5 years from the grant of planning permission. Schedule of repairs to be agreed.
- 27.19.2. Repairs and reuse of 797, 799, 806, 807, 820, 822, High Rd within 5 years of the planning permission
- 27.19.3. Fund a study and or management (up to £40k) to be agreed with LBH for the further development of High Rd conservation area frontage/business properties improvement programme. This programme will be supported by £200k grant funding to provide a match of 50% from other sources. Study and Funding is not returnable. Both to be made available to draw down from granting of planning permission.
- 27.19.4.742-750 High Rd will be repaired and reused and a new public open space provided as a context whether or not the stadium is built. Phasing and Investment and Implementation plan to be submitted and agreed by LBH within one year of the 1st Phase of development being open.
- 27.19.5. An overall heritage management plan to be submitted and agreed by LBH before the 1st Phase development is occupied.

27.20. <u>Employment and Skills, Business Improvement and Town Centre Management and Area Planning and Regeneration Action Plan</u>

27.20.1.THFC will guarantee a £200k over 3 years extra funding, (with £100k to be available in year 1) to the Haringey Guarantee to be allocated and managed by LBH but in consultation with and in association with THFC Foundation to support training and job brokerage in the A10A1010 Corridor. Support to be given equally to Enfield and Haringey

- 27.20.2. THFC will guarantee a £100k over 3 years extra funding (with £100k to be available in year1) to the Haringey Families into Work to be allocated and managed by LBH but in association with and in consultation with THFC Foundation to support training and job brokerage in Northumberland Park Ward
- 27.20.3. THFC will guarantee £50k pa for 2 years extra funding to LBH to establish a THFC/LBH social enterprise to promote and deliver local job training and brokerage by 2014.
- 27.20.4. THFC will guarantee 10 (non football) Apprenticeships pa for 6 years; and 50 local (to be defined) jobs per year for 6 years.
- 27.20.5. THFC will use its best endeavours to target 80% of new permanent jobs (estimated total is 360) and all development construction jobs to be made available (to be defined) first to local people.
- 27.20.6. THFC will guarantee £20k new funds pa for 3 years to be available to LBH for Tottenham wide inward investment. THFC and LBH to agree how the funds are spent.
- 27.20.7. THFC will carry out 4 workshops pa for 8 years to inform Tottenham wide businesses about supply chain and local and London wide contract opportunities.
- 27.20.8. THFC will guarantee the performance and funding of a town centre management (TCM) programme for businesses on the A10A1010 Corridor between the North Circular and Monument Way. This programme will run for 6 years from occupation of the 1st phase of development. Annual measures will included a TCM action plan (access, footfall, safety and cleanliness, promotion); town centre wed site; newsletter; up to date business directory; 4 business TCM meetings a year; shop local campaign; High Rd Business Award scheme; High Rd seasonal lights and hanging baskets.
- 27.20.9. THFC will guarantee £400k worth of work to develop a Tottenham Wide Area, Investment and Delivery Plan to be agreed with the LBH. The work will focus on Northumberland Park area but will also cover the whole of Tottenham.
- 27.20.10. THFC will guarantee £25k pa of new funds to be paid to the LBH for at least 7 years to fund a Tottenham Planning and Regeneration Development and Delivery Officer to development and promote transport, development and regeneration programmes in the area and to seek external funds and programmes to support the regeneration of the area.
- 27.20.11. THFC will guarantee £10k per annum for 7 years to funding the monitoring of the S106 Agreement. These will be triggered by the granting of the planning permission
- 27.20.12. All the obligations in this section to be implemented on the granting of planning permission and commencement on site.

27.21. Community Health

27.21.1. THFC will use its best endeavours to use buildings in its ownership and control on the High to support the development and improvement of local health

services in the area. This will involve quarterly meetings with NHS London and the PCT from the grant of planning permission for a minimum of 2 years.

27.22. Education

27.22.1.THFC will guarantee an education contribution of £1.2m to Haringey and £107k to Enfield to be paid within one year of 1st Phase of Development being occupied.

27.23. Other and Miscellaneous

- 27.23.1.THFC will put in place a Considerate Constructor regime for the whole planning permission development
- 27.23.2. THFC will put in place a television reception correction/adjustment service for the whole development for those in the area affected by the scheme
- 27.23.3. Both the LBH and THFC agree to use their best endeavours to ensure plans, projects and funding contributions linked to this S106/278 agreement are not unreasonably delayed or not agreed
- 27.23.4. THFC will consider prioritising the use of the LBH Building Control Service for the whole development project
- 27.23.5. THGC will agree to pay all the LBH legal costs incurred in the management of the planning application, permission if agreed and S106/278 agreements and appropriate professional fees, this to be agreed.
- 27.23.6. THFC will agree to ensure that the S278/S106 agreements and funding amounts are appropriately guaranteed and that there is no unreasonable default or non compliance.

This page is intentionally left blank

Appendix 1:

Planning History

Relevant Planning History (since 1988) White Hart Lane Stadium

Planning Application Reference Number	Proposal	Date/Type of Decision
HGY/36622	Refurbishment of east stand to meet with Safety of Sports Ground Act requirements, including new roof and external cladding, new toilets, refreshment areas, new seating and boxes, provision of new souvenir shop. Demolition of No 65 - 71 Park Lane and erection of new maintenance compound. Removal of existing floodlight towers, installation of new floodlighting at roof level on east and west stands.	No decision
HGY/37689	Erection of ten turnstile entrances and rebuilding of boundary wall.	Approved – 14/09/1988
HGY/1989/0713	Erection of new north stand (outline application).	Withdrawn – 4/12/1992
HGY/1992/1198	Erection of new roof over existing north stand.	Approved – 22/12/1992
HGY/1992/1199	Erection of a two storey building for use as ground floor shop and first floor exhibition/hall of fame.	Approved – 22/12/1992
HGY/1992/1424	Erection of new roof over existing south stand.	Approved – 10/05/1993
HGY/49935	Erection of a single storey building for extension to shop.	Approved – 19/09/1995
HGY/1995/1195	Construction Redevelopment of North Stand, involving demolition of the bars, lounges, restaurants and new elevation to Paxton Road. of extended lower tier, new upper tier, new concourse, toilets, existing upper tier and associated accommodation.	Approved – 09/01/1996
HGY/1993/1209	Erection of new south stand.	Approved – 14/03/1996
HGY/1997/0017	Removal of condition attached to HGY49935 granting temporary permission for the erection of a single storey extension to shop.	Approved – 04/03/1997
HGY/1997/0879	Display of advertising panel comprising 2 sponsor panels and a scoreboard screen.	Approved – 08/07/1997
HGY/1998/0923	Erection of five storey office block above existing single storey ticket office block.	Approved – 15/12/1998
HGY/1999/0810	Installation of illuminated hanging sign beneath proposed entrance canopy.	Approved – 03/08/1999
HGY/1999/0812	Installation of new ramped entrance to west stand with balustrade and metal canopy over.	Approved – 03/08/1999
HGY/2000/0574	Redevelopment of the existing east stand to form a new three tier stand with increased capacity and improved spectator facilities. Consultation letter re details of traffic report, landscaped/streetscape improvements, applicants planning statement, report on TV reception.	No decision*
HGY/2001/0289	Erection of 6 x mounted antennae, associated equipment housing cabinets, single shark fin antenna, and microwave dishes on the existing roof structure of the THFC south stand, Park Lane, N17	Approved – 13/03/2001
HGY/2003/1230	Use of site for parking of 246 cars and erection of a single storey building for use as temporary members club for a period of 5 years	Withdrawn – 06/08/2003
HGY/2003/1391	Use of site for parking of 46 cars and erection of a single storey building for use as temporary members club for a period of 5 years	Approved – 16/08/2003
HGY/2007/1568	Laying out of former ball court as car park and hardstanding with	Approved –

	associated fencing.	14/09/2007
HGY/2009/0296	Continued use of land as a car park for 46 cars and the retention of a single storey building for use as a member's club office for a further temporary period of three years.	Approved – 07/04/2009
HGY/2009/2000	Demolition and comprehensive redevelopment of a stadium (Class D2) with hotel (Class C1), retail (Class A1 and or A2 and or A3 and or A4 and or A5) museum (Class D1), offices (Class B1) and housing (Class C3); together with associated facilities including the construction of new and altered roads, footways, public and private open spaces, landscaping and retailed works.	Withdrawn – 20/05/2010
HGY/2009/2001	Conservation Area Consent for demolition of 734-740, 742, 744a, 746, 748, 750, 752s, 752b, 752c, 754-766, 768-772, 776, and 778-788 High Road N17, Paxton Hall, Paxton Road, London N17, 2-6 Northumberland Park, London N17 and any other buildings and structures within the curtilage of these buildings on land bordered by Northumberland Park London N17 to the north, High Road London N17 to the west, Park Lane London N17 to the south and Worcester Avenue London to the east within the North Tottenham Conservation Area in conjunction with the comprehensive redevelopment of adjoining land for a stadium with hotel, retail, museum, offices and housing together with associated facilities including the construction of new and altered roads, footways, public and private open spaces, landscaping and related works.	Withdrawn – 20/05/2010
HGY/2009/2002	Listed Building Consent for demolition in conjunction with the comprehensive redevelopment of adjoining land for a stadium with hotel, retail, museum, offices and housing together with associated facilities including the construction of new and altered roads, footways, public and private open spaces, landscaping and related works.	Withdrawn – 20/05/2010
HGY/2009/2003	Listed Building Consent for demolition in conjunction with the comprehensive redevelopment of adjoining land for a stadium with hotel, retail, museum, offices and housing together with associated facilities including the construction of new and altered roads, footways, public and private open spaces, landscaping and other related works.	Withdrawn – 20/05/2010
** No reference	Listed Building Consent for alterations in conjunction with the comprehensive redevelopment of adjoining land for a stadium with hotel, retail, museum, offices and housing together with associated facilities including the construction of new and altered roads, footways, public and private open spaces, landscaping and other related works.	Withdrawn – 15/02/2010
** No reference	Listed Building Consent for the making of repairs in conjunction with the comprehensive redevelopment of adjoining land for a stadium with hotel, retail, museum, offices and housing together with associated facilities including the construction of new and altered roads, footways, public and private open spaces, landscaping and other related works.	Withdrawn – 15/02/2010

^{*}Members resolved to grant planning permission on 24/012/2001 subject to the signing of a S106 agreement. This agreement was never signed therefore no decision was ever issued.

 $^{^{\}star\star}$ Applications were withdrawn before they were validated by the Council.

Planning History – Land To The North of the Stadium

Northumberland Park

Planning Reference Number	Address	Description of Development	Decision/Date
OLD/1949/0490	12-50 Northumberland Park N17	Retention and use of buildings for garaging motor cars and vans, erected under temporary consent now expired.	Approved – 09/05/1949
OLD/1950/0438	12-50 Northumberland Park N17	Retention and use of temporary building to house generator. (Erected under temporary consent now expired).	Approved – 11/01/1950
OLD/1951/0377	6-8 Northumberland Park N17	The continuation of the use of the premises for engineering, including welding and of the land for storage purposes.	Approved – 14/02/1951
OLD/1952/0391	6-8 Northumberland Park N17	The erection and use of extension for light industrial purposes on land at rear, removal of existing assembly and spraying shops and alterations to forecourt and entrance from Northumberland Park.	Approved – 03/09/1952
OLD/1953/0428	12-50 Northumberland Park N17	Erection of administrative & drawing offices.	Approved – 07/01/1953
OLD/1953/0430	6-8 Northumberland Park N17	The retention of industrial and storage buildings.	Approved – 07/01/1953
OLD/1963/0655	6-8 Northumberland Park N17	Rear of Erection of building for case harding metals.	Approved – 05/11/1963
OLD/1965/0696	6-8 Northumberland Park N17	Erection of building for use as machine shop for general engineering business.	Approved – 09/12/1965
OLD/1967/0661	12-50 Northumberland Park N17	Extension to existing factory.	Approved – 23/11/1967
OLD/1967/0667	6-8 Northumberland Park N17	Erection of 2 storey building for use as machine shop.	Approved – 05/04/1967
OLD/1968/0673	12-50 Northumberland Park N17	Extension to existing factory.	Approved – 06/05/1968
OLD/1975/0976	6-8 Northumberland Park N17	Erection of two storey extension to workshop building to providing storage on ground floor and offices on first floor.	Approved – 02/06/1975
OLD/1979/1030	Don Works 10 Northumberland Park N17	Erection of workshop for light engineering purpose & demolition of existing timber stone and part of shed erection of larger store.	Approved – 30/07/1979
OLD/1987/1449	12-48 Northumberland Park London N17 0TX London	Change of use of up to 50% of premises to warehouse use.	Approved – 28/09/1987
OLD1987/1450	12-48 Northumberland Park London N17 0TX London	Subdivision into a industrial units, provision of ancillary parking and loading areas. Alterations to elevations.	Approved – 07/05/1987
OLD/1987/1451	12-48 Northumberland Park London N17 0TX London	Sub division of former unit 9 into 2 units.	Approved – 28/09/1987
OLD/1987/1453	Benjamin Oswald Removals 6-8	Existing entrance to be divided into two separate entrance.	Approved – 03/03/1987

	Newthern bendered Deale	T	
	Northumberland Park London N17 0TX London		
OLD/1987/1454	10 Northumberland Park London N17 0TX London	Erection of single storey building for use as maintenance workshop and store, provision of two car parking spaces and loading apron, and demolition of existing open sided store buildings.	Approved – 12/01/1987
OLD/1988/1405	12-48 Northumberland Park London N17 0TX London	Subdivision of unit three into 3 small industrial units.	Approved – 28/09/1988
OLD/1989/1464	Don Works 10 Northumberland Park N17	Demolition of existing industrial buildings and erection of new industrial and warehousing buildings to be used as retail nursery unit (scheme B).	Approved – 02/05/1989
OLD/1989/1465	Don Works 10 Northumberland Park N17	Demolition of existing industrial building and erection of new industrial and warehouse buildings. (Scheme A)	Approved – 02/05/1989
HGY/1989/0073	Unit 4 12 - 28 Northumberland Park London N17 London	Erection of single storey industrial unit.	Approved – 07/11/1989
HGY/1991/0838	Unit 5 Northumberland Park Industrial Estate Willoughby Lane London N17	Subdivision of existing industrial unit to form 2 separate units to be used for auto electronics and car valeting.	Approved – 01/10/1991
HGY/1997/0182	10 Northumberland Park London N17 0TX London	Change of use of premises from industrial to a community centre for the elderly and disabled with ancillary use as a community sports hall.	Refused – 15/04/1997
HGY/1998/0847	2- 6 Northumberland Park London N17 0TX	Clearance of site to form transport yard. Improved access to the site, including widened crossover and new gates.	Approved – 13/10/1998
HGY/1998/0897	2-6 Northumberland Park London N17 0TX	Demolition of boundary wall to No.4 Northumberland Park to create wider access and crossover to the site.	Approved – 13/10/1998
HGY/1999/0024	54 Northumberland Park London N17 0TX London	Change of use of existing property from (C3 Use) to D1 (non - residential institution).	Approved – 09/03/1999
HGY/1999/0466	2- 6 Northumberland Park London N17 0TX	Installation of new metal gates.	Pending
HGY/2000/0185	2- 6 Northumberland Park London N17 0TX London	Alteration to building to allow use as office, erection of temporary industrial storage sheds.	Approved – 24/05/2000
HGY/2001/0454	Unit 1, 12 – 48 Northumberland Park N17 0TX London	Erection of ground and first floor extensions to existing industrial buildings.	Approved – 10/05/2001
HGY/2001/1384	8 Northumberland Park N17 0TX London	Extension to existing garage building.	Approved – 06/11/2001
HGY/2002/1056	Land adjacent Unit 9, 14 - 18 Northumberland Park London N17	Construction of new flat roof and enclosure of existing yard and use as B8 (storage & distribution).	Refused – 10/09/2002
HGY/2004/1520	Unit 3, 8 Northumberland Park London N17 0TX London	Alterations to roof including raising of roof line and change of design.	Approved – 24/08/2004

HGY/2006/0737	Unit 5, 12 – 48	Change of use of premises from	Withdrawn –
	Northumberland Park	warehouse/factory to members only	23/08/2006
	N17 0TX London	snooker club with sale of alcohol.	
HGY/2006/1303	Unit 5, 12 - 48	Change of use of first floor of premises	Refused –
	Northumberland Park	from warehouse/factory to members	22/08/2006
	London N17 London	only snooker club with sale of alcohol.	
HGY/2007/1873	Rear of 2 - 6	Demolition of temporary structures	Refused –
	Northumberland Park	and erection of a 4 storey building	16/10/2007
	London N17 0TX	comprising 890sqm of B1 office space,	
	London	and nine flats consisting of 6 x two bed	
		units and 3 x four bed units.	

Paxton Road

Planning Reference Number	Address	Description of Development	Decision/Date
OLD/1953/0456	Messrs Edward Barber and Co. Ltd. Paxton Road N17	Use of land on the east side of Barber and Co.'s premises, for industrial purposes.	Approved – 14/05/1953
OLD/1954/0464	1-5 Paxton Road N17	Erection of 2 storey extension at rear use as storeroom & lavortory.	Approved – 09/02/1954
OLD/1956/0569	Messrs Edward Barber and Co. Ltd. Paxton Road N17	Erection and use of garage and store buildings.	Approved – 01/02/1956
OLD/1956/0570	Messrs Edward Barber and Co. Ltd. Paxton Road N17	Erection and use of a covered way.	Approved – 05/03/1956
OLD/1956/0571	Paxton Works Paxton Road N17	The change of use of an existing factory building to the manufacture of wooden packing cases.	Refused – 05/10/1956
OLD/1957/0508	Paxton Works Paxton Road N17	The erection of an open-sided store to provide protection for timber (Used for manufacture of packing cases).	Approved – 01/11/1957
OLD/1957/0509	1-5 Paxton Road N17	Conversion of existing premises to form a garage on the ground floor with residential.	Refused – 13/03/1957
OLD/1958/0498	1-5 Paxton Road N17	Erection and use of private garages with residential accommodation over.	Approved – 11/03/1958
OLD/1960/0787	Messrs Edward Barber and Co. Ltd. Paxton Road N17	Extension to factory.	Approved – 04/11/1960
OLD/1961/0808	Messrs Edward Barber and Co. Ltd. Paxton Road N17	Extension of the east side of existing buildings.	Approved – 22/03/1961
OLD/1961/0809	Paxton Works Paxton Road N17	The erection and display of an illuminated fascia sign.	Approved – 13/09/1961
OLD/1964/0805	Messrs Edward Barber and Co. Ltd. Paxton Road N17	Erection of lean-to structure for the storage of machinery.	Approved – 02/10/1964
OLD/1966/0698	Paxton Works Paxton Road N17	Replacement of factory demolished by fire.	Refused – 20/06/1966
OLD/1966/0699	Paxton Works Paxton Road N17	Rebuilding, printing and bookbinding works after destruction by fire. (Completed April 1967)	Approved – 17/10/1966
OLD/1967/0693	Messrs Edward Barber and Co. Ltd. Paxton Road N17	Erection of extension to offices.	Approved – 14/06/1967
OLD/1967/0694	Messrs Edward Barber and Co. Ltd. Paxton Road N17	Details of extension to offices.	Approved – 01/08/1967
OLD/1968/0719	Messrs Edward	Formation of access to car park from	Approved –

	Barber and Co. Ltd. Paxton Road N17	Worcester Avenue.	20/09/1968
OLD/1970/0923	31 Paxton Road N17	Erection of single storey extension.	Approved – 20/01/1970
OLD/1973/1427	Paxton Road N17	Formation of ballroom & restaurant under existing ball court & conversion of printing works into caretakers flat and ancillary restaurant rooms.	Approved – 11/07/1973
OLD/1974/1250	1-7 Paxton Road & Crown Road N17	Expansion of industrial estate.	Approved – 12/02/1974
OLD/1975/1047	1-7 Paxton Road & Crown Road N17	Erection of a single storey factory building for light industrial use approx 6,000 sq. ft. floor area.	Approved – 04/07/1975
OLD/1975/1048	1-7 Paxton Road & Crown Road N17	Erection of a single storey religious meeting hall and ancillary accommodation.	Approved – 22/12/1975
OLD/1976/1059	1-7 Paxton Road & Crown Road N17	Erection of a single storey factory building for eight industrial use to connect up to existing factory building pairing surrounding area incorporating a garage for 2 vehicles and parking space for 7 cars. (Details).	Approved – 31/03/1976
OLD/1977/1038	Paxton Road & Crown Road N17	Use of land for vehicular parking.	Approved – 14/04/1977
OLD/1977/1039	1-5 Paxton Road N17	Change of use from residential to commercial.	Approved – 20/01/1977
OLD/1979/1094	Paxton Road N17	Enclosure of existing ground floor storage space.	Approved – 08/08/1979
OLD/1988/1488	Edward Barber & Co Ltd Paxton Road London N17 0BS London	Erection of single storey office extension.	Approved – 20/06/1988
HGY/1990/0776	74 Paxton Road London N17 London	Retention of 2 existing self-contained flats.	Refused – 20/08/1990
HGY/1991/0337	7 17 Paxton Road London N17 London	Reconstruction of Kingdom Hall place of worship.	Approved – 12/08/1991
HGY/1992/0924	Paxton Hall Paxton Road London N17 London	Change of use from Salvation Army Hall to mail order merchandising (Class B1/B8).	Approved – 29/09/1992
HGY/1994/0167	Edward Barber Factory Paxton Road London N17 London	Alterations to single storey toilet accommodation. Formation of first floor office extension.	Approved – 29/03/1994
HGY/1994/0432	Kingdon Hall 7 - 17 Paxton Road London N17 London	Enlargement of building by erection of 2 storey side extension and additional first floor. External alterations.	Approved – 28/06/1994
HGY/1995/1421	5 Paxton Road	Use of premises for A3 (Restaurant) use (Lawful Development Certificate – Existing).	Withdrawn – 20/12/1995
HGY/1998/0406	Kingdom Hall Of Jehovah's Witnesses Paxton Road London N17	Refurbishment works including blocking up of windows and installation of airhandling system.	Approved – 09/06/1998
HGY/1999/0319	29 – 31 Paxton Road	Demolition of existing building and rebuilding of ½ storey workshop building with ancillary office.	Approved – 11/05/1999

HGY/2003/0064	Corner Of Paxton Road & High Road London N17	Display of externally illuminated advertisement hoarding.	Approved – 11/03/2003
HGY/2003/1230	Junction Worcester Av and Paxton Road.	Use of site for parking of 246 cars and erection of a single storey building for use as temporary members club for a period of 5 years.	Withdrawn – 06/08/2003
HGY/2003/1391	Junction Worcester Av and Paxton Road.	Use of site for parking of 46 cars and erection of a single storey building for use as temporary members club for a period of 5 years.	Approved – 16/08/2003
HGY/2003/1451	Site Junction Worcester Avenue And Paxton Road London N17	Display of non illuminated vertical banner signs.	Approved – 16/09/2003
HGY/2004/0133	29 - 31 Paxton Road London N17 London	Approval Of Details pursuant to Condition 3 (materials) attached to planning application ref HGY/056296.	Approved – 03/02/2004
HGY/2005/1105	1-5 Paxton Road London N17	Outline planning application for the demolition of existing building and erection of 3 storey mixed use development with retail space at ground floor level and 4 x 2 bed and 4 x 1 bed dwellings at first and second floor level.	Refused – 22/09/2005
HGY/2006/0123	1-5 Paxton Road London N17 London	Outline planning application for the demolition of existing building and erection of three storey mixed use development with commercial units on ground floor and ancillary office space at first and second floor levels.	Refused – 0609/2006
HGY/2006/2363	Paxton Hall, Paxton Road Tottenham London N17 0BS	Conservation Area Consent for demolition of Paxton Hall to facilitate operational enhancements for Tottenham Hotspur Football Club.	Withdrawn
HGY/2006/2484	Car Park, Former Edwin Barber Factory, Paxton Road Tottenham London N17	Erection of single storey portakabin and freestanding external canopy.	Approved – 01/02/2006
HGY/2007/0159	Former Edwin Barber Factory Paxton Road	Display of non-illuminated advertising hoarding.	Approved – 27/02/2007
HGY/2009/0296	Junction Worcester Av and Paxton Road.	Use of land as a car park for 46 cars and the retention of a single storey building for use as a member's club office for a further temporary period of three years.	Approved – 07/04/2009

740 High Road

Planning Application Reference Number	Proposal	Date/Type of Decision
OLD/1950/0256	Erection & display of a neon sign.	Approved – 14/06/1950
OLD/1953/0241	Alterations to boiler house & lavatory accommodation & roofing in part of yard.	Approved – 04/11/1953
OLD/1984/0606	Demolition of existing light industrial building + change of use of land to car parking.	Approved – 01/02/1984
OLD/1989/0624	Erection and display of 1x96 sheet and 3x48 sheet advertisement loadings.	Approved – 25/07/1989
HGY/1990/0299	Display of 1 x 96 sheet, 2 x 48 sheet and 1 x 16 sheet advertisement hoardings (revisions to existing display).	Approved – 24/04/1990
HGY/1992/1191	Erection and display of advertisement display panels.	Withdrawn – 10/04/1992

742 High Road

Planning Application Reference	Proposal	Date/Type of
Number		Decision
HGY/2003/0066	Display of externally illuminated	Approved –
	advertisement hoarding.	11/03/2003

744 High Road

Planning Application Reference Number	Proposal	Date/Type of Decision
OLD/1961/0371	Use of premises as funeral home (undertakers).	Approved – 15/03/1961
OLD/1964/0352	Erection and display of an illuminated sign.	Approved – 24/09/1964
OLD/1966/0601	Change of use of second floor room from residential accommodation to offices.	Refused – 05/01/1966
OLD/1967/0591	Erection of wooden hut on forecourt for use as sales kiosk.	Refused – 01/08/1967
OLD/1972/0468	Erection of single storey building at rear to be used a club for and lounge.	Approved – 14/07/1972
OLD/1978/0484	Use of second floor as a club.	Approved – 25/05/1978
OLD/9999/2675	Renovation of listed grade II building in conjunction with sports centre redevelopment.	No Decision
OLD/9999/2676	Listed building consent for rebuilding of front boundary walls.	No Decision
HGY/1989/1160	Display of externally illuminated fascia sign (listed building consent).	Approved – 13/05/1990
HGY/1989/1162	Display of externally illuminated fascia sign.	Approved – 13/05/1990
HGY/2000/0987	Rebuilding of front boundary wall.	Approved – 18/08/2000
HGY/2000/1001	Listed Building Consent for rebuilding of front boundary wall.	Approved – 18/08/2000

744a High Road

Planning Application Reference Number	Proposal	Date/Type of Decision
HGY/1989/1013	Installation of new shop front (retention of unauthorised works).	Refused – 13/07/1990
HGY/2008/0301	Retention of 1 x internally illuminated advertising hoarding.	Refused – 27/03/2008

750 High Road

Planning Application Reference Number	Proposal	Date/Type of Decision
OLD/1960/0338	Erection & display of illuminated swing sign.	Approved – 14/09/1960
OLD/1961/0373	Erection & display of illuminated box sign.	Approved – 21/08/1961
OLD/1962/0340	Erection & display of illuminated sign.	Approved – 11/01/1962
OLD/1964/0355	Alterations to side elevation the installation of tea bar.	Approved – 08/10/1964
OLD/1970/0436	Display of two illuminated box signs, one illuminated board sign and one illuminated cube sign.	Approved – 07/01/1970
OLD/1973/0552	Erection of extension to rear of public house.	Approved – 19/10/1973
OLD/1974/0547	Display of illuminated fascia sign illuminated projecting box sign.	Approved – 13/05/1974
OLD/1988/0602	Alterations to public house/night club.	Approved – 21/01/1988
OLD/1988/0603	Display & illuminated fascia sign and amenity boards.	Approved – 29/08/1988
HGY/1998/0518	Installation of illuminated signs.	Approved – 07/07/1998
HGY/2003/1340	Alterations to ground floor fenestration.	Approved – 23/09/2003

754 - 758 High Road

Planning Application Reference Number	Proposal	Date/Type of Decision
OLD/1972/0469	Self-containing of 3 maisonettes and erection of external staircase at rear.	Approved – 26/07/1972
OLD/1972/0470	Self-containing of 3 maisonettes and erection of external staircase at rear.	Approved – 26/07/1972
OLD/1968/0589	Use of ground floor shops as an amusement arcade.	Refused – 05/02/1968
OLD/1968/0590	Use of ground floor shops as an amusement arcade.	Refused – 05/02/1968
OLD/1977/0931	Self-containing of 3 maisonettes and erection of external staircase at rear.	Withdrawn – 27/07/1977
OLD/1977/0932	Self-containing of 3 maisonettes and erection of external staircase at rear.	Withdrawn – 27/07/1977
HGY/1991/1076	Erection of single storey building to the rear for	Approved –

	storage purposes.	02/12/1991
HGY/1996/1068	Change of use of the ground floor from retail to	Approved –
	office use	24/09/1996

760 High Road

Planning Application Reference Number	Proposal	Date/Type of Decision
OLD/1966/0346	Erection and display of illuminated fascia sign.	Approved – 15/08/1966
OLD/1971/0429	Change of use of ground floor from laundrette to fried fish shop & restaurant.	Approved – 28/10/1971
OLD/1972/0471	Display of illuminated projecting box sign.	Approved – 02/05/1972
OLD/1972/0472	Construction of single storey extension and covered way.	Approved – 04/10/1972
HGY/1991/1082	Installation of new shop front.	Withdrawn – 23/12/1991

Outside 762 High Road

Planning Application Reference Number	Proposal	Date/Type of Decision
HGY/2007/1923	Display of 1 x internally illuminated poster display sign on BT payphone kiosk	Refused – 06/11/2007
HGY/2007/2025	Replacement of BT payphone kiosk.	Refused – 08/11/2007
HGY/2009/0735	Display of 1 x freestanding illuminated advertising panel and public payphone attached to the reverse side of the panel.	Pending Decision

No.766 High Road

Planning Application Reference Number	Proposal	Date/Type of Decision
OLD/1956/0289	Proposed modification of advertisement sites on the flank wall.	Approved – 15/03/1956
OLD/1956/0290	Use of ground floor premises for car sales and car hire (Upper part residential).	Approved – 10/04/1956
OLD/1956/0291	Use of ground floor premises for a jobbing printer (With office and display window).	Approved – 14/06/1956
OLD/1957/0266	Installation of new shop front.	Approved – 27/06/1957
OLD/1957/0438	Use of upper floor as showrooms, offices and stockrooms (In connection with the retail furnishers' business in the ground floor shop).	Refused – 07/10/1957
OLD/1963/0321	Change of use of ground floor shop premises from a retail Furniture shop to an Estate Agents Office.	Approved – 15/02/1963
OLD/1966/0518	Determination use of ground floor premises for retail sale of tyres, batteries and motor accessories and tyre service in rear covered yard and garage.	Not Required – 19/12/1966
OLD/1977/0471	Change of use to sandwich bar.	Approved –

		18/11/1977
OLD/1979/0484	Installation of new shop front.	Approved –
		08/08/1979
HGY/1989/0467	Installation of new shop front.	Approved –
		12/02/1990
HGY/1991/0336	Display of illuminated shop fascia signs.	Approved –
		17/06/1991

774High Road

Planning Application Reference Number	Proposal	Date/Type of Decision
OLD/1959/0267	Conversion of Doctor's residence for use as a dairy distribution depot, offices, & flat on the upper floor.	Approved – 08/08/1959
OLD/1959/0268	Conversion of Doctor's residence for use as a dairy distribution depot, offices, & flat on the upper floor.	Approved – 30/11/1959
OLD/1961/0376	Erection of cover to yard space for the loading & unloading of vehicles.	Approved – 15/02/1961
OLD/1961/0377	Installation of a milk vending machine.	Approved – 31/05/1961
OLD/1964/0356	Erection of cold room & extension of covered way.	Approved – 28/07/1964
OLD/1965/0317	Proposed cold room, egg & butter store & extension to covered way.	Approved – 14/10/1965
OLD/1984/0612	Use for embroidery and dress manufacturing.	Approved – 17/01/1984
OLD/1985/0553	Change of use from offices and depot to funeral shop and administrative offices and construction of storage and workshop areas.	Approved – 15/04/1985
OLD/1985/0554	Listed building consent for alterations including relocation of partitions, external renovations and landscaping of front garden.	Approved – 22/10/1985
OLD/9999/0384	Proposed builders yard & offices.	Withdrawn
OLD/9999/2701	Display of externally illuminated sign.	No Decision
OLD/9999/2702	Display of externally illuminated fascia sign (Listed Building Consent).	No Decision

776 High Road

Plan/fiମନ୍ତି କ୍ରିମନ୍ତି ନିର୍ମ୍ଦନ Aspertation Reference Number	Piapasaf illuminated pole sign and illuminated fascia sign.	Danepryse of Dadis/Rogs
OLD/1964/0226	Eरामाण्यां कार्यातम् । हार्यातम् । हार्या	Approved = 22/09/1992
OLD/1999/0545	Piselaunos illumieates fassiary ismilanganopy.	Refi+60ed - 03/05/1969
OLD/1936/0252	Pire lay ନର୍ମ ବ୍ରୀଷ୍ଟର ଆନ୍ତର କ୍ରେମ୍ବର ଆନ୍ତର କ୍ରେମ୍ବର ଆନ୍ତର କ୍ରମ୍ବର ହେଲି ହେଲି । mounted on flood light pole.	Approved = 98/09/1934
OLD/1966/0527	एडांन्सीर्वाक्तिवर्गं क्रान्स्यान्य क्रिक्सिन्य क्रिक	Approved = 42/02/1966
OLD/1966/0528	Display of open farlsport sign de existing exporany pole signilary offices and workshop; and the installation of a	Approved = 28/08/1988
OLD/1976/0467	Desplay of vices to the store enamelled metal letters at	Approved –

	1st floor level.	30/04/1976
OLD/9999/0385	Display of illuminated fascia sign on canopy.	Withdrawn
OLD/9999/2703	Display of internally illuminated advertisement signage including 5.8m high totem sign fascia and related	No Decision
	signage.	
HGY/1989/1057	Alterations to existing petrol filling station including installation of new shop front to existing sales building	Approved – 21/12/1989
	and extension to existing canopy.	
HGY/1993/1277	Display of internally illuminated advert signs and 4.1 metres high free standing sign and a 5.2 metres totem sign.	Approved – 25/01/1993
HGY/1994/1533	Display of internally illuminated signage, fascia signs and pole sign	Approved – 07/03/1995
HGY/1994/1542	Redevelopment of petrol filling station including new pumps, canopy, shop, car wash and jet wash, alterations to existing accesses.	Approved – 07/03/1995
HGY/1998/0152	Change of use of existing warehouse building to car repair workshop and garage, including MOT testing.	Approved – 14/04/1998
HGY/1998/1475	Installation of body shop facilities including spray booth.	Approved – 15/12/1998
HGY/2004/1591	Decommissioning of existing petrol filling station and change of use of existing kiosk to retail (A1).	Approved – 24/08/2004
HGY/2004/1607	Display of non-illuminated shop fascia and canopy-edge fascia signage.	Approved – 24/08/2004

782 High Road

Planning Application Reference Number	Proposal	Date/Type of Decision
OLD/1986/0566	No. 782 + Rear of 1 Wingate Trading Estate. Use of	Approved –
	existing void premises for North Tottenham Housing Area Office.	14/02/1986
OLD/1986/0568	Use of vacant factory premises for North Tottenham	Approved –
	Housing Area Offices.	14/02/1986
HGY/2000/1641	Erection of a single storey rear extension with flat roof.	Approved –
		27/12/2000

784 - 788 High Road

Planning Application Reference Number	Proposal	Date/Type of Decision
HGY/1996/1153	Erection of Inter-Phone payphone kiosk (Part 24 Determination)	Approved – 22/10/1996
HGY/2000/1226	Display of non-illuminated advertisement on 1st floor level of front elevation.	Refused, 24/10/2000
HGY/2002/0638	Erection of new 1000 mm high black iron fencing to front terrace area to divide terrace from High Road pavement.	Approved – 03/07/2002
HGY/2005/1795	Alterations to elevations including changes to fenestration and doors and provision of 1 x condenser unit.	Approved – 22/11/2005
HGY/2007/0573	London Alterations to elevations including changes to fenestration and doors and provision of 1 x condenser unit.	Approved – 08/05/2007

796 High Road

Planning Application Reference Number	Proposal	Date/Type of Decision
HGY/1998/1560	(Listed Building Consent). Internal alterations to convert building to form 5 self contained flats. Demolition of rear extensions. Re-instatement of rear elevation.	Approved – 14/09/1999
HGY/1998/1561	Conversion of existing premises to form 5 self contained flats. Construction of 3 x 2 bedroom mews units in place of garage / workshop to rear of premises.	Approved – 14/09/1999
HGY/2000/0151	Change of use and conversion of property into an hostel for the homeless.	Refused – 01/06/2000
HGY/2000/0152	Erection of 2 No live in/ work units (coach house) to rear of property.	Withdrawn – 15/02/2000
HGY/2000/0153	Removal of rear ground floor extension, internal alterations to form new bathrooms, kitchens, partitions, new doors, rear wall, new light wells external finishes of white painted render.	Refused – 01/06/2000
HGY/2000/0205	Listed Building Consent for works to create 2 no. live, work units in coach house rear yard of listed building.	Withdrawn – 19/07/2001
HGY/2000/0717	Approval Of Details pursuant to Conditions 5, 6, 9, 11 & 12 attached to planning permission HGY55878 regarding ductwork, plumbing on external faces, materials and finishes of windows, hard and soft landscaping, and dustbin enclosure also minor amendments to approved scheme.	Approved – 11/05/2001
HGY/2005/2243	Erection of 4 x 2 storey one bed live/work units.	Refused – 31/01/2006

806 High Road

Planning Application Reference Number	Proposal	Date/Type of Decision
OLD/1983/0581	Use of part of ground floor as retail shop for the sale	Approved –

	of books and stationery.	15/02/1983	
OLD/1983/0582	Use of part of ground floor as retail shop for the sale of books and stationery.	Approved – 15/02/1983	
OLD/1988/0610	Change of use from existing light industrial to class 2A for use as an industrial employment agency.	Approved 11/02/1988	-
OLD/1988/0611	Change of use from existing light industrial to class 2A for use as an industrial employment agency.	Approved 11/02/1988	-
OLD/1988/0612	Change of use from storage to retail shop.	Approved – 13/09/1988	
OLD/1988/0613	Change of use from storage to retail shop.	Approved – 13/09/1988	
HGY/1989/1327	Change of use of ground floor from retail (A1) to financial services (A2).	Approved – 02/03/1990	
HGY/1992/0022	Change of use of part of ground floor from office to minicab office.	Approved – 13/04/1992	
HGY/1997/1774	Alterations to first and second floors. Formation of 4 x 1 bedroom self-contained flats on the first	Approved – 03/02/1998	
HGY/2001/0356	Conversion of property into 4 x 1 bed houses with off street parking for 4 cars.	Refused – 24/04/2001	

810 High Road

Planning Application Reference Number	Proposal	Date/Type of Decision
HGY/1992/0934	Demolition of two shop units to the front of the site. Demolition of rear wc extension. Opening up coach arch access. Restoration of building for offices (class A2 and B1).	Approved – 22/12/1992
HGY/1992/0936	Demolition of two shop units to the front of site. Demolition of rear wc extension. Opening up coach arch access. Restoration of building for offices (Class A2 and B1).	Approved – 22/12/1992
HGY/2007/0203	Alterations to front elevation of 810 and 812 High Road. Works to include demolition of the front single storey shop units, construction of boundary wall and railings and repaving of front courtyard. Restoration of original frontage, reconstruction of original dormer windows to front and rear and replacement of fenestration. Change of use to only residential.	Approved – 14/03/2007
HGY/2007/0204	Listed Building Consent for alterations to front elevation of 810 and 812 High Road. Works to include demolition of the front single storey shop units, construction of boundary wall and railings and repaving of front courtyard. Restoration of original frontage, reconstruction of original dormer windows to front and rear and replacement of fenestration. Change of use to only residential.	Approved – 14/03/2007
HGY/2008/0122	Listed Building Consent for change of use of property to residential units only, comprising 1 x 2 bed and 1 x 3 bed houses.	Approved – 21/02/2008
HGY/2008/0123	Change of use of property to residential units only, comprising 1 x 2 bed and 1 x 3 bed houses.	Approved – 21/02/2008
HGY/2009/0341	Approval Of Details pursuant to Condition 4 (Method	Approved –

Page 107

Statement), Condition 8a (Glazed Screen And Gates), Condition 8d (Railings / gates), Condition 8d (Paint Finishes) attached to planning permission reference	11/03/2009
HGY/2007/0203.	

810 - 812 High Road

Planning Application Reference Number	Proposal	Date/Type of Decision
OLD/1956/0296	Erection and use of two additional garages.	Approved – 04/01/1956
OLD/1958/0216	Rebuilding of shop destroyed by enemy action.	Approved – 08/07/1958
OLD/1959/0275	Rebuilding shop - (Details).	Approved – 09/03/1959
OLD/1967/0334	Erection of two garages.	Approved – 26/09/1967
OLD/1970/0441	Display of illuminated projecting box sign.	Approved – 10/04/1970
OLD/1970/0442	Display illuminated fascia sign.	Approved – 07/05/1970
OLD/1979/0858	Display of projecting sign.	Refused – 27/09/1979
OLD/1983/0584	Change of use of basement and ground floor to enlarge the adjoining branch of Barclays Bank and use of land to the rear for bank car park.	Approved – 07/03/1983

Appendix 2

Consultation Responses

Stakeholders Comments

No.	Stakeholder	Contact Officer	Issue raised	Officer Comment
-	Thames Water	Development Planning Department	Surface water drainage: It is the responsibility of the developer to make proper provision for drainage to ground, water courses or a suitable sewer.	Full comment will be included as an informative within the planning application.
			Water: The existing water supply infrastructure has insufficient capacity to meet the additional demands for the development; TW suggest a condition	The suggested condition will be applied to the planning application.
0	Network Rail	Mike Smith	Network Rail does not object to the scheme in principle. Due to the increased capacity of the stadium, erection of residential properties and construction of a hotel will clearly impact upon White Hart Lane, Northumberland Park, Seven Sisters, Bruce Grove and Tottenham Hale railway stations, contributions to improve facilities at these railway stations will therefore make the scheme	A contribution towards the improvement of the railways will be sought within the Section 106 agreement.
ო	Natural England	Lisa Walduck	Do not have detailed comments other than LBH should secure the proposed ecological enhancements detailed in paragraphs 7.4.40-7.4.47 of the ES through the use of a planning condition.	The suggested condition will be applied to the planning application.
4	Environment Agency	Karen Foster	They have no objection to the scheme in principle, provided 6 conditions specified are imposed on any planning permission granted.	The suggested conditions will be applied to the planning application.
2	LBH Commercial Environmental	Alison Bell	No objection to the scheme, provided 3 specified conditions related to each phase of the	The suggested conditions will be applied to the planning application.

are	uition Noted. or work the ace.	ne Noted. that that tty arts me and itten	These measures will incorporated within the detailed landscape design, which will must be conditioned should the application be approved.	Noted.	Noted.
development in regards to contaminated land are imposed on any planning permission granted.	We hope to see the redevelopment come to fruition with the delivery of a safe and secure asset to Haringey and its people. Whilst the stadium presents its own challenges, the proposed supermarket, public square and new homes for several hundred new residents is also a key concern and these will need careful design to work with the stadium but also function properly on the majority of days when no events are taking place.	We have already been consulted on the scheme over several months; we ask that this consultation continues throughout the life of the project so that all necessary crime prevention and public safety measures can be included and also specific parts can fully comply with Secured by Design scheme and the green guide. We would like to highlight the following points and ask that appropriate security standards are written into the planning permission should this be approved.	External concourse: The external concourse areas must be secured from intrusion by hostile vehicles, where this is not naturally obtained by existing buildings, there must be bollards or other suitable anti-vehicle barriers.	For the stairways to the podium we deem it appropriate for an air gap of 1.5m in each stair lane.	For the disabled vehicular access up to the
	Superintendent Chris Barclay				
Health	Metropolitan Police Service				
	ဖ				

	the Management Plan with regard to the vetting and screening of such vehicles. There should also be a rejection facility, therefore preventing congestion. We look forward to further consultation on issues such as lighting, planting and CCTV.	
	Residential: Would like the building to achieve Secured by Design certification.	Noted.
F & 0 0	There is a need to create defensible space at the front of the main block, as in our opinion the ownership of the green space is ambiguous and could be abused, particularly on match day.	Noted: this can be resolved when the reserved matters are submitted for approval.
F 12 (0) >	The vehicle ramps at each end of the residential block will need careful design and management since the change in level gives ample concealment which could be abused.	Noted; this can be resolved when the reserved matters are submitted for approval.
P L O W O	The interface between the north elevation of the residential block and the public square will need careful design; we wish to encourage activity in the square but not at the expense of disorder or congregation issues for future residents.	Noted; this can be resolved when the reserved matters are submitted for approval.
1 4 60	Hotel: Ask that window and door standards comply with Secured by Design.	Noted.
	Vehicular access to the hotel must be in keeping with the Traffic Management required elsewhere	Noted: this measure will be incorporated into the Management Plans for the site.

around the stadium and not a separate entitlement.	
North Building: The redesign has addressed some of the previous concerns.	Noted.
Careful management of the interface between corporate hospitality (sky bar) and the stadium via the bridge link may be necessary	This is a management issue for THFC.
Recommend the installation of an Automatic Number Plate Recognition CCTV system at the car park entrance to facilitate the management of vehicles using the car park.	This is a management issue for THFC.
Cycle Racks: Consideration should be given to the re-location of proposed cycle racks away from areas of high footfall and large areas of glazing.	An appropriate condition will be applied should the application be recommended for approval.
Stadium: Vehicle access: where vehicles are permitted onto the stadium footprint, an identifiable Vehicle Access Control points and use a double layer of automated controls to prevent unauthorised access by tailgating legitimate vehicles.	Noted: this is a matter for THFC to implement.
External toilet facilities: should be built accordingly as they are attached to the stadium. Should be included in the match day management plan with regards to security.	Noted.
Visiting Supporters podium: The podium and stairway at the visitor fan entrance should have fencing on all sides to prevent persons	Noted. An appropriate condition will be

being able to view those below them. This is will negate the likelihood of antisocial behaviour; 'out of sight, out of mind'.	applied to the application to ensure this designed in.
A solid high fence should also be located, should it be needed, to stop fans circulating between the north concourse and Worcester Avenue. This should be secure enough to prevent fans opening, seeing over and through it.	
Viewing platforms: With the raised elevation, the podiums are useful locations for club staff and police to view the crowds adjacent and below. To assist this, we have asked for viewing platforms to be built at either end of the podiums, and against the school walls in Worcester Avenue.	Noted. This will be incorporated into the detailed landscaping scheme.
Segregation line: it is important to have the ability to create a clear and safe divide between the home and away fans inside the stadium.	This is a management issue for THFC.
We would ask that a condition of the planning application is that the size and plan of the control room (as presented on 10 th Dec 2009) are not changed in any way without agreement by ourselves and the Safety Advisory Group.	Noted: This is an issue for THFC to comply with .
The cost of the requirements for the Emergency Services radio communication and coverage, CCTV, telephony and furniture is to be borne by the Club and at no cost the MPS.	Noted.
Parking: We require a minimum of 1 designated space adjacent to the ground floor police facility	This is a management issue for THFC.

	Noted.	Noted: an appropriate condition will be applied to the planning application.	Noted: MPS will consulted on the	Management Plan, Issues Taised are for THFC to implement.	Noted. This will be dealt with in the detailed landscaping scheme.
and a minimum of 3 designated spaces in the service yard.	We would like to see the Management Plan for the safe access and control of vehicles into the stadium parking areas on match and non-match days.	West Stand Drop Off Point: we ask that the planning application is conditioned so that this location is used only as the arrival and departure point for the team coaches.	Security: Would like to see the management plan for the safe and secure access of staff into the stadium and their movement within it. Would also like the see the management plan for the command and control of electronically operated external vehicle access points into the stadium and its environs.	Secondary Control Room: A suitable fallback location must be identified and equipped accordingly, should the primary room become unavailable. Its size, location and accessibility are important and must satisfy the needs of the Emergency Services and the Club Safety Department.	High Road: The paths between the retained historic buildings should be secured from vehicle bourne devices by appropriate fixed structures with a maximum distance as set by BSI PAS 68/69.

darkness and when the premises are closed. Worcester Avenue: With the relocation of fans to the north-east corner of the stadium via Worcester Avenue, we expect to see the regeneration and environmental improvements extended to include the residential area.	detailed landscaping scheme. Noted. This will be dealt with in the detailed landscaping scheme.
Parking: Where parking is required for television out-door broadcast vehicles, this must be identified and agreed within the application.	The television OBV's have been proposed
An area must be agreed with the LPA, Club and Police to park visiting supporter coaches. This area must be sufficient for a minimum of 50 coaches and must be managed by the Club as part of the stadium management plan.	match days within the application. Noted. An area for coach parking has been identified within the application; the Management Plan with agree its use.
CCTV: We will require comprehensive CCTV coverage throughout the public domain to facilitate the policing of match day and public events. The coverage should extend to the principal transport hubs associated with the ground and the stadium environs. Images should be fed to the stadium control room and Police facility on the ground floor.	Noted.
Lighting: We will require that street lighting conforms to Secured By Design standard of BS 5489. Good lighting is an excellent crime prevention tool with	Noted. This will be incorporated within the

detailed landscaping scheme.	Noted.		Noted.	Noted.
proven links to reduced crime both at night and during the day.	Traffic Management: This is to be managed by Contractors working on behalf of the Local Authority without any requirement for Police assistance. However, the over riding proviso will be where the security threat requires Police to assist or take over.	In addition of any other road closures or diversions; 1 – Worcester Avenue must be closed on match days to all traffic for a minimum of 2 hours before kick off until such a time as the Police Match Commander feels it safe to reopen. 2 – Park Lane, between the High Road and Vicarage Road must also be closed on match day to all traffic from a minimum of 1 hour before kickoff or until such a time that the Police Match Commander feels it safe to reopen.	Transport Strategy We would expect to be included in the development of the Transport Strategy, within which we would expect to see plans for the management of people to and from the transport hubs. The MPS do not see this an area for our responsibility as it falls outside our core responsibilities.	It is also important to obtain the views and approval of the British Transport Police and the Railway providers on the transport strategy. Conclusion

s) and Noted. This will be attached as a condition nning of the planning application.	kept	ential		s this Noted. Additional toilet will provided within the podium. and by
We expect the Club to sign a commercial agreement with the MPS under Section 25 Po Act 1996 (Provision of Special Police Services Section 106 Town and Country Planning Act and ask that it is a written condition of the plar application.	If permission is granted then we expect to be informed of any changes agreed with the loca authority and kept involved with the phased development through the Safety Advisory Committee or a similar agreed vehicle.	Is concerned regarding the design of the resic block – it appears as one solid block devoid or character.	It is the desire of the Council to have incorporainto the housing a foyer scheme for younger people.	Provision of toilets needs to be transformed as this has been a longstanding complaint of local residents. Consideration should be made to provide toilets at the stations, both bus, tube and rail. Provision and maintenance to be paid for by Spurs.
		Cllr John Bevan		
		Councillor for LBH		
	bect the Club to sign a commercial nent with the MPS under Section 25 Police 36 (Provision of Special Police Services) and 106 Town and Country Planning Act 1990, that it is a written condition of the planning tion.		We expect the Club to sign a commercial agreement with the MPS under Section 25 Police Act 1996 (Provision of Special Police Services) and Section 106 Town and Country Planning Act 1990, and ask that it is a written condition of the planning application. If permission is granted then we expect to be kept informed of any changes agreed with the local authority and kept involved with the phased development through the Safety Advisory Committee or a similar agreed vehicle. Committee or a similar agreed vehicle. Is concerned regarding the design of the residential block — it appears as one solid block devoid of character.	We expect the Club to sign a commercial agreement with the MPS under Section 25 Police Act 1996 (Provision of Special Police Services) and Section 106 Town and Country Planning Act 1990, and ask that it is a written condition of the planning application. If permission is granted then we expect to be kept informed of any changes agreed with the local authority and kept involved with the phased development through the Safety Advisory Committee or a similar agreed vehicle. Councillor for Cllr John Bevan Is concerned regarding the design of the residential block — it appears as one solid block devoid of character. It is the desire of the Council to have incorporated into the housing a foyer scheme for younger people.

			Brantwood Road, N17 – at this location parking is allowed on both side, which often brings traffic to a halt as 2 vehicles are unable to pass each other. Parking should be banned on one side; the opening of the supermarket will increase traffic therefore this should be resolved prior to it.	The traffic management of Brantwood Road is an issue which is outside of the current application.
			Concord House – Residents have expressed concern that due to the proximity of the building to the stadium, that action should be taken to reduce the impact of noise and dust. It has been suggested that the open entrance lobbies are enclosed with a double glazed unit to alleviate residents concerns.	Noted. An appropriate condition will be application to ensure that the impact on the local area from construction is minimised where possible.
			Garman Road – the road is mainly used by occupiers/customers of the adjacent industrial units; the current traffic situation is chaotic and is worse on match days. Please make the road oneway.	The traffic management of Garman Road is an issue which is outside of the current application.
			The Tottenham Hale – Tottenham Marshes cycle lane needs to be completely refurbished, including new lighting, if cycling to matches is to be encouraged.	Noted: Cycling provision will be dealt with through Section 278 works.
			Architects – it should be conditioned that the original architects for the planning application are tied into the project until completion. This is to ensure high standards within the application are implemented until final completion.	This is outside of the scope of a planning condition, and therefore can not be applied to the application.
ω.	Greater London Archaeology Advisory Service (Part of EH)	Kim Stabler	They have reviewed the archaeological assessment within the Environmental Statement which forms part of the application. It is not considered that any further work need be	The proposed condition and informative will be applied to the planning application.

	Noted.	Noted	Noted.	Noted.	Noted.	Noted.		Noted.
undertaken prior to determination of this planning application but that the archaeological position should be reserved by attaching a condition to any consent granted. One condition and one informative has been specified.	Strategic issues: The principle of the redevelopment of White Hart Lane is supported. It would stimulate regeneration, contribute to London's world city role, and accord with London Plan policies on sports facilities and hotels.	The new housing is welcomed and the likely amount of affordable housing is acceptable.	The application is acceptable in relation to access/equal opportunities and climate change, although further information is required.	The design of the new stadium and associated public realm is supported.	The retention and refurbishment of statutory and locally listed buildings previously proposed for demolition, and their full integration into the revised scheme, is particularly welcome and would overcome one of the principal concerns over the previous application.	Revisions have been made to the design of the supermarket and are supported.	Issues with scheme:	Play Space – the Mayor will require the detailed
	Giles Dolphin							
	Great London Authority							
	တ်							

	Noted.	Noted.	Noted.	Noted.		Noted.
scheme to meet the Mayors Spg 'Providing for Children's and Young Peoples' Play and Recreation'.	Housing Quality – The Major will require the detailed scheme to comply with his adopted Housing Design Guide.	Access - The Mayor welcomes the setting up of a consultative access group and requires that any subsequent reserved matters applications are referred to the above group.	Sustainability - The Mayor requires further information on air quality and how active cooling can be achieved through the proposed CCHP network.	Air Quality Strategy – the Mayor requires the detailed submission to comply with his draft replacement Air Quality Strategy.	Following further discussions the applicants have submitted revisions which seek to address the concerns set out in our letter dated 6 July 2010.	These include new proposals for the design of the western entrance. Whilst the proposals do not go as far introducing a built element to the front of the stadium, they do greatly strengthen the presence of the entrance on the High Road without introducing problems of match day crowd circulation. English Heritage considers that the new proposals make a significant improvement.
					Richard Parish	
					English Heritage	
					10.	

Noted.	Noted: an appropriate planning condition will be applied to the application.	Noted: an appropriate planning condition will be applied to the application.	Noted.
The applicants have also submitted revised landscape designs for the south-west cluster. These strengthen and extend the boundary and garden for the grade II listed Warmington House, linking this to the Tottenham and Edmonton Dispensary.	We consider a number of elements in the southwest cluster would benefit from greater design consideration, including the rear extension to No. 748 (The Red House), the detailing to the northern elevation of No.750 (former White Hart PH) and the repairs and alterations to Warmington House. However, we consider these details can be conditioned, and subject to the submission of full details as part of the listed building consent/planning process.	The wider landscaping scheme, including the steps, security measures, public art and the boundary treatments to the rear of the northern terrace need careful and co-ordinated consideration to avoid clutter and secure the quality public realm identified to be a benefit of the scheme. We recommend that the submission of detailed drawings for the boundary to the northern terrace, steps and frontage details are submitted for approval to the council, and where appropriate, English Heritage, prior to the commencement of works.	Having considered the revised proposals English Heritage is now content that, subject to the conditions set out below, the revisions offer an appropriate balance between the wider substantial

g to can	D		be or gaps	on the act of	eration Noted. sene; it neme r public e	um The possibility of retaining the frontage has fithe been demonstrated by the applicant to be
English Heritage considers a justification for demolition has been made and is now willing advise the Secretary of State that demolition be granted.	In the event of the local planning authority be minded to grant listed building consent, the specified six conditions should form part of a letter of authorisation.	It is considered that the new proposal has le impact than on the previous submission, particularly in relation to the southern terrace	The street is seen as important, needing to treinforced and enhanced with the individual heritage assets retained and selective infill of through to the spaces behind.	It is important to make a judgement based o cumulative effect of the demolitions and impthe new development.	Overall the Committee welcomed the regene of the area but not at the cost of the local so acknowledges improvements but felt the sch has not gone far enough in balancing a clear benefit against the need to preserve heritage assets.	The Committee considered that a new stadium could be designed without the destruction of the
		London and Middlesex Archaeological Society (LAMAS)				
	the finds considers a justification for the has been made and is now willing to the Secretary of State that demolition can uted.	n can n can seing any	Q	London and Middlesex Achaeological Society (LAMAS) Lights in Tentage Considers a justification for advise the Secretary of State that demolition can be granted. In the event of the local planning authority being minded to grant listed building consent, the specified six conditions should form part of any letter of authorisation. It is considered that the new proposal has less impact than on the previous submission, particularly in relation to the southern terrace. Society (LAMAS) The street is seen as important, needing to be reinforced and enhanced with the individual heritage assets retained and selective infill or gaps through to the spaces behind.	- London and higher considered that the new proposal has less impact than on the previous submission, particularly in relation to the southern terrace. Society (LAMAS) The street is seen as important, needing to be reinforced and enhanced with the individual heritage assets retained and selective infill or gaps through to the spaces behind. It is important to make a judgement based on the cumulative effect of the demolitions and impact of the new development.	London and be granted. London and be granted. London and be granted. In the event of the local planning authority being minded to grant listed building consent, the specified six conditions should form part of any letter of authorisation. It is considered that the new proposal has less impact than on the previous submission, particularly in relation to the southern terrace. Society (LAMAS) The street is seen as important, needing to be reinforced and enhanced with the individual heritage assets retained and selective infill or gaps through to the spaces behind. It is important to make a judgement based on the cumulative effect of the demolitions and impact of the new development. Overall the Committee welcomed the regeneration of the area but not at the cost of the local scene; it acknowledges improvements but felt the scheme has not gone far enough in balancing a clear public benefit against the need to preserve heritage assets.

The Georgian Group	Stuart Taylor	street-scene and raised objections to the present proposal as it would, without adequate justification, harm the significance of individual assets and would be highly detrimental to the designated area. The committee is pleased that the scheme has been amended and some of the Group's concern from previous application has been acted upon. The Group are naturally approves of the proposal to retain No, 744 Warmington House and refurbish it, but were disappointed that the proposal to demolish Fletcher House stands. Whilst The Group has no objection to a new stadium at the site, we must strongly object to the	unsatisfactory in terms of conservation and design, and safety standards. Noted. Noted. Noted: the view of the proposed stadium is not considered by officers to be a valid
		demolition of Fletcher House. The Georgian Group cannot accept that simply providing a view of a new building from the High Road justifies the demolition of an important listed building. In reference to para. 6.4.24 of the Environmental Statement, it is considered that an unobstructed view of the stadium is only 'necessary' to meet the aspirations of the applicants and therefore should not be regarded as a true 'need'. The applicants should work within the existing urban framework of historic corridors and buildings and rely on the design quality of the new building to give it status.	justification, however, the applicants justification for demolition is not based on views of the stadium.
		Have serious concerns regarding the scale of the proposed supermarket and its impact upon the setting of the listed buildings to the north of the stadium. There is no objection a supermarket in principle on the site, but the proximity and massing of the proposed supermarket will dominate views of	Noted. Officers consider the bulk, height and massing of the proposed supermarket to be acceptable, and due to the significant set back, it is unlikely that it will impinge on views of the listed terrace from within the conservation area.

Noted. Noted. Noted.	Note.
some of the most important heritage assets on the High Road. Whilst we recognise that the High Road is no longer exclusively a residential area, the commercial premises to the rear of the buildings are, generally, of a scale more appropriate to a residential setting. Whilst the present commercial setting of the listed building to the north of the site is not perfect, it does not dominate this part of the High Road in the same way that the proposed supermarket will. No objection to the refurbishment of Warmington House. The Group have serious concerns about the scheme that results in the demolition of Fletcher House and will seriously compromise the setting of a block of listed buildings included some GII* buildings. The Group maintain their objection to the demolition of Fletcher House on the grounds that the justification is too weak; we cannot accept that views to the new stadium justify the demolition of the a heritage asset. The Group objects to the scale and massing of the proposed supermarket and recommends this element of the scheme is reduced to be more	We welcome the proposal to develop the new stadium on the site of the existing ground and the Club's aspiration to develop an exemplar stadium.
	Louise Newman
	Cabe
	73

	Noted. Conditions will be applied to the application to ensure THFC provide further design details of the elements stated for approval.	Noted.	Noted.		Noted. Officers feel that the proposed canopy is sufficient to hold the line of the High Road, when combined with refined landscaping details. Therefore it will be conditioned that further design details of the canopy, and a fully detailed landscaping scheme are submitted for approval to ensure the success of this
There is a great deal of improvement in the revised masterplan, particularly in the reduction in the scale of the housing block and the creation of a well-defined, raised podium concourse.	Pleased that the four historic buildings in the southwest corner of the site can be retained and bought back into active use. Cabe would like further work done to refine: - the treatment of the buildings retained buildings - the western entrance of the stadium - the landscape design to integrate the development more successfully with the High Road and to ensure the coordination of the elements so they read strongly enough to visually hold the line of the High Road.	Have concern about the relationship of the supermarket to Northumberland Park.	The stadium Support the overall form, size and location of the stadium.	It is important that the stadium in visible and prominent on the High Road	It is more challenging to embed a stadium in to the existing urban site, therefore more work should be carried out to improve the integration of the western entrance with the High Road. The proposed glass canopy, collection of walls, bollards and seats feels weak and inadequate seen next to the scale of the stadium. Cabe suggest a more substantial porte cochere or

element of the scheme.	Noted.	officers to the second this second the secon	considered that the strength of the architecture of the retained building, plus a high quality landscaping scheme is sufficient to hold the line of the High Road.	Noted: the design detail of the elevational	detailed landscaping scheme are to be conditioned for approval to ensure the scheme is of the highest quality.	Noted.	
loggia might mediate between the stadium and street more successfully. The landscape treatment at the western entrance should follow the line of the High Road rather than the curve of the stadium	The retained southern terrace The retention of the four buildings is welcomed.	It is important that the buildings continue to make sense once the High Road context is removed and the large area of concourse is opened up behind.	Feel the retention of the buildings has not yet been fully embraced and resolved; the individual blocks appear stranded and the space between Nos. 746 and 748 appears narrow and unpleasant	Suggest further consideration is given to repairing the terrace to infill the gaps so it reads more strongly as a terrace.	The design team should think carefully about the treatment of the backs of the retained buildings and the landscape setting that is being provided to them; the paving and tree planting could be used to generate more coherence and better defined sub-	Spaces. Overall, it is thought that the retained buildings and their setting needs to be treated with more ingenuity and imagination.	The southern development Support the proposal for a crescent shaped residential block of up to 200 flats and separate

hotel.	
The urban form and scale of the blocks hint at the scale of the stadium behind.	
The raised concourse created between the residential block and the stadium feels comfortable in scale and well defined.	
Illustrative layouts for the residential block, arranged so that none of the single aspect flats face north towards the stadium is an intelligent solution.	
Over-heating of the south-facing, single aspect flats caused by mid-season, low angle sun is a potential problem, as the overhand of balconies above is not deep enough to mitigate this problem.	Noted. This issue can be dealt with as the detailed design stage.
The supermarket Development of a supermarket of this size in this area, and its potential effect on local businesses should be examined by the local authority.	A retail study has been undertaken by officers.
The uninterrupted raised concourse between the stadium and the supermarket, with parking and servicing below, works successfully and resolves our concerns about the relationship between the two buildings.	
Although we welcome the efforts to maximise the level of activity on Northumberland Park, we think the supermarket should be more carefully integrated with its existing street context.	Noted.
integrated with its existing street context.	

Noted; additional width has been achieved by the removal of a taxi rank on Northumberland Park			Noted.			Noted.	Noted.	Noted.	
Are concerned that the pavement is not generous enough for the number of people expected for a supermarket of its size.	Have reservations about the appropriateness of the architectural treatment and materials of the building.	The brightly coloured palette of materials suggests that it will compete visually with the stadium rather than provide a background setting to it; we believe this is the wrong approach.	The introduction of trees might help to mediate between the existing street and the new supermarket.	Adequate cycle parking is conveniently located for users of the store.	Sustainability	We support the aspiration to retain the club on the current site, where it is well served by public transport, and to create a model of sustainable stadium development.	Support the plan to develop tri-generation for the entire site, including a local school.	Disappointed that the environmental strategy has not been integrated more explicitly in the design of the buildings and landscape.	Conclusion

Noted; conditions where appropriate will be applied.		Noted.	Noted.
While we do not wish to raise an objection to the new application, there are still issues that we believe still need to be resolved; the relationship of the supermarket to its existing street context, the treatment of the southern cluster of retained buildings and the treatment of the western entrance to the stadium and its landscaping setting. We recommend that these aspects are robustly conditioned, or preferably addressed before the application is determined.	The Design Panel reviewed the 2010 scheme at the pre-application stage. Their comments are included here as the scheme had not changed considerably since they reviewed it. In general, the Panel welcomed the new direction that the new scheme has taken and the 2010 scheme had largely addressed a number of their previous concerns.	Massing and relationship between elements of the scheme Felt that the increased space between the housing and the stadium was a great improvement, and would ensure that the quality of the public space would be significantly higher.	Some concern was displayed regarding the quality of space provided on northern podium due to the proximity of the stadium and the rear of the supermarket and their massing. Activity and overlooking was suggested as ways to improve the northern podium.
	Haringey Design Panel		

The flank of the supermarket should be carefully detailed to ensure the outlook from the listed buildings is of the highest quality. The panel welcomed the significant reduction in the height of the housing and hotel.	Noted; the green wall is considered appropriate and its maintenance will conditioned as part of the planning application.
Stadium The panel largely accept the design of the stadium They maintain their concern in regards to cladding material; feel that the success depends wholly on the quality and finish of the material.	Noted. A condition will be applied to ensure that the materials are submitted for approval by officers.
Would liked to have seen studies using alternative materials, and those which respond more to the context. Southern Terrace The panel strongly supported the principle to retain the southern terrace (The White Hart, The Red House, The Tottenham and Edmonton Dispensary and GII listed Warmington House).	Noted.
They feel that the proposal improved the scheme, and largely addressed their concerns in regards to the Tottenham High Road Historic Corridor.	Noted: a condition will be applied to the
public space to the rear had great potential, but feel more details are required in regards to the landscaping and the treatment to the rear of the buildings to ensure a successful 'place'.	application to ensure that a detailed landscaping scheme and the detailed design of the retained buildings will be submitted for approval.

Noted.	Noted.		Noted.	Noted.	
Public Realm The panel felt that the Townshend Associates landscaping scheme is a great improvement; it is more appropriate to the conservation area, and provides a more cohesive character to the site as a whole.	They welcomed the quality of the materials proposed, but wanted assurances that the longevity of the material was suitable for the needs of the Club and could be maintained.	Felt that any anti-terrorist measures (such as the walls on the High Road frontage) should be incorporated into the landscaping scheme to ensure that they are both effective and attractive.	They welcomed the approach of including sculptural and artwork elements into the scheme, and felt that they could add to the character of the place.	Access: The panel felt that the podium is problematic in terms of accessibility: they felt that on match days the measures in place would work, however, they questioned whether the 6 lifts around the site would be available to the public on non match days.	They did stress that it is highly desirable for the Club to provide a non-mechanical means of accessing the podium to ensure all users could access the site at all times.

1 Anthony 15, Hofield Place, N17 6UF Highlig develop Franken Franken Franken 15, Hofield Place, N17 6UF Highlig develop 1. Extra adults. 2 protes 2. protes 3. pubs 4. Easy 5. Com 6. Sect 18 composition Not supplied propose 18 comme comme commit Lidsay - S8 Chalgrove Road N17 0JD Objecti Comme Commit Niseman Lee LLP 9-13 comper comper Composition Northur Cambridge park, Wanstead, new refulier develop business shoppin 6 Edwina Park Lane Close Concert Real Parks 2 protes 1. Exist Plane Park Lane Close 1. The propose 1. Edwina Park Lane Close Concert Real Parks 2 protes 1. Exist Plane Park Lane Close 1. The propose 2 protes 1. Edwina Park Lane Close 1. Edwina Park	No.	Resident	Address	Issue Raised	Officer Comments
Franken Peter Thomas J Collington Not supplied Lidsay - smith Hassan Wiseman Lee LLP 9-13 Dilaimi Cambridge park, Wanstead, London , E11 2PU Edwina Belcher Harris harvey.harris2@btopenworld.com	_	Anthony	15, Hofield Place, N17 6UF	Highlights ideas for the proposed	These proposals are incorporated into the proposed
Peter Thomas J Collington Not supplied Lidsay - smith Hassan Dilaimi Cambridge park, Wanstead, London , E11 2PU Edwina Belcher Harris harvey.harris2@btopenworld.com		Franken		development:	scheme
Peter Thomas J Collington Not supplied Lidsay - smith Hassan Dilaimi Cambridge park, Wanstead, London , E11 2PU Edwina Belcher Harris harvey.harris2@btopenworld.com				 Extra amenities and facilities for 	
Peter Thomas J Collington Not supplied Lidsay - smith Hassan Wiseman Lee LLP 9-13 Dilaimi Cambridge park, Wanstead, London , E11 2PU Edwina Belcher Harris harvey.harris2@btopenworld.com				adults - a superstore and museum.	
Peter Thomas J Collington Not supplied Lidsay - smith Hassan Dilaimi Cambridge park, Wanstead, London , E11 2PU Edwina Edwina Harris harvey.harris2@btopenworld.com				2. protect listed buildings	
Peter Thomas J Collington Not supplied Lidsay - smith Hassan Dilaimi Cambridge park, Wanstead, London , E11 2PU Edwina Edwina Harris harvey.harris2@btopenworld.com				3. pubs to be refurbished	
Peter Thomas J Collington Not supplied Lidsay- smith Hassan Wiseman Lee LLP 9-13 Dilaimi Cambridge park, Wanstead, London , E11 2PU Edwina Belcher Harris harvey.harris2@btopenworld.com				4.Easy access to facilities	
Peter Thomas J Collington Not supplied Lidsay - smith Hassan Dilaimi Cambridge park, Wanstead, London , E11 2PU Edwina Belcher Harris harvey.harris2@btopenworld.com				5. Community outreach facilities	
Peter 20, Elsden Road, N17 Thomas J Collington Not supplied Lidsay - smith Hassan Wiseman Lee LLP 9-13 Dilaimi Cambridge park, Wanstead, London , E11 2PU Edwina Park Lane Close Belcher H Harris harvey.harris2@btopenworld.com				Security around the club	
Thomas J Collington Not supplied Lidsay - smith Hassan Wiseman Lee LLP 9-13 Dilaimi Cambridge park, Wanstead, London , E11 2PU Edwina Park Lane Close Belcher H Harris harvey.harris2@btopenworld.com	7	Peter	20, Elsden Road, N17	Issues surrounding no stadium parking	Officers are satisfied that than extended CPZ for both
J Collington Not supplied Robert 58 Chalgrove Road N17 0JD Lidsay - smith Hassan Wiseman Lee LLP 9-13 Dilaimi Cambridge park, Wanstead, London , E11 2PU Edwina Park Lane Close Belcher H Harris harvey.harris2@btopenworld.com		Thomas		to accommodate the influx of people -	match, and non-match days will alleviate parking
J Collington Not supplied Robert 58 Chalgrove Road N17 0JD Lidsay - smith Hassan Wiseman Lee LLP 9-13 Dilaimi Cambridge park, Wanstead, London , E11 2PU Edwina Park Lane Close Belcher H Harris harvey.harris2@btopenworld.com				proposes park and ride scheme	conditions for local residents.
Robert 58 Chalgrove Road N17 0JD Lidsay- smith Hassan Wiseman Lee LLP 9-13 Dilaimi Cambridge park, Wanstead, London , E11 2PU Edwina Park Lane Close Belcher H Harris harvey.harris2@btopenworld.com	က	J Collington	Not supplied	Wants to be informed of how the	The application was made available on the Council's
Robert 58 Chalgrove Road N17 0JD Lidsay - smith Hassan Wiseman Lee LLP 9-13 Dilaimi Cambridge park, Wanstead, London , E11 2PU Edwina Park Lane Close Belcher H Harris harvey.harris2@btopenworld.com				proposal will affect Elsden road n17	website, hard copies were available in 3 libraries and
Robert 58 Chalgrove Road N17 0JD Lidsay - smith Hassan Wiseman Lee LLP 9-13 Cambridge park, Wanstead, London , E11 2PU Edwina Park Lane Close Belcher H Harris harvey.harris2@btopenworld.com				before making more detailed	at the Council's planning offices in Tottenham. As
Robert 58 Chalgrove Road N17 0JD Lidsay - smith Hassan Wiseman Lee LLP 9-13 Cambridge park, Wanstead, London , E11 2PU Edwina Park Lane Close Belcher H Harris harvey.harris2@btopenworld.com				comments.	such, the resident was able to review the scheme.
Lidsay - so Citaiglove Road IN 17 03D Lidsay - smith Hassan Wiseman Lee LLP 9-13 Dilaimi Cambridge park, Wanstead, London , E11 2PU Edwina Park Lane Close Belcher H Harris harvey.harris2@btopenworld.com	_	10400	G O Chologo O Ch	Objection to the neutron and of	(A) course paragraph transfer the becomes over a confidence
Edwina Park Lane Close Belcher Harris harvey.harris2@btopenworld.com	4	Robert	58 Chaigrove Road NT/ UJD	Objection to the northern part of	- 20
Hassan Wiseman Lee LLP 9-13 Dilaimi Cambridge park, Wanstead, London , E11 2PU Edwina Park Lane Close Belcher H Harris harvey.harris2@btopenworld.com		Lidsay -		development, bordering	regards to the Supermarket development, and it is
Hassan Wiseman Lee LLP 9-13 Dilaimi Cambridge park, Wanstead, London , E11 2PU Edwina Park Lane Close Belcher H Harris harvey.harris2@btopenworld.com		smith		Northumberland park:	considered that it conforms to local and regional
Hassan Wiseman Lee LLP 9-13 Dilaimi Cambridge park, Wanstead, London , E11 2PU Edwina Park Lane Close Belcher H Harris harvey.harris2@btopenworld.com					guidance.
Dilaimi Cambridge park, Wanstead, London , E11 2PU Edwina Park Lane Close Belcher H Harris harvey.harris2@btopenworld.com	2	Hassan	Wiseman Lee LLP 9-13	1. Existing shops will experience fierce	The retail assessment states that there is a need for a
Edwina Park Lane Close Belcher Harris harvey.harris2@btopenworld.com		Dilaimi	Cambridge park, Wanstead,	competition with the introduction of the	supermarket of the proposed size in the area.
Edwina Park Lane Close Belcher H Harris harvey.harris2@btopenworld.com			London , E11 2PU	new retail development.	
Edwina Park Lane Close Belcher H Harris harvey.harris2@btopenworld.com				2. The road layout changes that are	The alterations to the road layout has been proposed
Edwina Park Lane Close Belcher H Harris harvey.harris2@btopenworld.com				required as a result of the new retail	to ensure that the flow of traffic can be maintained; it
Edwina Park Lane Close Belcher H Harris harvey.harris2@btopenworld.com				development will affect other	should not have a detrimental impact on the existing
Edwina Park Lane Close Belcher H Harris harvey.harris2@btopenworld.com				businesses and hinder resident's	conditions.
Edwina Park Lane Close Belcher H Harris harvey.harris2@btopenworld.com				shopping and travel facilities	
Belcher H Harris harvey.harris2@btopenworld.com	9	Edwina	Park Lane Close	Concerned about the height of the high	The height of the proposed housing block is
H Harris harvey.harris2@btopenworld.com		Belcher		rise block of flats and number of social	considered appropriate in its context. The mix of
H Harris harris2@btopenworld.com				housing.	tenure will be in accordance with the Council's policy.
alacea	7	H Harris	harvey.harris2@btopenworld.com	Believes there has been a reduction of	The catchment area of THFC fans is not a planning
				people attending matches from within a	consideration for the proposed stadium.

Š.	Resident	Address	Issue Raised	Officer Comments
			3 mile radius and, therefore, rejects the need for a stadium in Tottenham.	Officers are satisfied that an extended CPZ for both match, and non-match days will alleviate parking
			Pressure of parking	COTOURIOUS TO TOCAL LESIGNETIES.
			boes not believe that local lood businesses will benefit from the influx of people.	it is considered that the scheine will have regenerative benefits for the locality.
			Offers a suggestion about an alternative location.	
∞	Andy Carter	5, T1Q	Object – no reason given	N/A
တ	Franklin Mc Williams	No details provided	Object to vehicular congestion on match days	The traffic assessment seeks to outline any negative of impacts on the traffic network, and proposed contigation measures. As such, this concern is being the dealt with by officers.
10	M. Palmer	16Trulock Road N17	Concerned about noise levels during construction	Officers will attach a condition that contractors adhered to a code of conduct to minimise disturbance during construction
	Mr FA Curry	158 Tower Gardens Road N17	Comments and concerns about the following: 1. car parking facilities on match days 2. Proposed hotel needs parking area. 3. Widening of the A1010	The traffic assessment seeks to outline any negative impacts on
12	Edwina Belcher	Park Lane Close	Outlines concerns about the following: 1. height of block of flats 2. height and size of the hotel 3. maintenance of green land	The height of the proposed housing block and the hotel is, in principal, considered appropriate in its context. THFC will be held accountable for maintaining any preen space within the site.
13	C. Bird		Concerns about parking for residents	Officers are satisfied that than extended CPZ for both

Š	Resident	Address	Issue Raised	Officer Comments
			during construction (on non match days).	match, and non-match days will alleviate parking conditions for local residents.
4	J. Marks		Concerns about the disruption the height of the stadium may have on TV signals in the area.	The Section 106 agreement will ensure that the THFC will be responsible for any remediation works should TV signals in the locality be affected by construction on site.
15	Colin Hobbs	113 Antill Road, N15	No objection to redevelopment of football stadium, but a strong objection to the demolition of Marsh house and Fletcher house as they are historic buildings.	The extent of demolition to historic assets is unavoidable should the redevelopment take place on site. However, it is considered that the THFC scheme will provide significant community benefit which justifies the demolition under PPS5.
9	Peter Georgiou	126 Great Cambridge Road N17	Outlines the following objections: 1. increased congestion on A10 2. increased pollution due to traffic 3. increased traffic puts significant pressure on emergency services 4. local residents will have to contend with an increase of overall noise levels 5. Increase in violence 6. Local parking will be affected	The traffic assessment seeks to outline any negative impacts on the traffic network, and proposed mitigation measures. The EIA shows that the scheme does not have a detrimental impact on the air quality. The EIA has outlined a number of conditions which will be applied to the application to ensure that there will be no adverse impacts in terms of noise and vibration. Issues with antisocial behaviour is outside the remit of the planning application. Officers are satisfied that than extended CPZ for both match, and non-match days will alleviate parking conditions for local residents.
17		Residents of Raynham road n18 (Petition submitted; signed by 10 people Raynham Road and	Concerned that proposed development would exacerbate existing problems with high levels of traffic, congestion, air	The traffic assessment seeks to outline any negative impacts on the traffic network, and proposed mitigation measures.

	_	_ Pa	age 136	a)		
Officer Comments	The EIA shows that the scheme does not have an adverse impact on the air quality. The EIA has outlined a number of conditions which will be applied to the application to ensure that there will be no adverse impacts in terms of noise and vibration.	Outside the scope of the planning application. Electric charging points can be negotiated as part of the S106.	This will be conditioned as part of the EIA	The landscaping scheme proposed increased tree planting, and avenues of trees on Worcester Avenue and Park Lane.	Noted.	The use of sustainably sourced timber will be conditioned as part of the planning application.
Issue Raised	quality and noise	Concerned that Haringey does not have a zero carbon development – Should this be one? Ask for the inclusion of electric car	charging points to improve charging network and to encourage people to invest in electric cars. Ask for a clear and detailed Sustainable drainage system. Application is ambiguous.	Want tree planted to provide shade from the sun	Suggest that the community heating system should include community cooling as temperatures in urban areas are set to rise in the future.	Propose that it should be conditioned that at least 90% of timber should be from FSC sources
ent Address	Angel Community Centre)	Tottenham and Wood Green Friends of the Earth				
No. Resident		8 Quentin Given				
Z		18				

No.	Resident	Address	Issue Raised	Officer Comments
			Suggest a water tariff for the residents to ensure minimal water usage and tenancy agreements to ensure efficient white goods are installed	This is outside the remit of the planning application.
20 20 27	A Barker Miss S Omar L Treacy	29 Northumberland Park N17 47A Northumberland Park N17 51 Northumberland Park N17	Object to the northern part of the stadium development (the supermarket).	Noted.
2222 2325	[unreadable] 	45 Northumberland Park N17 51A Northumberland Park N17 31 Northumberland Park N17 57E Northumberland Park N17	Believe that the building is overscaled and will severely reduce the amount of daylight and sunlight into their properties during the day. Want the supermarket reduced in height so it	The size and form of the building has been assessed within the urban design section of the committee report. It is felt that it is of an appropriate size and scale for its context. Daylight/sunlight studies have shown that the building will only cause minimal loss to
26 27	Michael Easy Lubna Ejaz The Jordan	49B Northumberland Park N17 43 Northumberland Park N17	does not have a detrimental impact on their residential environment.	residential properties on selective properties on Northumberland Park around the winter equinox, but the light levels within the properties remain within BRE quidelines.
28	Family Mr and Mrs Vanriel	39 Northumberland Park N17	Concerned that the siting of the building is too close to the pavement and faces onto their homes; it will not allow green landscaping or comfortable pedestrian movement. State that the building should be recessed further and stepped back.	The applicant states that it is not possible to recess the building from the proposed building line. Officers will negotiate public realm improvements, such as the introduction of street trees. The removal of the taxicank shown on drawings means that the footpath is considered to be a sufficient width for the demands of the supermarket.
			The stairway and escalators up into the supermarket are inappropriately positioned; they will create an eyesore directly outside the homes. Believe the artificial lighting for stairs and escalators will cause significant nuisance and disturbance, and could encourage antisocial behaviour. Suggest that the	The staircase/escalators have been positioned for the optimum ease of access to the store and to provide activity at street level. Lighting pollution as a result of the superstore has been evaluated within the EIA and are found to be of an acceptable level. However, lighting is considered an essential factor when designing out crime; well lit spaces discourage antisocial behaviour.

	Φ Φ ω .	Page 13	38	γι
Officer Comments	The applicant states that they are unable to move the building line back from the back edge of the pavement. Officers will seek to condition streetscape improvements to Northumberland Park, including the planting of semi-mature trees to soften the streetscape, and to provide an element of screening.	Officers have negotiated significant alterations from the 2009 application to improve the streetscene. Views of the car park are now largely obscured by a range of active uses rather than the previously proposed dead frontage and views of car parking. The taxi rank has been removed from the drawings, and is not included in the application.	The traffic assessment seeks to outline any negative impacts on the traffic network, and proposed mitigation measures. The EIA shows that the scheme does not have an adverse impact on the air quality.	Both the Environmental Statement and Transport Assessment have been rigorously assessed by officer's and the Council's consultants and they are satisfied that the residents comments do not raise any material deficiencies of the documents.
Issue Raised	escalators and stairs are moved to another part of the site. Believe the supermarket would be more attractive if it was set back and appropriately landscaped with a wall/fence and hedges and shrubs to screen off the building and buffer the noise.	The proposed car park is inappropriately designed; it is too close to the homes and privacy will be detrimentally affected. The proposed taxi stand will add to the disruption.	State that Northumberland Park is already very busy with heavy traffic, and that the proposals will lead to a harmful and detrimental impact on highways conditions. The proposal will create significant congestion and traffic flow. Concerned that air quality will be reduced, and the highways issues will detrimentally affect our health.	Raises an extensive number of questions regarding the Environmental Statement, and the Transport Assessment.
Address				work@jasonj808.net
Resident				Jason Hoyte
N O				59

PLANNING & REGENERATION DEVELOPMENT MANAGEMENT TEAM

Development Management Forum Meeting: MINUTES

Meeting : Development Management Forum - Tottenham Hotspur Stadium, Bi

Nicholson Way, 748 High Road, London N17 0AL –

Ref No: HGY/2009/2000

Date : 24th June 2010

Place : Sixth Form Centre, White Hart Lane, N17 8HR.

Present : Marc Dorfman (Chair), Sue Cooke, Paul Phillips, Emma Viljoen

Cllr s Beecham, Engert, Rice, Schmitz, approx 50 Local Residents

Minutes by : Tay Makoon

1. Marc Dorfman welcomed everyone to the meeting, introduced officers, members and the applicant's representatives. He explained the purpose of the meeting that it was not a decision making meeting, the house keeping rules, he explained the agenda and that the meeting will be minuted and attached to the officers report for the Planning Committee.

2. Presentation by Paul Phillips – Project Director

The Site

- Scheme covers an area of around 20 acres
- Bordered by Park Lane to the South, Worcester Avenue to the East, Northumberland Park to the North and the High Road to the West.
- Includes the current ground, forecourt car parking, Club store, N17 Studios and industrial estate.
- Area is within 'Tottenham High Road Regeneration Corridor'
- Part of site in a Conservation Area
- Most of site identified in the Haringey UDP as a "major site for potential redevelopment" to act as a "catalyst for regeneration

The Overall Scheme

Design Improvements:

- A new layout for the homes and hotel
- A larger and relocated public square
- Continuity of buildings along the high road
- A new courtyard setting for retained historic buildings
- The ability to walk all the way around stadium
- New landscaping around the stadium
- A new club mega store with integrated museum

Act

- New uses above the supermarket
- Further design improvements to the stadium itself
- New location for the Tottenham Hotspur Foundation Offices

Phasing and Delivery

- Start construction North to South complete about 70% of new stadium while still playing in current ground at full capacity
- Play for one season only in that layout while rest of current ground demolished
- Complete stadium and public square by the following year
- Allows remainder of development to then get Underway

A Flagship for Regeneration

- 1. A vibrant area 365 days a year
- 2. An exceptional public square
- 3. A major economic boost for the area
- 4. New jobs
- 5. Improved shopping choice
- 6. Increased visitors to the Stadium
- 7. New local business opportunities
- 8. Improved community safety
- 9. A much improved local environment
- 10. New uses for the retained historic buildings
- 11. A dramatic improvement of the High Road itself
- 12. An even greater ability for the Tottenham Hotspur Foundation
- 13. World-class design
- 14. New affordable housing
- 15. A significant investment in North Tottenham

A Scheme to Benefit the Community

The Club through the Tottenham Hotspur Foundation has a long established, productive and valued partnership with the Council and the local community in an area with significant socio-economic challenges such as high unemployment and high levels of crime

- ullet Tottenham Hotspur Foundation was established with £4.5mof funding from the Club
- \bullet Foundation has also attracted more than £2m of additional funding into Haringey for its projects in the past year
- Registered charity directly touching the lives of tens of thousands of people across North London – Specialist programmes tackling key social

issues:-

- improving achievement in education
- building community cohesion
- promoting healthy lifestyles
- supporting people with disabilities

• Clear desire for Club and Foundation to stay in Tottenham and remain a core part of community life

The Northumberland Development Project now provides a unique opportunity to extend our valued role in the area with an ICONIC LANDMARK, IN A TRULY INSPIRATIONAL ENVIRONMENT, PLACING TOTTENHAM ON AN INTERNATIONAL STAGE

Questions from the floor

Main Issues raised by Local Residents

- Overshadowing
- 3. Level of affordable housing
 - Traffic
 - Parking
 - Loss of Jobs
 - Noise pollution
 - Construction traffic

Q1: Resident of Park Lane Close

We think it is great that a lot of money is going back into developing the area but we are still worried about the stadium being so close. At present we have a lot of light and it makes our flats look nicer and worried the flats you are proposing will be much higher than the current stadium and will block out all our light and worried about how much social housing will be allocated to the new development?

Ans: There is a significant difference in the height of the development at the south and where you are than in the north. The reason for that is taking into account sunlight and daylight and where the sun comes from. The sun will be coming from the east, south and west and that will continue to come in over two to three storeys. There is very little significant difference in the amount of light that will be affected by the new development. We are happy to go through some detailed analysis with you outside this meeting. In terms of social housing, we are proposing 50/50 and they are based on the Councils planning guidance. Marc Dorfman said in terms of the Council – we are assessing that level of overshadowing and we have a policy that supports 50% private and 50% affordable – 50% affordable divided into 70% social rent and 30% intermediate housing and is the Councils policy. Please write in with your comments/objections or support and they will be reported to Planning Committee. We will assess the comments and make a recommendation to Committee and the Committee will take those on board before making a decision.

Q2: Local Resident

I live on a road that currently does not have resident parking, Haringey asked whether we wanted resident parking, I personally don't feel I should be paying for residents parking when its an impact that Spurs is making in terms of when

Spurs fans are coming in for park their cars before the match.

Ans: There is no intention that local residents would be paying to get a resident parking permit on the day that match day control parking permit scheme is in place. It is only in place for match days, at that time a process will be put in place where residents can get a free parking permit.

Q3: Where do Spurs propose to house the 30 thousand cars coming into the borough on match days?

Ans: We currently have a capacity for 36,000 cars and about 38% come by car at the moment and that is 38% of 30,000. The survey tells us that two people per car come on average to a match. We have done photograph aerial surveys and we have done counts of available parking from those surveys we estimate

That 6,500 cars come in the area on match days and the centre point of our transport plan is the number of cars should not exceed that 6,500. As everyone knows it is pretty busy already on the road on a match day. Therefore the 20,000 additional fans effectively need to come to the stadium using public transport. There is a very detailed set of proposals and summaries part of which is in the booklet given out this evening, broadly speaking the extra 20,000 burden is picked up by the public transport and the CPZ constrains that 6,500 available spaces even further and extends the walk distance like a mile or mile and half in some places to the stadium. That is the main stick in terms of the transport strategy and the carrot on the other side is improvements at various stations and much improved communication of the public transport option to all the fans in the future to continue a process that had already begun whereby fans had made a switch when the first CPZ came in from just by coming by car and to thinking about public transport alternatives.

Q4: What are you doing now to get supporters into the habit and encouraging them to come to the match by public transport?

Ans: That process has already started, we've worked with National Express who run the trains into White Hart Lane and Northumberland Park to coincide with the first CPZ there was a big push to transfer the fans to start using the Rail Network. The operator National Express do put on significantly more match days special trains and they extend the existing trains from 4 car to 8 car trains to cope with the capacity. This year the Victoria Line is starting to deliver Nearly 20% increase in capacity the new trains are faster and better signalling into Seven Sisters and Tottenham Hale and a big push will be to encourage fans to make the walk down to Seven Sisters and Tottenham Hale or to take buses. We had a meeting today with Transport for London and the bus operators were currently buses divert for a long period of time after a game, as they have targets they have to meet with TFL and contracts. They are positive now about reducing that diversion and getting those buses back and make them available for future use. This is a much improved stadium and we will be encouraging fans to come earlier and stay longer afterwards so we can spread the peak load on the transport system. We are using the same consultants that worked on the Arsenal Stadium and it works there so we have a great degree

of confidence that it will work here.

Q5: Residents in Scott Wood Walk

A lot of the factories off Northumberland Park and Trulock Road and Northumberland School all these areas are opened up to parking and I have a huge problem on Match days to get to and from home, are the Council and yourself taking these issues into consideration when making the decision? A lot matches are held on Wednesdays and Sundays. Sundays is church day and it affects all church goers in the area as they close off the High Road.

Ans: You are absolutely correct that cars are parked off street at the moment, schools and industrial estates. That is an element of parking capacity that has been a concern of the Council and TFL and the reason why we are holding the figure of 6,500 cars in the area despite this huge CPZ is that in reality these places do exist they are unregulated as they are private land and there will be a tendency to park there. We cannot get to a position where 100% of fans will come by London Transport I do not think any stadium does that .Arsenal has the best at 92% I would love to stand here and say we can achieve 92% but we can't, we think we can achieve 70/80% that is why we have planned for 6,500 cars as cars will still come in the area. In terms of the general pattern on match day I can't offer you any hope that it's significantly different, our plan is that it shouldn't deteriorate.

Q6: Is Haringey going to look at enforcement to try and sort out these situation with these cars going into private areas as where I live this is a huge problem? Ans: Marc Dorfman said if he can be left contact details and he will ask the Head of Haringey Transport to respond to your query. At present Spurs have put in a planning application and they are saying it is not going to get worse and what your saying is to the contrary and I want that improved and we are looking at the application to ensure no more cars get parked in the area on match days.

Q7: Resident in Worcester Ave

I am an Environmental Consultant - I emailed the Council and Spurs to ask for the information you submitted this time round and to date I have not had the information. Do you have any comments amount that?

Ans: Marc Dorfman asked that all queries to be addressed to Sue Cooke at Haringey as she is the project manager for the Spurs application and Sue Cooke will arrange to get this information for you.

Q8: We have a stadium there already and we are getting told that this will completely change the area – have you any points to add that this scheme will suddenly make this area much better compare to what we have now? Ans: I don't think that anybody can doubt that the stadium we have there at the moment is well pass its sell by date, we are not just proposing to just put back something of similar quality that is there at the moment, this is going to be the fundamental change and improvement in the area, it will be a show piece

for this development with are coming the tools for regeneration. They are not our wishful thinking these are given throughout the industry as important to kick start and change an area. I do not have a magic wand and change things overnight and this is something that the club has been saying for a long time, we can't do it on our own but we are happy to stake our future in this area to invest more than anyone else have something like three hundred million pounds and if the Council comes with us on this and we fundamentally believe this area can change just like other areas of London have changed. We are staking our future here by being the first to invest in the area and hope it is the catalyst to change the area.

Q9: It seems you want to knock down some of those warehouses to the northern part of the site, in order to keep the area going you need variety, you have a stadium here it will bring money, but so will the warehouses, people can go into those buildings, making and creating businesses.

Ans: You are absolutely right I have documentary evidence that for a year and a half we have been working with local businesses in the area and we have 80/90% success rate in relocating these businesses in the area, the majority has stayed in Haringey some have moved adjoining boroughs and very few have retired or moved on further a field so those jobs are retained here that is already a significant improvement above the base case that would happen in the regeneration and that has been a huge success also it shows that the club can do what its sets out to d, so that vitality and business opportunity exist in Haringey, it just doesn't exist in that part of the site anymore.

Q10: The flow of traffic on the High Road whilst this project is in construction phase, heavy vehicles delivering materials and road works, this will all cause even more traffic congestion on the High Road, what plans do you have in place to deal with the increase in traffic due to extra construction materials being delivered?

Ans: There will be disruption for about 6 years during the construction, it is an avoidable impact in terms of redevelopment, we are fortunate that do have a route down off the North Circular through the high road and it means a lot of construction vehicles do not have to go through residential streets and we will ensure that deliveries will only come onto the site via the High Road not through Northumberland Park, Worcester Ave or Park Lane. In terms of managing the construction all big projects now come with a set of very strict criteria's such as noise, hours of operation, dust constraints again I won't say you are not going to notice it but you will but there are standards that have to be adhered to and those standards are imposed by Environmental Health and action is taken against contractors.

Q11: What roads are you going to close off when you begin construction? Ans: The only road that gets closed under our proposal is Paxton Road that the road being built on, the other roads will remain completely open and we will not bring any construction traffic through Northumberland Park, Worcester Ave, or Park Lane.

Q12: Are you planning any other diversion to traffic whilst the construction is taking place such as from the High Road through Northumberland Park? Ans: There is a prescribed route that vehicles will need to come down to enter the site.

Marc said when the Planning Committee considers this application and recommend approval one of the conditions that would be attached to the planning permission would be a considerate constructive code that would require spurs to follow a good code of conduct in terms of hours of operation and routing.

Q13: We live very close to the stadium and the noise from fans is very loud, with 20,000 more fans and the noise will be even more unbearable in the back garden. Is there going to be any sound proofing?

Ans: The stadium is definitely open to the sky above over the pitch as virtually all stadiums are, there is going to be noise protocols, decibels levels to work to retain sound in the stadium, I can't say to you 90 decibels would be loud, it will be, you will hear the crowd, the PA system in the similar way that it happens at the moment. We have been in this area for 120 years and I know we create an impact on match days but we do feel we are part of the area and I don't think what we are putting forward is unreasonable.

Q14a: Looking at your statistics for dealing with the extra numbers of people travelling to the ground, you said there would be a 18% drop of people coming in by car and you seem to have compensated for that by increasing the number of people that walk from Seven Sisters tube station virtually double it 12% of the 18% drop is accounted for by doubling the number of people walking from the tube station. I don't understand where an assumption like that can come from?

Ans: It is generally accepted in terms of stadiums that you don't want a station right on top a stadium because the number of fans that get to the stadium too quickly and it creates undue pressure on the station. I would say an ideal distance for a station would be 10/15 mins away not right on top of a stadium. Tottenham Hale is about 20mins, and about 22mins from Seven Sisters. I think a lot of the fans can link onto the railway and come Bruce Grove and White Hart Lane and there is huge bus capacity on the high Road and some will walk and our job is to persuade them to take a 20mins walk than they are prepared to do and that is part of educating them to change the way the currently come to the stadium.

Q14b: Housing development: How realistic is it for 50% of that development will actually go into private hands owner occupiers?

Ans: There is a need to rebalance the housing need in Haringey and over provision in the East side of borough and under provision in the West side and Government policy is set to rebalance that and we think if we are going to help improve the are then we need to get economically active groups, families

in this area out of this regeneration and rebalance the profile of the local communities. We favour 50/50 or higher levels of housing.

Q14c: Podium: Who will be using it? It says Spurs will manage it? Will that mean there will be a charge for using it?

Ans: There won't be a charge for the Podium; it will be open 365 days a year. We do need to use the ground floor area as we are in a flood plain, the podium links to the lower level of the concourse of the stadium and provide a big space available for a range of uses. Its space that Haringey doesn't have a great of. The charitable foundation has been put forward to manage it and we are not looking to charge and make people who want to use it pay just to walk up there and enjoy that space.

Q15: I live 200 yards from the boundary; I have actually been inconvenienced by the parking. What is going to be put into place to lessen the impact that we now experience from the fans on match days?

Ans: We have recommended to Enfield that they need to introduce a CPZ we are convinced that if the CPZ is extended into the boundary of Enfield it will drastically reduce parking on match days.

Q16: How many jobs are you going to create?

Ans: We estimate it around 340 jobs in the area and assumed that it includes the loss of the industrial estate at the North of the site. As the jobs from the industrial estate have been protected its amounts to about 800 jobs in total.

Q17: What kind of cliental are you expecting to use the hotel? Are you having a casino in there?

Ans: We have never had the plans to have a casino here so the answer is no and in terms of the hotel we expect it to be a 3/4 star hotel. The hotel will house one of the largest banqueting and conference venues in the country.

Q18: There are a lot of takeaways along the High Road and most of their businesses come from the match days, what is Haringey doing to stop the drive of takeaway businesses along the high road specially as they is a school nearby.

Ans: The Planning legislation has changed recently and there is a new planning permission that allows us to control the amount of takeaways as the use class is no longer clubbed together. We can't do anything about existing businesses but we can now ensure that there is a balance of different businesses along the High Road. The clubs foundation does a lot with schools about healthy eating.

Q19: Fletcher House, I think it is better to dissemble Fletcher House than loosing it completely and its heritage. I do not think Spurs has worked hard enough to save those buildings along the High Road.

Ans: English Heritage has a fundamental problem with allowing a building to be relocated as it sets a dangerous precedent. The building inside is derelict and not worth saving.

Q20: How many beds is your hotel going to have? You are going to have problems on match days as well as from the hire of the banqueting and conference rooms. What car parking facilities are you proposing for the hotel? Ans: 150 bedrooms, we are proposing 350 spaces for the stadium and 40 spaces with the hotel, the venue is well served by public transport and we are submitting a travel plan that will encourage visitors to come by public transport.

Q21: I think the development is a positive for Tottenham, it will bring in businesses but there are a lot of things to iron out and one of them is public toilets – it is a huge problem.

Ans: The proposal has a lot of public toilets in the new stadium and once the fans get out of the stadium, there are thee external toilets to be managed by the club, one on Plaza, open on match days and when the plaza is in use., there is a public toilet south of Park Lane.

Q22: I support the development and want to encourage everyone to think real hard about how much this is going to change Tottenham and to write in to the Council and show your support.

Q23: What is the time line for completion of this project? Ans: I think broadly speaking we would like to start next year, we have secured nearly all of the site now and relocated the businesses and we have dealt with the demolition already that needs to be done. The supermarket to be built by 2011, Stadium from 11/12 – to 2013/14, the residential cannot be built until the old stadium cannot be demolished 2015/2016.

Marc Dorfman ended the meeting by thanking everyone for attending and contributing to the meeting, and to submit comments to the Planning Service if not already done so and anyone can attend the Planning Committee and address the Committee if you wish to make further representations. You can find out all the relevant details from the Councils website or by contacting Sue Cooke direct.

End of meeting.

Consultation Response: London Borough of Enfield

On 31st August 2010 the London Borough of Enfield commented on the Tottenham Hotspurs Football Club application through its Planning Committee. The Borough have supported the scheme and asked for the following benefits to apply to Enfield, that Haringey officers have supported are:

- £100k Education contribution
- Enfield local ticket priority
- Improved local signage
- CPZ coverage and costs
- "De clutter" of walking routes in Enfield A1010
- Town Centre Management programme to cover Angel Town
- Local area cleaning after match/events
- Employment and job brokerage programme to cover Enfield A1010 Corridor

The following benefits requested have not been supported by Haringey officers and THFC:

- · Further Enfield bus and station improvements
- Further Enfield footway works
- Bus Stop improvement in Enfield
- Cycling Improvements in Enfield

Appendix 3

Equalities Impact Assessment

HARINGEY COUNCIL





Service:	Planning & Regeneration
Directorate:	Urban Environment
Title of Proposal:	Tottenham Hotspurs Planning Application
Lead Officer (author of the proposal):	Sue Cooke
Names of other Officers involved:	Katie Dickson
	Richard Truscott

Introduction

Haringey Council is committed to tackling discrimination on any grounds; addressing inequality where it is shown to exist; and actively promoting equality of opportunity for all who live, work or play in Haringey, whatever their age, disability, gender, ethnicity, sexual orientation or religion or belief.

The Council recently published the Haringey Council Equalities Scheme 2010-2013 and delivery plan. This scheme sets out the Council's equality vision and priorities and covers the six equalities strands currently protected by legislation which the Council intends to govern our equalities work over the next three years:

- Age
- Disability
- Gender
- Race
- · Religion or belief
- Sexual orientation

The Scheme is set to guide the Council in meeting our duties under UK equalities legislation and national good practice recommendations. This includes:

- Equal Pay Act 1970
- Sex Discrimination Act 1970
- Race Relations Act 1976
- Disability Discrimination Act 1995
- Human Rights Act 1998
- Race Relations (Amendment) Act 2000
- Employment Act 2002
- Employment Equality (Sexual Orientation) Regulations 2003
- Employment Equality (Religion or Belief) Regulations 2003
- Civil Partnership Act 2004

- Disability Discrimination Act 2005
- Employment Equality (Age) Regulations 2006
- The Equality Act 2006

While the development which is the subject of this EQIA has potential to impact on each of these equality strands to varying degrees, the most relevant of the Council's duties to this planning application are likely to be the Race Relations Act 1976 (as amended), the Disability Discrimination Act 1995 (as amended) and the Sex Discrimination Act 1975.

Section 71 of the **Race Relations Act 1976** provides that the Council shall in carrying out its functions have due regard to the need:

- (a) to eliminate unlawful racial discrimination; and
- (b) to promote equality of opportunity and good relations between persons of different racial groups.

Section 21B of the **Disability Discrimination Act 1995** states that it is unlawful for a public authority to discriminate against a disabled person in carrying out its functions and Section 49A of this Act provides that every public authority in carrying out its function shall have due regards to

- (a) the need to eliminate discrimination that is unlawful under the Act;
- (b) the need to eliminate harassment of disabled persons that is related to their disabilities:
- (c) the need to promote equality of opportunity between disabled persons and other persons;
- (d) the need to take steps to take account of disabled persons' disabilities, even where that involves treating disabled persons more favourably than other persons;
- (e) the need to promote positive attitudes towards disabled persons; and
- (f) the need to encourage participation by disabled persons in public life.

Section 76A of the **Sex Discrimination Act 1975** requires that in carrying out our functions we must have due regard to the need to:

- (a) to eliminate unlawful discrimination and harassment, and
- (b) to promote equality of opportunity between men and women.

The Equality Act 2006 created three further protected categories: age, religion or belief and sexual orientation. While the Act prohibits unjustified discrimination in employment, vocational training and services on grounds of age, religion, belief or non-belief or sexual orientation, it did not create any public duties in respect of any of these categories.

The Greater London Authority Supplementary Planning Guidance for Equality and Diversity in London (October 2007) is also relevant to this application and highlights areas of potential impact of new developments on the key target equality groups. This SPG states that:

- "...The London Plan (2004), includes policies to promote social inclusion and to help eliminate discrimination by ensuring that the spatial needs of all London's communities are addressed. It does this by identifying equality target groups and briefly highlighting some of their needs. The groups identified in the London Plan are:
- •Children and young people
- Older people
- *Disabled and Deaf people
- •Women
- ·Black, Asian and minority ethnic people
- •Lesbians, gay men, bisexuals and trans people.

The London Plan also recognises the differing spatial needs of immigrants, refugees and asylum seekers, Travellers and gypsies and people belonging to particular faith groups."

Step 1 - Identify the aims of the policy, service or function

State what effects the proposal is intended to achieve and who will benefit from it.

The proposal is the planning application for the: "Demolition and comprehensive redevelopment of a stadium (Class D2) with hotel (Class C1), retail (Class A1 and/or A2 and/or A3 and/or A4 and/or A5), museum (Class D1) offices (Class B1) and housing (Class C3); together with associated facilities including the construction of new and altered roads, footways, public and private open spaces; landscaping and related works. Details of "appearance" and "scale" are reserved in relation to the proposed residential and hotel buildings"¹.

This Equality Impact Assessment (EqIA) is on the proposals even though they are a commercial venture by private enterprise(s) not connected to the Council. The relevant function of the Council pertaining to this EqIA is as Local Planning Authority considering Planning Application(s), Conservation Area Consent application(s) and Listed Building Consent application(s) for the proposed demolition and comprehensive redevelopment. This assessment is on only the proposals as described in the applications listed above. It also does not relate to any other roles of the council in the project not described above.

As stated by the applicant, "the Development will considerably enhance the quality of the facilities of Tottenham Hotspur Football Club, which plays such a significant role in the local community. . . . It will provide much-needed residential accommodation and a supermarket to serve local needs. It will also enhance the public realm provision in the area, including improved integration and permeability between the surrounding streets and the interior of the site. During construction there will be opportunities for training and employing local residents"².

The primary stated aim of the applicants is therefore to improve the Tottenham Hotspurs Football Ground, providing increased seating, improved facilities for spectators, players, broadcasters and others connected with professional football. They also aim to exploit commercial spin-off opportunities from football; primarily the club shop, but also with the proposed hotel and other facilities. The football club is a commercial enterprise (and currently a very successful one), but is also a cultural institution of renown; with an appeal to the hearts of millions as well as to their pockets. The club recognise this and in addition to seeking to satisfy the fans yearning for success on the pitch they seek to demonstrate

¹ Description from the planning application HGY/2010/1000

² Design and Access Statement page 75 "Community Issues"

their connectedness to the community; both in the immediate surroundings and wider catchment area that extends across and beyond London. The proposed club related facilities therefore also include accommodation for the Tottenham Hotspurs Charitable Foundation.

The aims of the project also include purely commercial developments not connected to the activities of the football club at all (or only marginally or incidentally), but whose commercial viability is considered by the applicant essential to enable the construction of the football stadium. These include a large retail unit suitable for a major supermarket, a significant residential development and a hotel. The most significant element in commercial terms is the retail component. The proposed food store will be significantly larger than the nearby existing Sainsbury's at Snells Park and considerably increase the retail capacity of North Tottenham.

The entire development also includes restoration and reuse of a number of buildings designated as heritage assets; Listed and Locally Listed Buildings all part of a Conservation Area; the North Tottenham Conservation Area. These are along the Tottenham High Road frontage of the development, to the north and south of the stadium. A smaller collection of locally listed buildings and one listed building in and behind the centre of the High Road frontage will be demolished in the proposal. With respect to the preservation and reuse of these heritage assets, the primary aim of the applicants is to secure a viable reuse that is acceptable from a building conservation point of view. The applicants have assigned intended functions to most of the buildings concerned from within the general programme of uses described above, including Foundation use, other office use and retail / food and drink catering / entertainment uses. Although they occupy prominent corner and High Road frontage sites, these buildings are small in comparison to the size of the overall scheme and do not make up a significant proportion of the total proposed floorspace.

In addition to demolition of the existing stadium and related football facilities which will be replaced in the proposed scheme, the proposal involves the demolition of a number of industrial and commercial buildings. Therefore a number of businesses are to be relocated as part of the project. The applicants have sought to include assistance at relocation for existing businesses on site. The effectiveness of this is assessed as being very good. This is the part of the development proposal that will probably have the greatest detrimental effect on relevant equalities strands as discussed in section 3 below. Details of the jointly agreed Council and THFC relocation strategy are included in the Regeneration Strategy which accompanies the Planning application

The proposal will have far reaching effects on the transport environment in the area. It will allegedly actually improve public transport accessibility by reducing the diversions necessary for local bus services and improving station facilities at nearby stations. However this must be balanced by potentially increased overcrowding on busses, tubes and trains. Apart from the improvements mentioned above, no improved actual capacity is proposed. The balance of improvement to public transport users will affect those groups who rely most on public transport; this includes the old and young, mothers with young children and the poor.

Also the proposal will significantly expand the extent of controlled parking zones. The extension of the existing match day parking CPZ will not very significantly harm residents parking their own cars, as the cost of permits will be not be charged to local residents. The creation of a non match day CPZ will entail costs to local residents as the cost of the permits will be charged to residents. It will also potentially significantly harm local residents who rely on car using visitors; this disproportionately includes elderly and disabled people reliant on their friend's and relative's cars.

Step 2 - Consideration of available data, research and information

- 2 a) Using data from equalities monitoring, recent surveys, research, consultation etc. are there group(s) in the community who:
- are significantly under/over represented in the use of the service, when compared to their population size?
- have raised concerns about access to services or quality of services?
- appear to be receiving differential outcomes in comparison to other groups?

Demographic data is available for each ward and the borough as a whole based on the 2001 Census at http://harinet.haringey.gov.uk/census_statistics.htm. The application site is in the middle of the Northumberland Park ward and this ward provides the most relevant demographic data. However this significant application will have widespread effects; consideration should be given to neighbouring wards; Tottenham Hale, Bruce Grove and White Hart Lane wards in Haringey and Upper and Lower Edmonton wards in Enfield.

Tottenham Hotspur Football Club has been based at White Hart Lane for over a century. The Stadium is an established part of the landscape, giving an identity to Tottenham. The Club is one of the Haringev's largest businesses and most significant visitor attraction.

The area in which the Club is set has, however, seen a long period of relative decline moving from being a reasonably prosperous working suburb to being an area of high unemployment and deprivation and a poor local environment.

Tottenham High Road forms a central spine through Tottenham containing shops, leisure activities, public buildings and community facilities. The area on either side of the High Road is predominantly residential with a mixture of terraced housing and large purpose built post-war Council estates, alongside a number of industrial estates.

To the east the area is bounded by the Lee Valley and River Lee, an area which has traditionally combined open space with industrial land. Parts of the Lee Valley are being re-developed for new uses with the 2012 Olympics taking place a few miles to the south and the first phase of new development at Tottenham Hale currently onsite.

The Stadium sits at the northern end of the High Road in Northumberland Park Ward, close to the border with the Borough of Enfield.

Northumberland Park Ward has a relatively young and ethnically diverse population with over a quarter of residents being under 16 and just under half being under 30. The wider Tottenham area also has a younger age profile than Haringey and London. When the last census was taken in 2001 the results showed that Haringey itself has a much higher proportion of 20-44 year olds than both London and England and Wales.

In 2001 the statistics showed that 71.1% of the Northumberland Park population were Non White British whereas 53.7% of the borough is composed of Non White British populations. Haringey is one of the most diverse boroughs in Country. Evidence shows that London's population has continued to become more ethnically diverse since the 2001 Census, and this is magnified in Haringey with Black, Asian and Minority Ethnic (BAME) groups making up an estimated 52% of the population. In particular Northumberland Park's ethnic mix consisted of a significantly higher Black or Black British, Black Caribbean and Black African population than Haringey, London and England and Wales.

Haringey's Housing Strategy 2009-19 provides:

"Housing need disproportionately affects BME households, and 40% of Black African and Asian households are living in unsuitable accommodation"

Further, the Council's Housing Borough Profile 2010 states that 'some minority groups are disproportionately likely to be homeless. The Non-White British population accounts for 90% of the total household population in TA [temporary accommodation] and 93% of persons in TA for whom we have ethnicity data'. Further this profile indicates that the highest demand for 3 bedroom properties is by those whose ethnicity is stated to be black African.

Whereas in 2001 about half of Northumberland Park population described themselves as Christian this is significantly lower than the England and Wales average of nearly 72%, the people describing their Religion as Muslim (15.8%) is higher than both Haringey and London averages and significantly higher than the England and Wales average (3%).

An assessment of the Social Class composition and qualifications of people in Northumberland Park in 2001 showed that those categorised as higher and intermediate, managerial, administrative and professional in this ward are far lower than the Haringey and London averages and those considered semi skilled, unskilled manual works or on state benefit, unemployment, lowest grade are significantly higher than both Haringey, London and England and Wales. In the Northumberland Park wards more residents have no qualifications and less of the population have qualifications at degree level than the Haringey average. Those with degree level qualifications is similar to the England and Wales average, however those with no qualifications was 6% higher than in England and Wales.

Haringey's Housing Strategy 2009-19 states that:

"There are links between worklessness and tenure in Haringey. The 2001 Census found that the employment rate among those living in social housing was only 36%, compared to a rate of 56% for the borough as a whole. The 2007 Hills Report proposed a greater role for social housing in addressing worklessness, and strengthening our work in this area will be a key component of supporting residents to realise their housing aspirations"

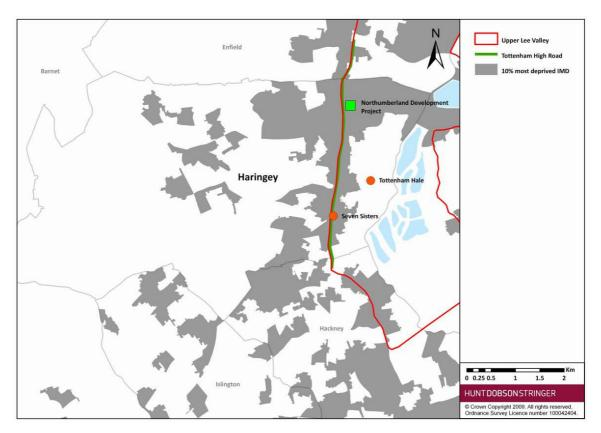
It should also be noted that lone parent households with dependant children are significantly higher (15.5%) than Haringey (9.8%), London (7.6%) and England and Wales (6.5%). In addition 37.9% of households rent accommodation from the Council and 15.1 percent rent from a Housing Association/Registered Social Landlord. This is higher than the Haringey averages and significantly higher than the England and Wales averages. In England and Wales 13.2% live in local authority accommodation and 6.0% in Housing Association/Registered Social Landlord accommodation. Haringey itself has much higher levels claiming Job Seekers Allowance and Incomes Support than both England and Wales and in Northumberland Park there is a higher level of people seeking disability allowance, incapacity benefit/severe disablement allowance, income support and job seekers allowance than in Haringey, London and England and Wales.

Haringey's Housing Strategy 2009-19 provides that:

'Parallel to this, the 2007 Housing Needs Assessment identified 20.9% of households to be living in unsuitable housing, the main reason for which was overcrowding. Within the Social rented sector about 15% of households are overcrowded. This reinforces evidence about demand for affordable housing which demonstrates insufficient availability of larger, three to four bedroom, dwellings in the borough (although demand for one and two bedroom properties remains high). Households with support needs are more likely than households overall to be in unsuitable housing: nearly one in five households in Haringey currently contains at least one person with a designated specific need. Quality of housing environment is linked to health outcomes, and care and access requirements can tie housing provision closely to independence. Poor housing also has a negative impact on other areas of life for children and young people, in particular their health and well-being, and educational attainment."

Crime in Northumberland Park wards is higher than Haringey averages, particularly in relation to those classified as theft and handling, violence against the person, burglary and drugs.

Indices of deprivation are the government measure that enables them to gauge the level of depravation in a locality. Deprivation is measured across key themes of income, employment, education and health. Northumberland Park is broken down into 8 super output areas (SOAs) and in 2007 all eight SOAs in Northumberland Park fall into the 10% most deprived in the Country. This is significant and confirms that this is one of the most deprived parts of London, and indeed the country as a whole, making it a priority for investment and regeneration. Deprivation in Haringey appears to be clustered around Tottenham High Road and is particularly concentrated at the northern end around the current stadium. This area is amongst the top 10% most deprived in England.



Map 1: Northumberland Development Project, Context

Public Consultation:

The Council sent out 23,000 letters to residents and businesses in the area adjacent to the site. A Development Management Forum was also held in June 2010. The Council has received a number of comments on the application, however, none of the issues raised were related to equalities issues. A summary of all consultation comments or objections are included within Appendix 3 of the committee report.

2 b) What factors (barriers) might account for this under/over representation?

Tottenham has historically had a large black and ethnic community since the 1950s.

Step 3 - Assessment of Impact

Using the information you have gathered and analysed in step 2, you should assess whether and how the proposal you are putting forward will affect existing barriers and what actions you will take to address any potential negative effects.

3 a) How will your proposal affect existing barriers? (Please tick below as appropriate)

Increase barriers? ✓	Reduce barriers? ✓	No change?
----------------------	--------------------	------------

Comment

The applicants "Socio-Economic Assessment" found that the impacts of the project are largely positive and support the delivery of local, regional and national Government objectives. They found the temporary moderate negative impact of business relocations will be mitigated by a relocation strategy agreed with the Council. In the longer term the net impacts of the proposal will bring increased employment so the residual impact is beneficial at all levels. The benefits of visitor expenditure will be enhanced through the Transport Strategy, which details aims to stagger the arrival of fans by offering better facilities in and around the stadium. THFC already has a relatively high proportion of fans who arrive in the area early on match days, and therefore this is a significant contribution to the positive aspects of visitor expenditure"³.

On behalf of the Developer, Hunt Dobson Stringer and Savills have prepared a note on equalities that address how they think the development will impact on equality target groups. The note highlights several impacts on specific target groups (both positive and negative), in particular, disability, race and age. This note addresses the impact and actions that will be implemented in relation to:

- employment opportunities for target groups,
- displacement of jobs,
- work of the Tottenham Hotspur Foundation,
- the provision of new homes,
- the impact on depravation and crime,
- the impact of sport, open space, improved public realm and the connection of deprivation with health and levels physical activity.
- The impact on Religious Institutions/Faith groups
- Disabled access ⁴

It is therefore acknowledged by the applicants that the proposal will have some beneficial and some negative impacts.

To summarise, potential beneficial impacts include:

• Improved employment opportunities generally including significantly improved employment opportunities to local people and people from disadvantaged groups in the completed facilities, especially the stadium, hotel and supermarket. Statistics from the census show that the type of employment that will be offered will have a close occupational fit with those looking for local employment both in Northumberland Park and the wider impact area and it is expected that a high percentage of the new employment opportunities will be taken up by residents of the ward, borough and inner and wider

³ Applicant's Design & Access Statement, page 77 "Society and Economy"

⁴ Hunt Dobson Stringer – Savills: Note on Equalities Impact Issues: June 2010

impact areas. It is considered that the creation of employment will have a positive impact on equality target groups and GLA research has found that retail jobs in London go disproportionately to key equality groups, such as young people, women and people from BME groups.

- Improved employment opportunities generally including improved employment opportunities to local people and people from disadvantaged groups in the construction phase.
- Improved facilities for disabled in the stadium and other facilities.
- Increased capacity leading to greater availability of seats for matches and events in the stadium.
- Improved access to public transport through improvements to stations and bus routes and reduced match day diversions of bus routes.
- Increased and improved housing including affordable housing which will be approved in outline. 50% of the 200 new units will be affordable housing and this will be secured through the s106 agreement. As demonstrated in step 2 housing need and homelessness disproportionately affects some BME groups and there is a high reliance on public sector housing in this ward. It is therefore envisaged that additional housing especially social housing will have a positive impact in addressing some of the inequalities experienced by equality target groups such as the aged, young children and BME communities. Improved housing will also help to address depravation in this area.
- Public realm, surveillance, lighting CCTV will help reduce crime and reduce the fear of crime as this may have an impact on some equality strands, for example women, ethnic and religious minorities.

The potential negative impacts include the following:

- Business relocation causing disruption to those businesses; many black & minority ethnic and/or minority faith group owned, run by or targeted at black & minority ethnic and/or minority faith groups.
- Competition for large retail unit to existing small neighbouring retail and catering businesses; many black & minority ethnic and/or minority faith group owned, run by or targeted at black & minority ethnic and/or minority faith groups.
- Housing that may fail to meet local housing need; particularly elderly suitable housing and larger housing units suitable for families (which would disproportionately affect women).
- Increased pressure on school places caused by the creation of an additional 200 residential units.
- Increased presence of large crowds in the area; an intimidating factor for many elderly people, children, and possibly gay, different ethnic and different religious groups subject to hostility.
- Greater overcrowding of local public transport before and after matches and events (due
 to greater stadium capacity) and generally (due to increased retail and tourism attraction)
 disadvantaging local people particularly reliant on public transport, affecting many
 equalities strands.
- Greater difficulties parking for visitors due to increased match day parking controls affecting disadvantaged groups reliant on other people's cars for much of their transport.
- There are two churches in close proximity to the development site. The applicant has been in discussion with these places of worship as to how any effects can be mitigated but it is not considered that the impact on these places of worship will be any greater than for other organisations and occupiers in the locality. The Kingdom Hall on Paxton Road also falls within the development he site. The applicant has advised that they have

acquired an alternative site for Kingdom Hall which has planning permission and that the development of this building has commenced.

3 b) What specific actions are you proposing in order to respond to the existing barriers and imbalances you have identified in Step 2?

Details of how imbalances are to be addressed are provided in the table at Step 8.

3 c) If there are barriers that cannot be removed, what groups will be most affected and what Positive Actions are you proposing in order to reduce the adverse impact on those groups?

It is not possible at this stage to demonstrate whether the proposed development will have a disproportionate impact on BME groups.

Step 4 - Consult on the proposal

4 a) Who have you consulted on your proposal and what were the main issues and concerns from the consultation?

The first application generated 915 responses which have been logged by the council and are available to view on the Planning website. 834 responses were supportive of the plans and 46 are in objection. The remaining numbers are made up of 22 neutral comments and 13 responses from groups and statutory consultees such as neighbouring authorities, the Greater London Authority and CABE. Both the Council's and THFC's own consultation was carried out with information on translations available. It is considered that because of the extent of the consultation that statistically speaking the consultation would have reached a proportionate number of people belonging to equality strands.

A Development management Forum was held on the application on the 3rd of December at Northumberland Park Community School. This meeting gives residents to ask questions of the applicant and gain further information on the proposals. Approximately 50 local residents attended the meeting, and the notes of the meeting are included within the appendix.

The full application was made available to the public at 3 local libraries, and at the Planning Office on Tottenham High Road.

4 b) How, in your proposal have you responded to the issues and concerns from consultation?

This is the second planning application for this proposal. An earlier application was withdrawn for the applicants to make significant design changes so that some serious concerns expressed in the consultation could be addressed. The main changes between the first and second applications can be summarised as follows:

- A new layout for the homes and hotel, to make way for the piazza and Public Square, with fewer homes proposed (200 instead of 434) set along Park Lane and a new 150 bedroom hotel located on Worcester Avenue overlooking the public square.
- 2. A larger and relocated public square, able to host local events, running right through from the High Road to Worcester Avenue on a raised piazza connecting to the concourse level of the stadium.

- 3. Continuity of built form along the High Road, with gates, structures and trees in front of the Stadium, linking the retained historic buildings to the South with the Northern Terrace up to Northumberland Park.
- 4. Retention of historic buildings, with Warmington House, The Red House, The Dispensary and the former White Hart pub (currently Valentinos) all refurbished and bought back to life within their own active courtyard on the High Road, to be used as cafés, a pub and as Club facilities. This also provides a setting for the famous Bill Nicholson Gates to be retained and an area which could be used for public art.
- 5. The ability to walk all the way round the stadium via a North podium linking the North West and North East corners and via the raised piazza and public square to the South.
- 6. New landscaping around the stadium, with new planting and an improved environment along Worcester Avenue.
- A new location for the Spurs shop and museum, accessed from within the courtyard behind the historic buildings, located underneath the public square raised piazza with a new café alongside.
- 8. New uses above the supermarket, including office space for Club use and a hospitality area and sky-bar connected into the Stadium by a new bridge link.
- Further design improvements to the Stadium itself, including better access and seating for disabled supporters and increased toilet and concession facilities.
- 10. A new location for the Tottenham Hotspur Foundation offices, connected directly to the public square where they will manage an ongoing activities programme.

The applicant has therefore both listened and responded to issues raised throughout the consultation period. The ongoing discussions with a wide range of relevant stakeholders right up to the point of re-submission has directly influenced the scheme and demonstrated a clear commitment to consultation.

4 c) How have you informed the public and the people you consulted about the results of the consultation and what actions you are proposing in order to address the concerns raised?

The applicants have also hosted a further public exhibition displaying the new plans at the football club in the beginning of June 2010.

Finally, as with the first application, the second application has been subject to all the normal consultations carried out for planning applications, but implemented to a wide and thorough degree 23,000 letters went out to local residents. In addition to writing to statutory consultees and those identified in Haringey's Statement of Community Involvement⁵.

A Development management Forum was held on the revised application on the 24th of June at White Hart lane 6th Form Centre. Approximately 30 residents attended.

To date this time the application has generated 333 responses which have been logged by the council and are available to view on the Planning website. 280 responses were supportive of the plans and 43 are in objection. The remaining numbers are made up of neutral comments and 11 responses from groups and statutory consultees such as neighbouring authorities, the Greater London Authority and CABE. The Planning service has a policy of accepting comments right up to the Committee hearing and in view of this the figure is likely to rise further before the planning application is determined.

All responses to the consultation are placed on the Council's website. The Committee report will be available online 7 days prior to the Planning Committee and those who responded to the consultation will be advised of the date and time of the meeting.

⁵ London Borough of Haringey, Statement of Community Involvement, adopted February 2008

Step 5 - Addressing Training

Do you envisage the need to train staff or raise awareness of the issues arising from any aspects of your proposal and as a result of the impact assessment, and if so, what plans have you made?

Not applicable in that the decision to be taken by the Council is a one off decision on an individual planning application the development proposal is not to be delivered by Haringey council. It is important that all officers and members of the Council are aware of the Council's equalities issues and that planning officers and the planning committee are familiar with the impacts that planning decisions can have on equality strands. The Council's Equalities Team have an officer assigned to support the officers and the Council in this regard. Furthermore, it is believed the proposal will not change the delivery of any Haringey services significantly enough to lead to changes in service patterns or methods of delivery.

It is noted that the Council may be asked by the Developer to compulsory purchase areas of the and near to the development site to facilitate this development. A further equalities impact assessment will be carried out to inform any decision of the Council as to whether or not they should exercise these powers.

Step 6 - Monitoring Arrangements

What arrangements do you have or will put in place to monitor, report, publish and disseminate information on how your proposal is working and whether or not it is producing the intended equalities outcomes?

Following the conclusion of the consultation concurrent with the carrying out of this assessment (and the many other assessments being made), the planning application will be decided by Planning Committee. It is up to planning committee to decide whether or not to approve the application based on their assessment of the merits of the proposals and informed by the planning case officer's report, this and numerous other assessments and consultation contributions. The deliberations and decisions of planning committee are open to the public, the agenda is published beforehand, it is regularly reported in the press and its decisions, video feed and minutes are published on Haringey's public website afterwards. This will allow considerable public monitoring of the decision process. The application has already attracted considerable local and national press interest and this is expected to continue.

The usual arrangements for monitoring planning approvals following the decision being made (if that is what is granted) are outlined below.

Who will be responsible for monitoring?

The Planning Policy Team and Service Development Team include officers responsible for the Annual Monitoring Report, which includes monitoring of and gathering statistics of Planning Permissions. The Strategic Sites Team is responsible for implementation of Section 106 Agreements. Planning Enforcement is responsible for ensuring compliance with planning permissions and conditions attached thereto. Planning Enforcement normally relies on reporting by the general public of deviations from planning permissions but has agreed service standards for how they will respond.

• What indicators and targets will be used to monitor and evaluate the effectiveness of the policy/service/function and its equalities impact?

The basic statistics on planning applications in the Annual Monitoring Report are not appropriate or relevant for monitoring this application alone; it a unique application in no way typical (being considerably bigger that any previous application) and in any case one application would never be expected to be typical.

However, implementation of the application scheme would contribute to many of the other goals in the AMR such as housing and business development.

But specific equalities related outcomes are not habitually monitored in ways relevant to this application at present.

Are there monitoring procedures already in place which will generate this information?

The Planning service will follow the established procedures used for the Annual Monitoring Report. It is reasonable to assume the project will continue to attract considerable local and national press interest.

Where will this information be reported and how often?

The Annual Monitoring Report is published on our website and available on paper for those who require. It is reasonable to assume the project will continue to attract considerable local and national press interest.

Step 7 - Summarise impacts identified

In the table below, summarise for each diversity strand the impacts you have identified in your assessment

Age	Disability	Ethnicity	Gender	Religion or Belief	Sexual Orientation
 New housing may not be suitable for elderly. Large crowds attracted will make public realm intimidating before and after events. Greater crowding of public transport. Greater difficulties of parking for visitors due to match day parking controls. 	Large crowds attracted will make public realm intimidating before and after events. Greater crowding of public transport. Greater difficulties of parking for visitors due to match day parking controls.	Business relocation disproportionately affecting businesses that are BME owned, run and catering for. Competition from large & new retail unit(s) disproportionately affecting businesses that are BME owned, run and catering for. Large crowds attracted will make public realm intimidating before and after events.	relocation • New housing may not be suitable for families. Is that are • Large crowds attracted will make public realm intimidating before and after events. • Greater crowding of public transport. • Greater difficulties of parking for visitors due to match day parking controls. will make will make events.	Large crowds attracted will make public realm intimidating before and after events. Business relocation disproportionately affecting businesses that are minority faith group owned, run and catering for. Competition from large & new retail unit(s) disproportionately affecting businesses that are minority faith group owned, run and catering for.	• Large crowds attracted will make public realm intimidating before and after events.

Step 8 - Summarise the actions to be implemented

Please list below any recommendations for action that you plan to take as a result of this impact assessment.

Issue	Action required	Lead person	Timescale	Resource implications
Business relocation causing disruption to those businesses; many black & minority ethnic and/or minority faith group	Applicant led relocation strategy to assist business relocation. Needs to be monitored by Haringey Council.	Applicants; monitoring by Physical Regeneration team.	current	For applicant unknown & not our concern. For Physical Regeneration team; minor monitoring and advisory.
owned, run by or targeted at black & minority ethnic and/or minority faith groups.				Page 1
Competition for large retail unit to existing small neighbouring retail and catering businesses; many black & minority ethnic and/or minority faith group owned, run by or targeted at black & minority ethnic and/or minority faith groups.	Applicant led relocation strategy to assist business relocation. Applicant commitment to accommodate and encourage local businesses and small owner operated businesses (existing and new) in retail and business to be monitored by	Applicants; monitoring by Physical Regeneration team.	current	For applicant unknown & 90 not our concern. For Physical Regeneration team; minor monitoring and advisory.
Housing that may fail to meet local housing need; particularly	Housing must be designed to meet housing need in accommodation mix (size	Applicants or their chosen housing providers / developers. Haringey	Unknown; not for 2/3 years.	For applicant unknown & not our concern. For Planning Development

		Page 167	
Resource implications	Management Officers; standard role (to some extent funded by application fees).	 Currently accommodated. Considerable but mostly paid for by club / event organisers. 	Unknown
Timescale		1. Current. 2. On completion (& ongoing).	Ongoing
Lead person	planning officers will then need to process applications for reserved matters approval.	 Planning officers. Metropolitan Police and/or club stewards. 	Public transport providers and supported through the S106 agreement
Action required	and affordability) and proportion of disabled suitable homes; to come at reserved matters application as housing is currently only outline. The outline housing mix does comply with the Housing SPD 2008.	Careful design of public space. Dublic order controls and local area management plan which will be included as a \$106 obligation.	Careful management of public transport and commitment to seeking to implement future improvements wherever possible. This will include public realm improvements, upgrades to rail and underground stations, transport plans, and bus improvements.
Issue	elderly suitable housing and larger housing units suitable for families (which would disproportionately affect women).	Increased presence of large crowds in the area; an intimidating factor for many elderly people, children, and possibly gay, different ethnic and different religious groups subject to hostility.	Greater overcrowding of local public transport before and after matches and events (due to greater stadium capacity) and generally (due to increased retail and tourism attraction) disadvantaging local people particularly

		Page 168
Resource implications		Minor additional burden on significant existing local service
Timescale		Ongoing
Lead person		Haringey Council
Action required		Provision of visitors permits and assisted transport for those that live in the vicinity. Blue Badge owners are able to park within CPZ without any additional permits which should assist those that are permanent and substantial physical disabilities.
Issue	reliant on public transport, affecting many equalities strands.	Greater difficulties parking for visitors due to increased match day parking controls affecting disadvantaged groups reliant on other people's cars for much of their transport such as the elderly and those with physical disabilities.

Step 9 - Publication and sign off

Assessed by (Author of the proposal):

There is a legal duty to publish the results of impact assessments. The reason is not simply to comply with the law but also to make the whole process and its outcome transparent and have a wider community ownership. You should summarise the results of the assessment and intended actions and publish them. You should consider in what formats you will publish in order to ensure that you reach all sections of the community.

When and where do you intend to publish the results of your assessment, and in what formats?

A website is being prepared to hold all the documents forming part of this application. The completed Equalities Impact Assessment will be included amongst the documents available to download there. It will also be cited as a reminder to people that it is available to consult when we send out the version of the Guidance for the second, formal, statutory consultation.

- too o o o o o o o o o o o o o o o o o
Name:Sue Cooke
Designation:Project Manager Spurs Planning Applicatio
Signature:
Date:Wednesday, 22 September 2010
Quality checked by (Equality Team):
Name: Christine A Joseph
Designation: Equalities and diversity officer
SignatureChristine A Joseph
Date:.17 th September 2010
Sign off by Directorate Management Team:
Name:
Designation:
Signature:
Date:

Appendix 4

Relevant Planning Policy

National Policy

Principle of development/ mix of uses Housing	London Plan PPS6, PPS4 London Plan; PPS3; Housing SPD; Providing for Children and Young People's Play and Informal Recreation SPG
Heritage /Conservation	PPS5
Urban design	London Plan; PPS1
Transport	London Plan; the Mayor's Transport Strategy; PPG13
Access/equal opportunities	London Plan; PPS 1; Accessible London: achieving an inclusive environment SPC; Planning and Access for Disabled People: a good practice guide (ODPM); Planning for Equality and Diversity in Meeting the spatial needs of London's diverse communities SPC; Diversity and Equality in Planning: A good practice guide (ODPM)
Sustainable development	London Plan; PPS1, PPS3; PPG13; PPS22; the Mayor's Energy Strategy; Sustainable Design and Construction SPG

Relevant UDP Policies:

Policy	
Policy G2:	Development and Urban Design development should be of high quality design and contribute to the character of the local environment
Policy G3	Housing Supply – providing sources of new housing to meet a borough target of 680 additional homes per annum
Policy UD2	Sustainable Design and Construction ensuring design that maximises the potential of the site without causing any unnecessary local nor global consequences
Policy UD3:	General Principles – encouraging design that responds positively to its Context and that is accessible.

Policy UD4:	Quality Design – Development should
	positively address detailed and
	Interrelated elements of design.
Policy UD6:	Mixed Use Developments – where
Tolley Obo.	appropriate, developments should
	include a mix of uses to ensure
	Sustainable development.
Policy UD9:	Locations for tall buildings – promotion
	of tall buildings is in line with the
	Requirements of the London Plan.
Policy HSG1:	New Housing Developments – ensuring an
. 65, 16 1.	adequate standard, quality and range of housing
	· · · · · · · · · · · · · · · · · · ·
Dalia HOOO	across the borough
Policy HSG2:	Change of Use to Residential
	encouraging changes of use to housing,
	but ensuring no loss of viable
	employment, retail, or open space
Policy HSC2:	Protecting Evipting Housing
Policy HSG3:	Protecting Existing Housing
Policy HSG4	Housing developments capable of
1 01109 11004	providing 10 or more units will be
	required to include a proportion of
	affordable housing to meet an overall
	borough target of 50%
Policy HSG7:	Housing for Special Needs –
	encouraging supported housing
	schemes
Policy HSG10:	Dwelling Mix – ensuring a mix of
	dwelling types and sizes
Policy AC3:	Areas of change: Tottenham High Road
1 51109 7 100.	Regeneration Corridor - Developments
	should be sustainable and positively
	contribute to regeneration of the High Road. No
	more than 50% affordable, the majority of which
	should be for intermediate housing
Policy M2:	Public Transport Network
Policy M3:	New Development –location and
i olicy ivio.	Accessibility
Dolloy M5:	,
Policy M5:	Cycle routes –protection and improvement
Policy M9:	Car Free residential developments
Policy M10:	Parking for Development – development should
	meet the standards set out in Appendix 1 of the
	UDP.
Policy: CSV1:	Development in Conservation Areas

Policy CSV2	Listed Buildings
Policy CSV3	Locally Listed Buildings and Designated
	Sites of Industrial Heritage Interest
Policy CSV6	Demolition of Listed Buildings
Policy CSV7	Demolition in Conservation Areas
Policy ENP1 to 5	Protecting and promoting employment uses

Appendix 5

Environmental Impact Assessment

- 1.1. The Town and Country Planning (Environmental Impact Assessment) (England and Wales) Regulations 1999 require (in accordance with EU Directives) that certain development be assessed by the local authority to whether it is likely to have significant environmental effects. If it is determined that there are likely to be significant environmental effects, the development must undergo environmental impact assessment ("EIA").
- 1.2. The EIA procedure requires the applicant to submit a detailed Environmental Statement (ES) with its planning application which describes all likely significant effects and sets out proposed mitigation measures. The ES must be consulted upon and its contents, together with any responses to consultation, must be taken into account by the Council before deciding to issue permission. Members must be satisfied that any permission which is issued relates only to the proposals whose environmental effects have been described, assessed and mitigated in the ES.
- 1.3. As a type of development which falls within a category to be considered for likely significant impacts (Schedule 2 Category 10(b) Urban Development Projects) the Spurs' proposals were considered and decided to be likely to have significant environmental effects.
- 1.4. An ES was submitted to support the planning application. The ES describes the effects of the proposed development on the existing and future environment. The ES is a well presented document with a wealth of supporting studies. The following provides a summary of the topics covered and any significant environmental effects identified. In addition to identifying significant effects the ES presents mitigation measures which are required in order to reduce the effects of the proposed development on environmental receptors. The implementation of this mitigation should be conditioned in order to ensure that the environment is protected through the demolition, construction and operation phases.

1.5. Air Quality

1.5.1. The air quality assessment identifies the main impact on air quality to be the construction phase of the development process which will be monitored by the Council through the 106 agreement. Subject to appropriate conditions and adequate mitigation measures as set out in the section of this report on the 106 agreement, the effects of the proposed development on air quality are considered acceptable.

1.6. Archaeology

1.6.1. The potential of the site to contain archaeological remains dating from the medieval period are considered to be high. The applicant proposes that an archaeological evaluation be undertaken on the site prior to construction to identify and record any archaeological deposits on site. Both the commitment to carry out investigations and the requirement to agree the methodology and approach with English Heritage are to be conditioned.

1.7. Cultural Heritage

1.7.1. The revised submission looks to protect a number of the higher quality buildings along the High Road frontage; however, a Grade II listed building and a number of locally listed buildings will be lost. These effects are well described within the submitted ES chapter but are also assessed within Section 15 (Conservation and Heritage) of the committee report.

1.8. Ecology

1.8.1. The current site is highly urbanised. The applicant has carried out an appropriate level of habitat and protected species survey for the site. The surveys report that there is little ecological value across the site with no habitat or species present at sufficient levels to be of more than localised interest. It is suggested that breeding bird survey proposed for Spring 2011 be conditioned.

1.9. Surface Water, Drainage and Flood Risk

1.9.1. The majority of the site lies within Flood Zone 1 (areas with a low probability of flooding) with the western edge in Flood Zone 2 (areas with a medium probability of flooding) as defined by the Environment Agency. The solution and mitigation measures proposed in the ES have been discussed and agreed with the Environment Agency (EA) prior to the submission of the application. As such it is considered that sufficient evidence has been presented in the ES to support the conclusion that there will be no significant effects against water quality as a result of the proposed development. It is suggested that construction phase mitigation presented in this chapter, including the production of a Construction Environmental Management Plan (CEMP), be conditioned as part of any consent. In addition it is suggested that it is stated that all site discharges should be treated to appropriate quality standards and that discharge consents should be sought for all discharges for attenuated run-off.

1.10. Ground Conditions and Hydrology

- 1.10.1. The review of the ES agreed with the assessment presented in the Ground Conditions and Hydrology chapter. It is suggested that in addition to ensuring the implementation of the planning application the following are conditioned:
 - i. decommission all boreholes that penetrate the London Clay in accordance with Environment Agency methodology;
 - ensure that piles do not breach the London Clay and do not result in a pollutant linkage through the London Clay;
 - iii. identification and isolation of all existing surface water drainage that may provide a pathway between the site and the River Moselle;
 - iv. a pre-construction specialist unexploded munitions risk assessment; and
 - v. further detailed information should be provided for the Victorian Sewers which run under the site.

1.11.Landscape and Visual

1.11.1. The Landscape and Visual chapter of the ES is considered to provide a fair assessment of the effects and officers have reached the conclusion that the scheme will prove to be a significant enhancement to the area, particularly the stadium element of the scheme. The alterations to the scheme since the previous submission suggest that the landscape effects have been largely

addressed. Conditions are recommended to ensure that identified landscape and visual effects are addressed through the construction process.

1.12. Noise and Vibration

1.12.1. The noise assessment of effects was found to be robust and appropriate. The review identified a number of issues arising from the noise emanating from the service yard of the proposed food store. The Mitigation measures proposed include regulating the hours and number of deliveries to the store, limiting the use of diesel power in refrigerated vehicles at night, soundproofing of the delivery bay and restricting the use of audible reversing alarms at night. Interim measures to control noise breakout from the stadium during the season when the stadium is only partially complete are also recommended to reduce the noise effects on residential properties along Park Lane

1.13. Society and Economics

1.13.1. The socio economic chapter identifies the positive impact of the development in terms of the regenerative benefits it would bring to the local area. These benefits include the increased employment opportunities and the positive benefits to local businesses of greater visitor expenditure. The impact of greater visitor numbers in terms of public safety, crime prevention, waste management will require mitigation which is included in the Section 106 section of this report.

1.14. Transport

1.14.1. This chapter identifies as a result of the impact of the non match day elements of the development. Mitigation work will be required to the White Hart lane, Park lane and Lansdowne Road junctions with the High Road. On event days the staging of major events will generate extensive traffic congestion which will require mitigation measures such as the extension of the match day CPZ and other measures et out in the transport section of the report. The transport chapter of the EIA is considered generally appropriate.

1.15. Daylight, Sunlight, Overshadowing, Light Pollution and Solar Glare

- 1.15.1. This chapter identified some negative effects on surrounding properties as a result of a reduction of daylight and sunlight levels. There will be residual impact on those neighbouring properties identified in the ES. There is however a moderate to major effect on sunlight to 31-41 Worcester Avenue and a moderate effect on daylight to Concord House on Park Lane and Kathleen Ferrier Court to the west on the High Road. A number of the rooms in the new development do not meet BRE standards but this can be redesigned at the detailed stage.
- 1.15.2. A number of mitigation measures have been proposed with respect to the reduction of light pollution. These recommendations are to be included as conditions to ensue that:
 - vi. The partly constructed stadium applies temporary flood lighting that is designed to reduce light pollution to surrounding residential properties;

- vii. The food store and retail building is design to avoid artificial light spill to surrounding residential properties;
- viii. All external lighting is to be designed to ILE Guidance Notes; and
- ix. With regard to glare, facades should be designed to mitigate incidences of glare for periods of longer than 5 minutes within 15 degrees of a viewer's line of site.

1.16.Wind (Microclimate)

1.16.1. The proposal will not have significant effects on existing site users. It is recommended mitigation for the entrance to the food store car park be conditioned along with further detail on mitigation for the entrance to the hotel and residential units. Finally the mitigation proposed in the ES should be conditioned to ensure that tolerance thresholds are not exceeded.

1.17. Electronic Interference

1.17.1. There is likely to be effects on reception from electronic devices in the vicinity of the development. These are easily mitigated and it is suggested that a condition is attached to ensure that the mitigation proposed is carried out.

Appendix 6

Sustainability

1. Introduction:

- 1.1. The Planning application is submitted with an accompanying Sustainability Statement which sets out to demonstrate how the proposed design, construction and operation will meet the appropriate planning policies of Haringey Council and the Greater London Authority. The Sustainability Statement addresses mainly those issues related to environmental impact and the depletion of natural resources. Social and economic aspects of sustainable development are addressed in many parts of the application. The Sustainability Statement contains the following:
 - i. The proposals have been developed in line with Haringey's Draft SPG9 (Sustainability Guidelines and Checklist).
 - ii. They will achieve most of the Mayor's Essential and Preferred Standards as set-out in the GLA's SPG on Sustainable Design and Construction.
 - iii. All residential units will achieve a minimum 'Code for Sustainable Homes' 4-star rating.

1.2. Key sustainability elements of the THFC proposals

- Development is on an existing brown field site and in close proximity to existing transport nodes; the location of the THFC development on this site means that the proposed development is intrinsically environmentally sustainable on this basis alone.
- ii. The proposed buildings have been designed to use as little energy and potable water as is viable. This has been achieved after the investigation of all realistic means of reducing the use of resources and the selection of those means that are economical and practical;
- iii. Carbon emissions will be reduced by 40% through low energy design, energy efficiency measures, a site-wide combined cooling heat and power (CCHP) system and the use of renewable energy generated on-site;
- iv. Residential buildings will achieve a 4-star rating under the 'Code for Sustainable Homes';
- v. THFC have undertaken that the waste sent to landfill will be reduced as far as is practical, during demolition, construction and the operation of the buildings;

1.3. Community issues:

- 1.3.1. The development will considerably enhance the quality of the facilities of Tottenham Hotspur Football Club, which plays such a significant role in the local community. Haringey UDP supports in principle the decision of the Club to remain in Tottenham and to redevelop the club facilities in their current location at the heart of Tottenham, rather than to relocate further out of London.
- 1.3.2. The development will provide additional residential accommodation and a supermarket to serve local needs.

- 1.3.3. The development will enhance public realm provision in the area and provide including improved integration and permeability between the surrounding streets and the interior of the site.
- 1.3.4. THFC have indicated that they are they are committed to providing opportunities for training and employing local residents during construction.

1.4. Transport

- 1.4.1. Despite the stadium capacity increasing to 56,250, improved access by public transport will result in a net reduction in travel distances of some 2.5 million vehicle miles per season in the first year of occupation, compared to levels in the 2008-9 season. Only 319 (approx) parking spaces will be provided for the new stadium.
- 1.4.2. These proposals should be compared to the alternative scenario of locating the stadium outside the centre of Tottenham, for example closer to the M25, where the lack of public transport would result in the need for perhaps 8-10,000 parking spaces as is normal for similar European clubs, for example Munich (11,000).

1.5. Energy and carbon emissions:

- 1.5.1. 'LEAN' THFC have committed to providing improvements to building fabric and systems which will reduce energy consumption and ensure the buildings will achieve a target 20% reduction in total energy use beyond Building Regulations 2006 Part L requirements. This will include measures to allow the residential properties to achieve a reduction in CO2 emissions of approximately 44% compared with a Part L compliant building in order to achieve 'Code for Sustainable Homes' level 4.
- 1.5.2. 'CLEAN' A district heating and cooling system will supply energy to all buildings within the masterplan area, as well as to the adjacent school. A central energy centre will be located in the stadium and will include a (1MWe) CCHP system providing most of energy demanded throughout the site. As part of the commitment to supporting wider regeneration, surrounding buildings will also be considered for connection to the district heating system as the development progresses.
- 1.5.3. 'GREEN' On-site renewable energy will be provided by a 1MW biomass boiler working alongside the CCHP engines and feeding the district energy system.
- 1.5.4. The predicted CO₂ savings based on the existing designs and chosen strategy show that a 40% CO₂ emission reduction will be achieved beyond present Building Regulations including 13% saving from on-site renewable energy.

1.6. Water use and storm water drainage:

1.6.1. Rainwater will be harvested from the stadium roof for non-potable purposes, including toilet flushing.

- 1.6.2. Surface water run-off across the site has been reduced by almost 50% to 150l/s/ha through the implementation of Sustainable Urban Drainage strategies.
- 1.6.3. Potable water use across the site has been reduced by 44% against the baseline demand.
- 1.6.4. Water use in the stadium and each residential unit will be independently metered.
- 1.6.5. Residential properties will achieve a use of 105 litres / person / day.
- 1.6.6. The key features of the Water Strategy have been agreed in principle with the Environment Agency and Thames Water Utilities Limited.

1.7. Construction materials:

- 1.7.1. Pre-demolition audits will be undertaken on all buildings and the recycling process will be audited using the ICE Demolition Protocol.
- 1.7.2. New construction will use at least 10% recycled content (by value) verified using the WRAP Toolkit.
- 1.7.3. All construction sites will follow a Code of Construction Practice, implement Site Waste Management Plans and be registered under the considerate Constructors Scheme.
- 1.7.4. All timber / timber products will be supplied from sustainable sources (FSC).
- 1.7.5. Ozone Depletion Potential of all refrigerants & insulants will be zero (BREEAM 2008).
- 1.7.6. Global warming potential of refrigerants & insulants <5 (BREEAM 2008).

1.8. Biodiversity:

1.8.1. New habitats will be provided through the use of planted areas and the use of green roofs.

1.9. Operational Waste

- 1.9.1. All waste from the stadium will be segregated to facilitate recycling and composting
- 1.9.2. Waste from the supermarket will be separated for appropriate treatment (composting, recycling, etc.)
- 1.9.3. Residential properties will achieve maximum CSH waste credits (Was1)

1.10 Conclusion

1.9.4. The proposals are acceptable in relation to local and strategic policies on Sustainability

Appendix 7

Planning Conditions

Conditions in Reference to the Planning Application HGY/2010/1000

Reasons for Granting Planning Permission:

The proposed development is in general accordance with the policy requirements of the London Borough of Haringey Unitary Development Plan (UDP) 2006, namely G2 - development and urban design quality, G3 meeting the Boroughs housing supply, UD2-susatinable design and construction, UD3-contextural design, UD4, UD6, UD9- design quality and tall buildings, HSG1-standard of new housing developments, HSG4- affordable housing HSG7-housing for special needs, HSG10-dwelling mix, AC3-areas of change, M2-impact on the transport network, M3 –location of new development, M5-cycle routes, M9-car free residential development, M10-car parking standards, CSV1, development in conservation areas, CSV2-listed buildings, CSV3-locally listed buildings, CSV6-demolition of listed buildings, CSV7-demoition in conservation areas, ENP1-5-protecting and promoting employment uses, ENV1-flood protection, ENV2,4,5,-protecting the water environment, ENV6-noise pollution, EN7-air water and light pollution, ENV9, ENV10-mitigating climate change, ENV11-contaminated land, ENV13-sustainable water management, CLT4-hotels

Reserved Matters:

1. The housing and hotel elements of the scheme are granted in OUTLINE, in accordance with the provisions of Regulations 3 & 4 of the Town & Country Planning (General Development Procedure) 1995 and before any development is commenced, the approval of the Local Planning Authority shall be obtained to the following reserved matters, namely: a) design, b) external appearance and c) scale.

Reason: This condition is imposed by virtue of Section 92 of the Town & Country Planning Act 1990 and to prevent the accumulation of unimplemented planning permissions.

- 2. The part of the development where full details are approved by this planning application, namely the 'Northern Development', 'the Stadium' and 'the Southern Development' (see plan A600 Rev 00), shall begin as follows:
 - a. The Northern Development shall commence within three years of the date of this planning permission;
 - b. The Stadium shall commence within five years of the date of this planning permission; and
 - c. The Southern Development (excluding those elements that are approved in outline only (namely the residential block and the hotel block) shall commence within seven years of the date of this planning permission.

Reason: This condition is imposed by virtue of Section 92 of the Town & Country Planning Act 1990 and to prevent the accumulation of unimplemented planning permissions.

3. In relation to the outline component (namely the residential block and the hotel block) application for the first reserved matters shall be made to the Local Planning

Authority before the expiration of three years from the date of this planning permission. That part of the development hereby permitted shall be begun either before the expiration of seven years from the date of this planning permission, or before the expiration of two years from the date of the approval of the last reserved matters application, whichever is the later.

4. No development authorised by this planning permission shall be commenced until an agreement under Section 106 of the Town and Country Planning Act 1990 substantially in the same terms as the Section 106 Agreement which binds the land has been entered into by all of the relevant parties and completed in relation to the relevant area of land.

Reason: This condition is imposed by virtue of Section 92 of the Town & Country Planning Act 1990 and to prevent the accumulation of unimplemented planning permissions.

Housing and Hotel

5. The residential development hereby permitted shall not exceed 200 separate dwelling units, whether flats or houses.

Reason: To ensure a comprehensive and sustainable development in order to control the overall density levels within the development in accordance with the London Borough of Haringey's Housing SPD adopted October 2008.

6. At least 10% of the dwellings shall be capable of being converted for wheelchair access and 100% of the dwellings shall be built to meet Lifetime Homes standards, unless otherwise agreed in writing by the Local Planning Authority.

Reason: In order to ensure adequate accessibility for disabled and mobility impaired throughout their lifetime in accordance with policy HSG1 of London Borough of Haringey's Unitary Development Plan 2006.

- 7. Applications for the Reserved Matters approval in respect of the hotel and housing elements shall be accompanied by an Environmental Sustainability Plan. The Environmental Sustainability Plan shall demonstrate:
 - a. how the proposed building design(s) realise(s) opportunities to include design and technology energy efficiency measures;
 - (b) the reduction in carbon emissions achieved through these building design and technology energy efficiency measures, compared with the emissions permitted under the national Building Regulations prevailing at the time the application(s)for approval of reserved matters are submitted;
 - (c) the specification for any green and/or brown roofs;
 - (d) how energy shall be supplied to the building(s), highlighting;

- how the building(s) relate(s) to the site-wide strategy for district heating incorporating tri-generation from distributed combined heat and power;
- ii. how the building(s) relate(s) to the strategy for using biofuel boilers to supplement the energy supplied through district heating systems;
- iii. the assessment of the cost-effectiveness and reliability of the supply chain for biofuels;
- iv. any other measures to incorporate renewables.
- (e) how the proposed building(s) have been designed to achieve a BREEAM and/or Eco homes rating of "very good" (or an equivalent assessment method and rating) or better;
- (f) The incorporation of bird boxes, bat roosts and other wildlife features on buildings.

Reason: To ensure a comprehensive and sustainable development and to achieve good design through the development in accordance with the Environmental Impact Assessment, in accordance with policies G1, UD1, UD2, and ENV2, of the London Borough of Haringey Unitary Development Plan (UDP) 2006.

8. Unless otherwise approved in writing by the local planning authority the floorspace approved as part of Reserved Matter approvals pursuant to this permission and provided for use as a hotel shall include no more than 150 bedrooms in total

Reason: The development is the subject of an Environmental Impact Assessment and any change to the development from the particulars assessed as above might have an impact which has not been identified and assessed. The requirements of this condition are to ensure a comprehensive and sustainable development, and to achieve integration, regeneration and good design, and accordance with the assessment and conclusions of the Environmental Impact Assessment, in accordance with policies AC2, UD6 and HSG10 of the London Borough of Haringey Unitary Development Plan (UDP) 2006.

Historic Environment

- 9. Before any works or development commence on the retained Heritage assets 746,748,750, Tottenham High Road, the following details in respect of each of the retained buildings shall be submitted to and approved in writing by the local planning authority:
 - a. samples of all external materials comprising wall facing materials and cladding, window glass, door and window frames, decorative features, rainwater goods and paving

b. elevational drawings, plans, roof plans, and sections at 1:100 scale of all the buildings, sample elevations and sections at 1:20 scale of bays, windows and doors, balconies, parapets and eaves

- c. drawings at 1:1 scale of sectional profiles of the window and door frames, cornices, string courses and other decorative mouldings
- d. detailed drawings of any roof mounted plant and equipment and screening measures
- e. details of the architectural treatment of the northern and eastern elevations of the Old White Hart Public House (No. 750)

Reason: To ensure a high quality development to preserve and enhance the character and appearance of the North Tottenham Conservation Area in accordance with policies CSV1,CSV3,.CSV5 AND CSV7,UD1, UD2, UD3 and UD4 of the London Borough of Haringey Unitary Development Plan 2006

10. The repair and renovation of the retained Heritage assets 746,748,750, Tottenham High Road shall be completed in accordance with a schedule of works contained within the Section 106 Agreement, and to the written satisfaction of the local Planning authority before any major event takes place in the new stadium.

Reason: To ensure a high quality development to preserve and enhance the character and appearance of the North Tottenham Conservation Area in accordance with policies CSV1,CSV3,.CSV5 AND CSV7,UD1, UD2, UD3 and UD4 of the London Borough of Haringey Unitary Development Plan 2006.

11. No development shall take place until the applicant has secured the implementation of a programme of archaeological work, in accordance with a written scheme of investigation has been submitted by the applicant and approved by the Local Planning
Authority.

Reason: To ensure the proper investigation and recording of archaeological sites within the Borough, in accordance with CSV8.

Informative: The development of this site is likely to damage archaeological remains. The applicant should therefore submit detailed proposals in the form of an archaeological project design. The design should be in accordance with the appropriate English Heritage guidelines.

12. No works of demolition within the conservation area should take place until detailed drawings at an appropriate scale of the new entrance porch of the stadium, barriers, landscape scheme, steps, ironwork, public art, materials, and balustrades have been submitted and approved by the Council as local planning authority.

Reason: To ensure a high quality development to preserve and enhance the character and appearance of the North Tottenham Conservation Area in accordance with policies CSV1,CSV3, CSV4 CSV5 AND CSV7,UD1, UD2, UD3 and UD4 of the London Borough of Haringey Unitary Development Plan 2006.

13. Prior to the opening of the supermarket, the applicant shall submit to the Council as local planning authority for approval detailed drawings at an appropriate scale (elevations 1:20, plans 1:50) of the rear boundary works to the northern terrace, showing materials, and access arrangements.

Reason: To preserve the setting and appearance of the listed buildings, and to ensure a high quality development to preserve and enhance the character and appearance of the North Tottenham Conservation Area in accordance with policies CSV1,CSV3, CSV4 CSV5 AND CSV7,UD1, UD2, UD3 and UD4 of the London Borough of Haringey Unitary Development Plan 2006.

14. Before any development in relation to the stadium commences, detailed drawings at 1:20 of the landscape and boundary treatment for the forecourt of No. 744 High Road (Warmington House) shall be submitted to the Council as local planning authority for approval. The landscape and boundary treatment shall be carried out in accordance with the approved details.

Reason: To preserve the setting and appearance of the listed buildings, and to ensure a high quality development to preserve and enhance the character and appearance of the North Tottenham Conservation Area in accordance with policies CSV1,CSV3, CSV4 CSV5 AND CSV7,UD1, UD2, UD3 and UD4 of the London Borough of Haringey Unitary Development Plan 2006.

Materials and Design

15. Full details of the development, including samples of all materials to be used for the external surfaces of each phase of the development as set out in the agreed phasing plan included in the section 106 agreement shall be submitted to, and approved in writing by, the Local Planning Authority before any development is commenced on that phase. Samples shall include sample panels, glazing and a roofing material sample combined with a schedule of the exact product references.

Reason: To ensure a comprehensive and sustainable development and to achieve good design throughout the development, in accordance with policies UD1, UD2, UD3 and UD4 of the London Borough of Haringey Unitary Development Plan 2006.

16. All approved materials shall be erected in the form of a samples board to be retained on site throughout the works period for the phase concerned and the relevant parts of the works shall not be carried out otherwise than in accordance with the approved details.

Reason: To ensure a comprehensive and sustainable development and to achieve good design throughout the development, in accordance with policies UD1, UD2, UD3 and UD4 of the London Borough of Haringey Unitary Development Plan 2006.

Stadium and Major Event Conditions

17. The number of single day major non — association football events per annum (including music concerts) shall be no more than 4 of which no more than 1 shall be on Sunday and no more than 1 on a Bank Holiday (where a major event is a single day event attended by 10,000 visitors or more).

Reason: In order to protect the surrounding residential properties from noise pollution in accordance with policy ENV6 of the London Borough of Haringey Unitary Development Plan 2006

18. No major event shall take place in the stadium outside the hours of 09:00 (09:00am) and 24:00 (12:00am) unless otherwise agreed in writing by the Council as Local Planning

Authority.

Reason: In order to protect the surrounding residential properties from noise pollution in accordance with policy ENV6 of the London Borough of Haringey Unitary Development Plan 2006

19. Notwithstanding what is shown on the submitted drawings, details of the set-down and pick-up facilities for disabled people using the stadium facilities shall be submitted to and approved in writing by the Local Planning Authority prior to commencement of each phase of the development. Such agreed details are to be implemented and maintained to the satisfaction of the Local Planning Authority.

Reason: In order to ensure well designed and adequate accessibility for disabled and mobility impaired in accordance with the principles of good design set out in policy UD3 of the London Borough of Haringey Unitary Development Plan 2006

20. At least 28 days prior to any amplified music event utilising the auditorium, the owner shall submit for approval by the Local Planning Authority a detailed feasibility study examining the likely propagation of music noise from the proposed event. The study shall have full reference to the guidance of 'The Noise Council's Code of Practice on Environmental Noise Control at Concerts' or subsequent alternative guidance.

Reason: In order to protect the surrounding residential properties from noise pollution in accordance with policy ENV6 of the London Borough of Haringey Unitary Development Plan 2006

21. External screens with associated sound system shall not be used inside or outside at the stadium without the prior permission of the Local Planning Authority in writing.

Reason: In order to protect the surrounding residential properties from noise pollution in accordance with policy ENV6 of the London Borough of Haringey Unitary Development Plan 2006

22. For the music concert events hereby permitted, amplified sound from concerts within the stadium must be controlled in accordance with guidance provided by The Noise Council's Code of Practice on Environmental Noise Control at Concerts.

Reason: In order to protect the surrounding residential properties from noise pollution in accordance with policy ENV6 of the London Borough of Haringey Unitary Development Plan 2006

23. No event involving amplified sound, other than a public address system, shall take place or be operated on the podium or other location outside the stadium itself without the express written permission of the Local Planning Authority.

Reason: In order to protect the surrounding residential properties from noise pollution in accordance with policy ENV6 of the London Borough of Haringey Unitary Development Plan 2006

- 24. Prior to the commencement of each phase of the development a scheme showing full details for the following for the phase concerned shall be submitted to and approved in writing by the Local Planning Authority.
 - a) CCTV;
 - b) security lighting

Reason: In order to ensure that the proposed development achieves the safer places attributes as detailed by Planning Policy Statement 1: Safer Places: The Planning System & Crime Prevention and to prevent crime and create safer, sustainable communities in accordance with policy UD4 of the London Borough of Haringey Unitary Development Plan 2006.

General Lighting:

25. Prior to the commencement of development on any phase an external lighting strategy for that phase of the development shall be submitted to and approved in writing by the Local Planning Authority. The details of the external lighting for each phase shall be in accordance with the approved strategy.

Reason: In order to ensure that the proposed development achieves the safer places attributes as detailed by Planning Policy Statement 1: Safer Places: The Planning System & Crime Prevention and to prevent crime and create safer, sustainable communities in accordance with policy UD4 of the London Borough of Haringey Unitary Development Plan (UDP) 2006.

Signage

26. The applicant shall submit within 2 years of commencing phase 1 of the development a fully detailed design strategy for any signage to be displayed on any part of the remainder of the site

Reason: to achieve good design throughout the development, in accordance with policies UD1, UD2, UD3 and UD4 of the London Borough of Haringey Unitary Development Plan 2006

27. Precise details of all signage for each phase of the development as shown on the agreed phasing plan shall be submitted and approved in writing by the Local Planning Authority before any signage for that phase is displayed. The signage details shall be in accordance with approved signage strategy.

Reason: to achieve good design throughout the development, in accordance with policies UD1, UD2, UD3 and UD4 of the London Borough of Haringey Unitary Development Plan 2006.

28. Prior to the commencement of development full details of a scheme for the provision of hoardings around the site during the construction period including details of design, height, materials and lighting shall be submitted to and approved in writing by the Local Planning Authority prior to the commencement of the works and unless otherwise agreed in writing by the Local Planning Authority. The development shall be carried out only in accordance with the scheme as approved.

Reason: In order to protect the amenity of the locality and to ensure a comprehensive and sustainable development and to achieve good design throughout the development, in accordance with policy UD3 and UD4 of the London Borough of Haringey Unitary Development Plan 2006.

Landscaping

29. The applicant shall submit within 2 years of commencing phase 1 of the development, a programme for commencing and completing the planting and laying out of the approved landscaping scheme and the detailed scheme(s) shall be carried out only in accordance with the approved programme.

Reason: To ensure a comprehensive and sustainable development, to ensure good design and to ensure that the landscaping is carried out within a reasonable period in accordance with the Environmental Impact Assessment, and in accordance with policies UD3 and UD4 of the London Borough of Haringey Unitary Development Plan (UDP) 2006

30. Within 2 years of commencing each phase of the development, the applicant shall submit a landscape maintenance scheme for each phase of the development which shall be approved in writing by the local planning authority. Any trees or areas of planting which, following completion of the relevant phase of landscaping, die, are removed or become seriously damaged or diseased, shall be replaced as soon as is reasonably possible and, in any case, by not later than the end of the following planting season, with others of similar size and species, unless the local planning authority gives written consent to any variation.

Reason: To ensure a comprehensive and sustainable development, to ensure good design, to ensure that the landscaping is secured in accordance with the Environmental Impact Assessment, in accordance with policies UD3 and UD4 of the London Borough of Haringey Unitary Development Plan (UDP) 2006.

Refuse

31. Prior to the commencement of each phase of the development details of the arrangements for storage and collection of refuse for the each phase of the development hereby approved, including location, design, screening, operation and the provision of facilities for the storage of recyclable materials shall be submitted to and approved in writing by the Local Planning Authority and the development shall be carried out only in accordance with the details so approved and shall be permanently retained thereafter.

Reason: To ensure good design, to safeguard the amenity of the area and ensure that the development is sustainable and has adequate facilities, in accordance with the Environmental Impact Assessment, in accordance with policies UD3, UD4 and ENV13 of the London Borough of Haringey Unitary Development Plan (UDP) 2006.

Highways and Parking

32. Unless otherwise agreed in writing by the Local Planning Authority, the car parking provision within the development shall not exceed the following car parking spaces:

401 for the supermarket, 40 for the hotel, 319 for the stadium and 121 for the residential.

Reason: In order to ensure the appropriate levels of car parking in the scheme are not exceeded in accordance with policies M3, and M5 of the London Borough of Haringey Unitary Development Plan (UDP) 2006.

33. Prior to the commencement of each phase of the development the applicant must submit for approval a detailed cycle parking layout for each phase of the development. All works shall be carried out in accordance with the approved drawings for each phase of the development.

Reason: In order to ensure that well designed safe and appropriate levels of cycle parking in the scheme are provided in accordance with policies M3, M5 and UD4 of the London Borough of Haringey Unitary Development Plan (UDP) 2006.

34. A minimum of 23 disabled car parking spaces shall be provided in the supermarket car park.

Reason: In order to ensure well designed and adequate parking for disabled and mobility impaired in accordance with policies UD3, M3 and M5 of the London Borough of Haringey Unitary Development Plan (UDP) 2006.

35. No staff, with the exception Blue Badge holders, are permitted to use the supermarket car park between the hours of 8:00am and 19:00pm Monday to Saturday.

Reason: In order to ensure the appropriate levels of car parking in the scheme are not exceeded in accordance with policies M3, and M5 of the London Borough of Haringey Unitary Development Plan (UDP) 2006.

14. EIA Conditions

36. Unless otherwise agreed in writing by the Local Planning Authority, within each part of the site, as specified in the agreed S106 phasing plan, no preparatory or development ground works in that part of the site shall commence until a full site investigation, history, details of previous and present usage, risk assessment and details of any remediation required have been submitted to and approved in writing by the Local Planning Authority.

Reason: To ensure a comprehensive and sustainable development in accordance with the Environmental Impact Assessment, and in accordance with policies ENV7 and ENV11 of the London Borough of Haringey Unitary Development Plan (UDP) 2006.

37. Unless otherwise agreed in writing by the Local Planning Authority, within each part of the site, as specified in the agreed S106 phasing plan, no development shall commence in that part of the site until a Ground Contamination, Soil Remediation and Disposal Strategy supported by site history has been submitted to and approved in writing by the Local Planning Authority.

Reason: To ensure a comprehensive and sustainable development in accordance with the Environmental Impact Assessment, and in accordance

with policies ENV7 and ENV11 of the London Borough of Haringey Unitary Development Plan (UDP) 2006.

38. Unless otherwise agreed in writing by the Local Planning Authority, within each part of the site, as specified in the agreed S106 phasing plan, no development shall commence until details of site drainage works including an Impact Study of existing Sewerage infrastructure, suitable connection point of foul water drainage system and details of surface water discharge for that part of the site have been submitted to and approved by, the Local Planning Authority in consultation with the Sewerage undertaker.

Reason: To ensure a comprehensive and sustainable development and to enhance and protect the water environment in accordance with the Environmental Impact Assessment, and policies ENV2, ENV4, ENV5 and ENV7 of the London Borough of Haringey Unitary Development Plan 2006.

39. Unless otherwise agreed in writing by the Local Planning Authority, within each part of the site as specified in the agreed S106 phasing plan, no development shall be commenced on any phase until a Water Supply Impact Study for that phase, including full details of anticipated water flow rates, and detailed site plans have been submitted to, and approved in writing by the Local Planning Authority (in consultation with Thames Water).

Reason: To ensure that the water supply infrastructure has sufficient capacity to cope with the additional demand in accordance with policy ENV3 of the London Borough of Haringey Unitary Development Plan 2006.

40. No demolition, construction or building works shall be carried out except between the hours of 0800 and 1800 hours Monday to Friday or before 0800 and 1200 hours on Saturday and not at all on Sundays or bank holidays unless written approval from the Local Planning Authority has been obtained prior to works taking place.

Reason: In order to ensure that the proposal does not prejudice the enjoyment of neighbouring occupiers of their properties in accordance with the Environmental Impact Assessment and policy ENV6 of the London Borough of Haringey Unitary Development Plan 2006.

41. Lorries delivering plant or materials during the construction phase of the development will only use designated routes agreed in writing in advance with the Local Planning Authority.

Reason: To minimise the impact of lorry traffic in local residential roads in accordance with the Environmental Impact Assessment and policy ENV6 of the London Borough of Haringey Unitary Development Plan 2006.

42. Vehicles may arrive, depart, be loaded or unloaded during the construction phase of the development within the general area of the application site only between 0700 hours and 1800 hours Monday to Friday and 0800 hours and 1200 hours on Saturday and not at all on Sunday or Bank Holidays except with the prior written approval of the Local Planning Authority.

Reason: In order to ensure that the proposed development does not prejudice the free flow of traffic or the conditions of general safety along the neighbouring highway or effect the amenity of local residents in accordance with the Environmental Impact Assessment and policy ENV6 of the London

Borough of Haringey Unitary Development Plan 2006.

43. Within each part of the site, as specified in the agreed S106 phasing plan, details of a scheme for monitoring and mitigating noise and dust emissions for all plant and processes shall be submitted to and approved in writing by the Local Planning Authority prior to the commencement of the works.

Reason: In order to protect the amenities of the locality in accordance with the Environmental Impact Assessment and policies ENV6 and ENV7 of the London Borough of Haringey Unitary Development Plan 2006.

44. Within each part of the site as specified within the agreed S106 phasing plan, no development shall be commenced unless a Construction and Environmental Management Plan has been submitted to and approved in writing by the Local Planning Authority prior to the commencement of the works within that part of the site. The Plan shall include details of the arrangements for the temporary use and/or management (as appropriate) of those parts of the sites awaiting redevelopment. The development shall be carried out in accordance with the approved plan unless otherwise agreed in writing by the Local Planning Authority.

Reason: In order to protect the amenities of the locality in accordance with the Environmental Impact Assessment and policies ENV6 and ENV7 of the London Borough of Haringey Unitary Development Plan 2006.

45. Within each part of the site as specified within the agreed S106 phasing plan, details of the scheme for the surface water drainage works including the provision of a Sustainable Urban Drainage System shall be submitted to and approved by the Local Planning Authority prior to the commencement of works within that part of the site.

Reason: In order to ensure the satisfactory surface water drainage of the site in accordance with the Environmental Impact Assessment and policies UD4, ENV1 and ENV2 of the London Borough of Haringey Unitary Development Plan 2006.

46. The surface water drainage details shall include that petrol/oil interceptors shall be fitted in all car parking/washing/repair facilities.

Reason: In order to prevent the pollution of the surface water drainage system in accordance with the Environmental Impact Assessment and policies UD4, ENV1, ENV2 and ENV7 of the London Borough of Haringey Unitary

Development

Plan

2006.

47. Unless otherwise agreed in writing by the Local Planning Authority, full details of a site wide ecology management strategy and associated pollution prevention strategy shall be submitted to and approved by the Local Planning Authority prior to the commencement of the development.

Reason: In order to ensure that the proposed development maximise the ecological potential of the site and prevents pollution of the environment prior to the commencement of development in accordance with the Environmental Impact Assessment and policies ENV7 and OS11 of the London Borough of Haringey Unitary Development Plan 2006.

48. Prior to the commencement of development of the site full details of a Japanese Knotweed eradication programme shall be submitted to and approved in writing by

the Local Planning Authority.

Reason: In order to ensure the eradication of Japanese Knotweed from the site.

49. Unless otherwise agreed in writing by the Local Planning Authority prior to the commencement of development, full details of an Environmental Design and Management Strategy shall be submitted to and approved in writing by the Local Planning Authority and unless otherwise agreed in writing by the Local Planning Authority the development shall be carried out only in accordance with the Strategy as

Reason: In order to ensure the efficient use of resources and reduce the impact of the proposed development on the environment in accordance with policy G1 of the London Borough of Haringey Unitary Development Plan 2006.

50. At 1 metre outside the windows of any neighbouring habitable rooms the level of noise from plant and machinery shall be at all times at least 5 decibels below the existing background noise levels, expressed in dB (A) at such locations. Where the noise from plant and machinery is tonal in character the differences in these levels shall be at least 10dB (A).

Reason: In order to protect the amenities of the locality in accordance with the Environmental Impact Assessment and policy ENV6 of the London Borough of Haringey Unitary Development Plan 2006.

51. Technical specification details of the mechanical plant to be installed within the plant areas shown on the submitted floor plans approved, together with an accompanying acoustic report shall be submitted to and approved by the local planning authority prior to installation of this plant. The plant shall not be operated other than in complete accordance with such measures as may be approved.

Reason: In order to protect the amenities of the locality in accordance with the Environmental Impact Assessment and policy ENV6 of the London Borough of Haringey Unitary Development Plan 2006.

15. Amenity Conditions

52. Unless otherwise agreed in writing by the Local Planning Authority no commercial roof top facilities shall be in use between the hours of 2300 – 0700 hours any day of the

Reason: In order to protect the amenities of the locality in accordance with the Environmental Impact Assessment and policies ENV6 and ENV7 of the London Borough of Haringey Unitary Development Plan 2006.

53. Any restaurant (A3), public house and wine bar (A4) or takeaway (A5) uses hereby permitted shall not be operated before 0800 or after 2400 hours on any day of the week.

Reason: In order to ensure that the proposed development does not prejudice the amenities of the future occupiers of the development in accordance with policy TCR5 of the London Borough of Haringey Unitary

Development Plan 2006.

- 54. Prior to construction of the Stadium further investigations shall be undertaken and approved in writing by the Local Planning Authority of the impact of the construction works on the television reception in the local area:
 - (a) In particular the 'shadow flicker' on existing and future residential occupants within nearby buildings; and
 - (b) the impact of operating cranes on local television and radio reception, microwave and other telecommunications links and radar signals.

Reason: To ensure the development can be undertaken without impact on television and/or radio reception to protect residential amenity and in accordance with the assessment and conclusions of the Environmental Impact Assessment, in accordance with policy UD11 of the London Borough of Haringey Unitary Development Plan 2006

55. Full details of the location and appearance of the CHP flues, including height, design, location and sitting shall be submitted and approved in writing by the Council before work on the CHP commences.

Reason: To ensure a comprehensive and sustainable development and to achieve good design through the development in accordance with the Environmental Impact Assessment, in accordance with policies UD3, UD4 and ENV7 of the London Borough of Haringey Unitary Development Plan (UDP) 2006.

16. Drainage and Flood Management

56. With regard to surface water drainage it is the responsibility of a developer to make proper provision for drainage to ground, water courses or a suitable sewer. In respect of surface water it is recommended that the applicant should ensure that storm flows are attenuated or regulated into the receiving public network through on or off site storage. When it is proposed to connect to a combined public sewer, the site drainage should be separate and combined at the final manhole nearest the boundary. Connections are not permitted for the removal of Ground Water. Where the developer proposes to discharge to a public sewer, prior approval from Thames Water Developer Services will be required.

Reason – to ensure that the surface water discharge from the site shall not be detrimental to the existing sewerage systems

- 57. The development permitted by this planning permission shall only be carried out n accordance with the approved Flood Risk Assessment (FRA). Ref: BDRP0001, Version 6, Final, May 2010 and the following mitigation measures detailed within the FRA:
 - i. Reducing the surface water run-off from the site by at least 50% for all storm events up to and including the 1 in 100 year critical storm, taking into account the effects of climate change. The peak discharge must not exceed 150/l/s/ha.
 - ii. Provision of storage on site to attenuate all flood events up to and including the 1 in 100 year event, taking into account the effects of climate change.

iii. Identification and provision of safe route(s) into and out of the site to an appropriate safe haven.

Reason:

- 1. To prevent flooding by ensuring the satisfactory storage and disposal of the surface water from the site.
- 2. To ensure safe access and egress from and to the site.
- 3. To reduce the impact of flooding on the proposed development and future occupants and site users.
- 4. Development shall not begin until a detailed surface water drainage scheme for the site, based on sustainable drainage principles and an assessment of the hydrological and hydro geological context of the development, has been submitted to and approved in writing by the local planning authority. The scheme shall subsequently be implemented in accordance with the approved details before the development is completed.

The scheme shall include:

 The use of SUDS techniques including Rainwater Harvesting, Green Roofs and Permeable Paving in order to achieve the required surface water discharge rate and associated attenuation.

Reason: To prevent the increased risk of flooding, to improve and protect water quality, and ensure future maintenance of these.

- 58. Prior to the commencement of development approved by this planning permission (or such other date or stage in development as may be agreed in writing with the Local Planning Authority), the following components of a scheme to deal with the risks associated with contamination of the site shall each be submitted to and approved, in writing, by the local planning authority:
 - 1. A preliminary risk assessment which has identified:
 - All previous uses
 - Potential contaminants associated with those uses
 - A conceptual model of the site indicating sources, pathways and receptors
 - Potentially unacceptable risks arising from contamination at the site.
 - 2. A site investigation scheme, bases on (1) to provide information for a detailed assessment of the risk to all receptors that may be affected, including those off site.
 - 3. The site investigation results and detailed risk assessment (2) and, based on these, an options appraisal and remediation strategy giving full details of the remediation measures required and how they are to be undertaken.
 - 4. A verification plan providing details of the data that will be collected in order to demonstrate that the works set out in (3) are complete and identifying any requirements for longer-term monitoring of pollutant linkages, maintenance and arrangements for contingency action.

Any changes to these components require the express consent of the local planning authority. The scheme shall be implemented as approved.

Reason: To ensure protection of controlled waters.

59. If, during development, contamination not previously identified is found to be present at the site then no further development (unless agreed in writing with the Local Planning Authority) shall be carried out until the developer has submitted, and obtained written approval from the Local Planning Authority for, an amendment to the remediation strategy detailing how this unsuspected contamination shall be dealt with.

Reason: To ensure protection of controlled waters.

60. Piling or any other foundation designs using penetrative methods shall not be permitted other than with the express written consent of the Local Planning Authority, which may be given for those parts of the site where it has been demonstrated that there is no resultant unacceptable risk to groundwater.

Reason: To ensure protection of controlled waters.

Conditions In reference to HGY/2010/1001 Conservation Area Consent

1. No works of demolition shall take place until detailed drawings at an appropriate scale of the new entrance porch, barriers, landscape scheme, steps, ironwork, showing surfaces, public art, materials, and balustrades are submitted for approval by the Council as local planning authority.

Reason: To ensure a high quality development to preserve and enhance the character and appearance of the North Tottenham Conservation Area in accordance with policies CSV1,CSV3,.CSV5 AND CSV7,UD1, UD2, UD3 and UD4 of the London Borough of Haringey Unitary Development Plan 2006

2. Prior to the opening of the supermarket, the applicant shall submit to the Council as local planning authority for approval detailed drawings at an appropriate scale (elevations 1:20, plans 1:50) of the rear boundary works to the northern terrace, showing materials, and access arrangements.

Reason: To preserve the setting and appearance of the listed buildings, and to ensure a high quality development to preserve and enhance the character and appearance of the North Tottenham Conservation Area in accordance with policies CSV1,CSV3, CSV4 CSV5 AND CSV7,UD1, UD2, UD3 and UD4 of the London Borough of Haringey Unitary Development Plan 2006

- 3. The applicant shall submit for approval a programme of building recording and analysis by a person or body approved by the Council as local planning authority for the locally listed buildings and those buildings considered to make a positive contribution to the conservation area proposed for demolition. This should be executed to fulfil the requirements of Level 2 as specified in English Heritage's guidance 'Understanding Historic Buildings' (2006).
- 4. All evidence should be deposited within the Local History Library at Bruce Castle and any original architectural features should be offered to the Brooking Collection.

Reason: In order to create a historic record of the heritage assets and make them available for educational purposes in accordance with PPS5 policy HE12.3.

 No development shall take place until the applicant has secured the implementation of a programme of archaeological work, in accordance with a written scheme of investigation has been submitted by the applicant and approved by the Local Planning Authority.

Reason: To ensure the proper investigation and recording of archaeological sites within the Borough, in accordance with CSV8 of the London Borough of Haringey Unitary Development Plan 2006.

Informative: The development of this site is likely to damage archaeological remains. The applicant should therefore submit detailed proposals in the form of an archaeological project design. The design should be in accordance with the appropriate English Heritage guidelines.

Conditions In reference to HGY2010/1000/1002 Listed Building Consent for Warmington House No. 744 High Road

 The works of demolition or alteration by way of partial demolition hereby approved shall not be commenced before contract(s) for the carrying out of the completion of the entire scheme of works for which consent is hereby granted, including the works contract, have been made and evidence of such contract(s) has been submitted to and accepted in writing by the Council as local planning authority.

Reason: To ensure a high quality development to preserve and enhance the character and appearance of the North Tottenham Conservation Area in accordance with policies CSV1,CSV3,.CSV5 AND CSV7,UD1, UD2, UD3 and UD4 of the London Borough of Haringey Unitary Development Plan 2006.

- 2. No new plumbing, pipes, soilstacks, flues, vents or ductwork shall be fixed on the external faces of the building unless shown on the drawings hereby approved.
- 3. No new grilles, security alarms, lighting, cameras or other appurtenances shall be fixed on the external faces of the building unless shown on the drawings hereby approved.
- 4. All new external and internal works and finishes and works of making good to the retained fabric, shall match the existing adjacent work with regard to the methods used and to material, colour, texture and profile, unless shown otherwise on the drawings or other documentation hereby approved or required by any condition(s) attached to this consent.
- 5. The new facing brickwork shall match the existing brickwork adjacent in respect of colour, texture, face bond and pointing, unless shown otherwise on the drawings or other documentation hereby approved or required by any condition(s) attached to this consent.
- 6. The new joinery work shall match the existing joinery work adjacent in respect of materials, dimensions and profiles, unless shown otherwise on the drawings or other documentation hereby approved or required by any condition(s) attached to this consent.

Reason: To preserve the special character and appearance of the listed building, and to preserve and enhance the character and appearance of the North Tottenham Conservation Area in accordance with policies CSV1,CSV3,.CSV5 AND CSV7,UD1, UD2, UD3 and UD4 of the London Borough of Haringey Unitary Development Plan 2006.

Informative: Drawing Numbers 202, 202c, 208, 208c, 209, 209c, 217 are not approved in this permission. Revised landscape proposals are to be submitted in accordance with the attached condition and in accordance with the submitted Northumberland Development Project High Road Frontage Study by Townshend Landscape Architects/KSS.

7. Details in respect of the following shall be submitted to and approved in writing by the Council as local planning authority in consultation with English Heritage before the relevant work is begun. The relevant work shall be carried out in accordance with such approved details

- a. Detailed plans (1:50) elevations and sections of the front boundary treatment and garden landscaping, showing materials, level changes and access arrangements.
- b. Detailed sections and plans (1:20) showing access arrangements and alterations to the existing kitchen, required as part of DDA compliance.
- c. Detailed plans and sections (1:50/1:20) of the rear stepped access showing materials, handrail details, and entrance details
- d. Door schedule and salvage strategy showing where existing doors are to be refurbished/upgraded/replaced.
- e. Details of proposed services showing position, type, method of installation of all new and relocated services and related fixtures wherever installations are to be visible, or where ducts or other methods of concealment are proposed.
- f. Sample panels of all new facing brickwork (incl. boundary treatment) showing the proposed brick types, colour, texture, bond and pointing shall be provided on site and the specification approved before the relevant parts of the work are begun. The approved sample panels shall be retained on site until the work is completed and has been approved.

Reason: To preserve the special character and appearance of the listed building, and to preserve and enhance the character and appearance of the North Tottenham Conservation Area in accordance with policies CSV1,CSV3,.CSV5 AND CSV7,UD1, UD2, UD3 and UD4 of the London Borough of Haringey Unitary Development Plan 2006.

8. No cleaning of masonry, other than a gentle surface clean using a nebulous water spray, is authorised by this consent without prior approval of details. Proposals shall be submitted to and approved by the Council as local planning authority before the work is begun and the work shall be carried out in accordance with such approved proposals.

Reason: To preserve the special character and appearance of the listed building, and to preserve and enhance the character and appearance of the North Tottenham Conservation Area in accordance with policies CSV1,CSV3,.CSV5 AND CSV7,UD1, UD2, UD3 and UD4 of the London Borough of Haringey Unitary Development Plan 2006.

Informative: Listed Building Consent may be required for cleaning operations to listed buildings.

Conditions in Reference to HGY/2010/1003 Listed Building Consent Fletcher House No. 774 High Road

1. The works of demolition hereby approved shall not be commenced before contract(s) for the carrying out of the works of redevelopment of the stadium, including the works contract, have been made and evidence of such contract(s) has been submitted to and accepted by the Council as local planning authority and planning permission has been granted for the redevelopment for which the contract(s) provide.

Reason: To ensure a high quality development to preserve and enhance the character and appearance of the North Tottenham Conservation Area in accordance with policies CSV1,CSV3,.CSV5 AND CSV7,UD1, UD2, UD3 and UD4 of the London Borough of Haringey Unitary Development Plan 2006.

- 2. No works authorised by this consent shall take place until the applicant has implemented a programme of building recording and analysis by a person or body approved by the Council as local planning authority. The programme shall be in accordance with a written scheme which has been submitted by the applicant and approved by a local planning authority advised by English Heritage.
- 3. All evidence should be deposited within the Local History Library at Bruce Castle and any original architectural features should be offered to the Brooking Collection.

Reason: In order to create a record of the demolished listed building and to preserve its internal features and make them available for educational purposes in accordance with PPS5 policy HE12.3.

Informative: English Heritage publishes guidance on good recording practice titled Understanding Historic Buildings (2006). This gives guidance on the details of, and appropriate levels of recording. Level 3 (analytical recording) would be appropriate for a building of national, but not special, architectural and/or historic importance.